## Readiness Preparation Proposal (R-PP)

for Country: Nicaragua

Date of submission or revision: Friday, June 01, 2012

# Version 6 Working Draft: For Country Submission (without guidelines)

**April 20, 2012** 

Forest Carbon Partnership Facility (FCPF)

The United Nations Collaborative Programme on Reducing Emissions from Deforestation and Forest Degradation in Developing Countries (UN-REDD)

**NOTE:** The present version has been improved based on the recommendations made for the previous version from 23.04.12, by the TAP, World Bank Mission of the Latin America and Caribbean Region (LAC) and the results of the meetings and early dialog workshops with different stakeholders. The changes made to the 23.04.12 version, appear highlighted in yellow and the most recent changes added on 01.06.12 are highlighted in light blue.

Disclaimer: The World Bank and the UN-REDD Program do not guarantee the accuracy of the data included in the Readiness Preparation Proposals (R-PPs) submitted by REDD Country Participants and accepts no responsibility whatsoever for any consequence of their use. The boundaries, colors, denominations, and other information shown on any map in the R-PPs do not imply on the part of the World Bank any judgment on the legal status of any territory or the endorsement or acceptance of such boundaries.

#### Note: This version is for use by:

- 1) FCPF REDD-plus Country Participants submitting revised or new R-PPs to the FCPF FMT for PC 12 meeting in Colombia, June 27 29, 2012 or afterwards.
- 2) UN-REDD countries submitting National Programmes, as agreed.

#### **General Information**

**Note:** For submission to UN-REDD, an additional cover page with required signatures and information should be attached, which will be provided by the UN-REDD Secretariat.

## **Contact Information**

Please provide the details for the national REDD-plus focal points (lead official, and day-to-day contact) submitting the R-PP in the table below.

Official Contacts in Niconomia			
Official Contacts in Nicaragua			
Name	Roberto Araquistain Cisneros		
Title	Vice Minister		
Organization	Ministry of the Environment and Natural Resources		
Address	Km 12.5 of North Road, in front of the Duty Free Zone		
Telephone	+505, -22631343)		
Fax	+505, -22631343)		
E-Mail	raraquistain@marena.gob.ni		
Website	www.marena.gob.ni		
	MARENA Technical Contact		
Name	Javier Gutiérrez Ramirez		
Title	Forestry Specialist, General Management on Climate Change		
Organization	Ministry of the Environment and Natural Resources		
Address	Km 12,5 of North Road, in front of the Duty Free Zone		
Telephone	+505, -22632870)		
Fax	+505, -22631343)		
E-Mail	xaviergut@gmail.com		

## R-PP Development Team: Decision and Coordination Levels fot the R-PP/ENDE-REDD+ Level 1: Board of Directors of the RPP/ENDE-REDD+

Name	Position/Institution	E-Mail	
Roberto Araquistain	Vice Minister MARENA	raraquistain@marena.gob.ni	
Amanda Lorio	Vice Minister MAGFOR	amanda.lorio@magfor.gob.ni	
William Schwartz	Director INAFOR	wschwartz@inafor.gob.ni	
Luvian Zelaya	FONADEFO	direjecutiva@fonadefo.org	
Carlos Alemán	CRAAN President	carlitosaleman@hotmail.com	
Melvin Miranda Müller	Director SERENA/RAAN	mamirandam@hotmail.com	
Vernardine López	CRAAS President	lvernardine@hotmail.com	
Reynaldo Francis W President of the RRNN commission CRAAN		reyfrancisni@yahoo.com	
Jorge Castro	INETER	jorge.castro@ineter.gob.ni	
Ronald Wittinghan	GTI Representative	mamirandam@hotmail.com	
Constantino Rommel	GTI Representative	mamirandam@hotmail.com	
Camilo Frank GTI Representative		mamirandam@hotmail.com	

Level 2: Technical and Inter-institutional platform of the RPP/ENDE-REDD+

Name	Institution	E-Mail
Melvin Miranda	RAAN	mamirandam@hotmail.com
Ethel Christian B	RAAS	etchristiam28@yahoo.com
Yorda Gómez	RAAS	yorda.gomez@gmail.com
Eduardo Pérez	INETER	eduardo.perez@ot.ineter.gob.ni
Brenda Norori	INETER	brenda.norori@ineter.gob.ni
Edilberto Duarte	MARENA	eduarte@marena.gob.ni
Marvin Centeno	GIZ/MASRENACE	marvin.centeno@gtz.de
Leonardo Chávez	FAO	<u>Leonardo.Chavez@fao.org</u>
Jader Guzmán	MAGFOR	jguzman@magfor.gob.ni

Dennis Mairena	CADPI	mairenad@yahoo.com.ni
German López	CCF-RAAN	gdcalero@yahoo.com
Bayardo Tathum	MARENA-CORAZON	bayardo.tathum@gmail.com
Georgina Orozco S.	MARENA Corazón	gorozcosequeira@gmail.com
Ali Waters	CCF/RAAN	aliwaters78@gmail.com
Patricia Martínez	GRAAN/SERENA	ptmairena13@hotmail.com
Hans Treminio	FUNDENIC	forestal70@hotmail.com
Ceferino Wilson	NITLAPLAN-UCA	cefewilson@yahoo.com
Luis Valerio	MAGFOR	luis.valerio@magfor.gob.ni
Roger Montalván	GRAAS/SERENA	roger.montalvan.duarte@yahoo.com
Verónica Pfranger	RSP Network	direccion.ejecutiva@redrspnica.com
Luis Gaitán	GRAAS/SERENA	lagh73@hotmail.com
Yani González	INAFOR	ygonzalez@inafor.gob.ni
Wing Lau	INAFOR	wlau@inafor.gob.ni
Lester Talley	INAFOR	ltalley@inafor.gob.ni
Suyen Pérez	MARENA	sperez@marena.gob.ni
Claudio González	INAFOR	cgonzalez@inafor.gob.ni
Martha Lucía Sánchez	MARENA-SINIA	msanchez@marena.gob.ni
Eduardo Soto	FONADEFO	direjecutiva@fonadefo.org
Víctor Campos	ANACC President	vmanuelcampos@humboldt.org.ni
María José Mendoza	PCN Representative	galamarys@yahoo.es
Salvador Fermín	GTI Representative	mamirandam@hotmail.com
Francisco Kittler	GTI Representative	mamirandam@hotmail.com
Morris Lorenzo Suazo	GTI Representative	mamirandam@hotmail.com
Levito Jhonatan Mclean	GTI Representative	mamirandam@hotmail.com

## Formulation and Collaboration Team of R-PP

Name	Responsibility	E-Mail	
Javier Gutiérrez	Forests and Climate Change Coordinator ENDE-RPP Coordinator MARENA	xaviergut@gmail.com	
Mauricio Rodríguez	Agro-Forestry and Rural Development Specialist, Consultant	mauriciorodriguezrojas@yahoo.es	
Jorge Cisneros	SIG and Remote Sensors Specialist Consultant	joroci@cablenet.com.ni	
Dámaso Barquero	Forestry Specialist and Methodologist Consultant	dambarquero@gmail.com	
Varinia Rojas	Socioeconomic and indigenous peoples specialist, Consultant	vari51@hotmail.com	
Alfonso Martinuz	Socio-economic Specialist Consultant	alfonsomartinuz@gmail.com	
Álvaro Rodríguez	Rural Development Specialist Consultant	arodriguez64@hotmail.com	
Gustavo Bendaña Solís	Rural development and value chain strategies specialist, Consultant	gbendana69@gmail.com	
Noé Ismael Ortiz Mairena	Forest Specialist and facilitator Consultant	noeortiz05@gmail.com	
Franz-Eugen Arnold	Forestry Specialist	farnold_9@yahoo.com	
Sheila Zamora	Forestry Specialist, researcher, PhD Hamburg University, Germany	szamora.lopez@gmail.com	

## **Institutional Coordination Team**

Name	Responsibility	E-Mail	
Suyen Pérez	General Director of Climate Change MARENA	sperez@marena.gob.ni	
Javier Gutiérrez	Forests and Climate Change Coordinator ENDE-RPP Coordinator MARENA	xaviergut@gmail.com	
Jader Guzmán	Forestry Policies Director MAGFOR.	jader.guzman@magfor.gob.ni	
Luis Valerio	Land Code, MAGFOR	luis.valerio@magfor.gob.ni	
Wing Lau	Forrestry inventory Director INAFOR	wlau@inafor.gob.ni	
Martha Lucía Sánchez	SINIA-MARENA Director	msanchez@marena.gob.ni	
Melvin Miranda	Director SERENA/RAAN	mamirandam@hotmail.com	
Brenda Norori	INETER	brenda.norori@ineter.gob.ni	
Luis Gaitán H.	RAAS Advisor	lagh73@hotmail.com	
Roger Montalván	SERENA - RAAS Director	roger.montalvan.duarte@yahoo.com	

## **Cooperative Group**

Name	Responsibility	E-Mail		
Augusto García  Programs Officer  World Bank		agarcia2@worldbank.org		
Karin von Loebenstein	MASRENACE – GIZ Program, Nicaragua	karin.loebenstein-von@giz.de		
Laszlo Pancel	REDD/CCAD-GIZ Program	laszlo.pancel@giz.de		
Leonardo Chávez	FAO Forestry Advisor, Nicaragua	Leonardo.Chavez@fao.org		

## Summary of the R-PP

Dates of R-PP preparation (beginning to submission):	18/07/2010-01/06/2012
Expected duration of R-PP implementation (month/year to month/year):	18/07/2010-31/05/2015
Total budget estimate:	\$10,273 Million
Anticipated sources of funding:	from FCPF: 3,699,000 Million from UN-REDD: N/A Local Government Contributions (estimate): \$250,000 to be confirmed.  From REDD CCAD-GIZ project: \$ 1,0 million (not official and to be defined) Resources with unassigned sources of funding: 6.7 Million
Expected government signer of R-PP grant request (name, title, affiliation):	Roberto Araquistain Cisneros Vice minister Ministry of the Environment and Natural Resources (MARENA)
Expected key results from the R-PP implementation process:	Outcome 1 Sufficient local, territorial, regional and national knowledge to understand and actively participate in the design of the ENDE strategy, its reach, goals and concrete activities required to enable the REDD+ implementation in the country.  Outcome 2 Local, territorial, regional and national capacity building, acquire and share techniques and technology between the stakeholders involved in carrying out the REDD+ mechanism in the country.  Outcome 3 A national and regional revised ENDE-REDD+ forest monitoring system, reviewed and selected by local, territorial, regional and national stakeholders, where key issues of the monitoring system have been agreed upon, such as, variables, indicators and benefit distribution.  Outcome 4 Key local, territorial, regional and national stakeholders interested in implementing ENDE-REDD+ measures, are aware of the importance of the ENDE-REDD+, and have participated in the design and/or consultations of each RPP component, as well as in the planning and execution of the activities in the preparatory stage of the ENDE-REDD+.

<sup>1</sup> The Governments contribution has yet to be accounted, but it is estimated to be between 5 and 10% of the current budget.

#### **Executive Summary**

Please provide a one- to three-page summary of the R-PP in the space below, including: your assessment of the current situation, overarching goals of R-PP preparation, your proposed activities and expected results of each component, schematic of the expected readiness process, and the total funding requested and timing.

#### Add your description here:

#### **Executive Summary**

The Reconciliation and National Unity Government of the Republic of Nicaragua, through the Ministry of the Environment and Natural Resources, has the pleasure to submit for formal consideration and assessment by the honorable members of the Forest Carbons Partnership Facility (FCPF), gathered in the twelfth session over the period between the 27th and 30th of June 2012 in the City if Santa Marta, Colombia, the readiness and implementation proposal of the National Strategy for Avoided Deforestation, as a national policy platform to carry out activities that will help Reduce Emissions from Deforestation and Forest Degradation (REDD+).

The ENDE-REDD+ is conceived as the political and strategic framework of the Nicaraguan State to integrate, at a national, state and local level, activities focused on reversing the leading causes of deforestation and forest degradation taking into consideration the restitution of the rights of native peoples and the people of Nicaragua in general, to enjoy natural resources in a rationed and sustainable way.

The ENDE-REDD+ proposal arises as an initiative from the collaborative process of forestry governance that functions based on national forestry policies and legislation and has the broad support of the different public and private sectors as a way to fight, in an effective way, against deforestation and forest degradation, which are direct causes of climate change. The integration and dialog processes of this proposal counts on the direct support of the PCPF NITF-099264 donation through the World Bank, of the REDD/CCAD-GIZ Program for Central America and the Dominican Republic, of the MASRENACE-GIZ Program and the Office of the FAO in Nicaragua.

In Nicaragua, 40% of the economically active population is dedicated to agriculture, fishing and cattle raising, therefore their income is dependent on the endogenous and exogenous changes in these sectors. The farming system generates over 60% of exports, is the source of 32.2% of all employment and contributes 19% of the Gross Domestic Product (GDP), with a growth rate of 20.8%.

The countries extension of forest is estimated at 29.4% of the national territory, equivalent to 3,533,749.7 ha, of which 98% are natural forests. Of the total natural forests, 90.3% are broad leaf forests. 81% of the country's forests are in the Caribbean Coastl and Jinotega regions and the indigenous and afro-descendant communities occupy close to 50%.

Deforestation and forest degradation represent the leading environmental problem in Nicaragua. The leading causes are i) the expansion of the agricultural frontier in the last five decades (migratory agriculture and extensive cattle raising); ii) felling and illegal extraction of forest products (wood and timber), iii) forest and agricultural fires, iv) Environmental emergencies due to natural phenomena (hurricanes, mud slides, flooding, drought, forest plagues), v) social pressure over the need for resources by poor families and vi) settler invasions of indigenous territories.

To address current and future climate change problems, the Reconciliation and National Unity Government is promoting different national climate change mitigation and adaptation strategies. Among them is the readiness phase of the National Strategy for Avoided Deforestation ENDE, within the REDD+ framework (see table 1). Both concepts are combined and incorporated in the strategic

plan such as The National Plan for Human Development. Another suggested strategy is a substantial change in the development model, which transforms the quantity and quality of the energy sources, from 25% renewable in 2007 to 94% renewable in 2017, through direct investment, expanding opportunities for private investment and approving financing for hydro-electric, solar, geothermic and aeolian projects, to attain sustainable development. Currently, Nicaragua is second among countries in Latin America and the Caribbean to spearhead clean energy projects.

At a sub-national level, in Nicaragua, 62.7% of the forests are located in the Autonomous Regions of the Caribbean. In these regions over 50% of potential ENDE-REDD+ areas of the country are concentrated.

The National Development Plan for the Caribbean Coast proposes an integral human development model, in harmony with the culture and the geography of the Caribbean, which includes all three regions, that will strengthen the cultural identity and an equitable increase in economic growth, via three axis: i) increase the economic wellbeing for the communities of the Caribbean coast, ii) contribute to the equitable, sustainable and harmonious economic transformation between human beings and nature; and iii) strengthen the autonomous institutions to guide human development. In order to implement the National Human Development Plan (PNDH), the Producers Cabinet was formed, headed by the President of the Republic and State institutions associated with the farming and forestry sector.

This proposal summarizes the legal and institutional elements of the country, as well as the will of the State to coordinate efforts in order to achieve results during the implementation of the different policies and strategies of focused on reducing the effects of deforestation and forest degradation.

Nicaragua has seen significant advances in its organizational processes of ENDE-REDD+; over the last five years it has gradually organized the readiness platform of basic conditions needed to formulate, dialog, consult and implement the ENDE-REDD+. Nicaragua sees the ENDE-REDD+ mechanism as a great opportunity, and attempts to focus its efforts on fighting national deforestation and forest degradation, and to create a trans-sectoral mechanism that can identify multiple benefits and cobenefits of the forest.

The readiness phase of the ENDE-REDD+ strategy takes into account the different branches of government, as well as the regional, municipal and territorial levels of governments in the Autonomous Regions; coordinates the national institutional effort with the established technical and governmental instances, which have been, over the past eight years, developing and working within the framework of the specified laws established for these zones with special systems; an administration coordinated at the different levels.

In order to develop the National Strategy for Avoided Deforestation ENDE-REDD+, a plan will be designed for the consultation and participation process (PCP) specifically for the next phase. This consultation process will adhere to the requirements of the United Nations Declaration of the Rights of Indigenous Peoples (UNDRID) 169 of the ILO, ratified by the Government of Nicaragua, which includes the free, prior and informed consent of the indigenous peoples. This implies respect of their culture and vision, the use of their oral and written language in the process of consultation, and the traditional consultation mechanisms of these communities. Moreover, this process will adjust to the requirements of the safeguards policies of the World Bank (OP 4.10) related to the indigenous peoples and the World Bank guidelines on the participation of the stakeholders.

The multi-criteria analysis suggest a methodology based on the integration of the Geographic Information Systems (SIG), the Multi-Criteria Assessment Techniques (EMC) and the analytical hierarchy methods, so as to procure a model the will make it easier to locate the areas of deforestation

and degradation, which includes the socioeconomic, environmental and productive variables associated with these processes and with the potential to be applied in the framework of ENDE-REDD+. A digital vector and raster database was built which included biophysical, environmental, socioeconomic, and land-use variables, associated with land planning, defining the surface where degradation and deforestation occur. According to the results of this model, the leading causes of deforestation in Nicaragua can be attributed first to cattle raising activities and second to the farming activities that put a strain on the forested spaces of the national territory.

Among the leading limitations to implement the Reduction of Deforestation and Degradation of Forests under the international mechanism REDD+ are: (i) limited technologies and technical capabilities of the national institutions associated with the environment and forestry sectors, (ii) insufficient and weak conservation and forest management promotion policy, (iii) weak and insufficient systems of environmental and forestry planning and monitoring. For example: Nicaragua does not have enough environmental and forestry indicators to evaluate the state of advancement or reduction of the processes of deforestation and degradation at a national level, (iv) even more inter-institutional coordination is needed to develop a real environmental and forestry monitoring system in the country.

Our proposal includes the following guidelines:

- 1. Strengthen the institutional capabilities and the governing forestry structures
- 2. Align the political and regulatory framework
- 3. Technological restructuring of the agricultural, livestock and forestry production systems
- 4. Develop incentives that will lead to the protection, conservation and changes of soil use
- 5. Strengthen the commercial framework and value chains of the products of these activities
- 6. Improve the territorial governance and legislation processes of indigenous properties (restructuring phase)

As part of the strategy a monitoring system will be defined which includes biophysical (benefits and cobenefits) and socioeconomic elements , and a social and environmental safeguards system where the different stakeholders , specially the indigenous peoples, can evaluate and monitor from their territories, the development of the ENDE-REDD+

#### Acronyms used in this document

AMICA Indigenous Women's Association of the Atlantic Coast

ANA National Water Authority

ANACC Nicaraguan Alliance Against Climate Change AMUNIC Associations of Nicaraguan Municipalities

APRODIN Nicaraguan Association of Promoters and Advocates of Indigenous Rights

BOSAWAS Bocay, Saslaya, Waspuk Biosphere Reserve

CADPI Indigenous Peoples Autonomy and Development Center
CAMIPYME Support Center for the Micro, Small and Medium Enterprise

CAPS Committee on Drinking Water and Sanitation

CCF-A Forest and Environment Advisory Council of the RAAN

CEPREDENAC Coordination Center for the Prevention of Natural Disasters in Central

America

CJN Nicaraguan Youth Council

CMDS World Summit on Sustainable Development

CMNUCC United Nations Framework Convention on Climate Change

CONAGAN National Cattle Ranchers Commission

CONAPAS Committee on Drinking Water and Sanitation

CONAFOR National Forestry Commission

CONIMIPYME Nicaraguan Council for the Micro, Small and Medium Enterprise
CNUMAD United Nations Conference on Environment and Development

COPAGRO Agro-ecological or Organic Production Council

CORAZON World Bank Bi-national Project in the BOSWAS Reserve

COSEP Superior Council for Private Enterprise
CRAAN North Atlantic Autonomous Region Council
DGCC General Management on Climate Change

DIPECHO European Commission Disaster Readiness Program

DINF National Forestry Inventory Department of the National Forestry Institute

DIPECHO European Commission Disaster Readiness Program

EdN Nicaraguan Army

EDANES Damage Assessment and Needs Analysis
ENABAS Nicaraguan Enterprise for Basic Foods
ENACAL National Drainage and Aqueducts Enterprise

ENDE National Strategy for Avoided Deforestation

ESMF Environmental and Social Management Framework
FAGANIC Nicaraguan Federation of Cattle Ranchers Associations
FAO Food and Agriculture Organization of the United Nations.

FCR Rural Credit Fund

FCPF Forest Carbons Cooperative Fund

FOSOVI Housing Social Fund

FONADEFO National Fund for Forest Development
GAPC Environmental Cabinets of Citizen Power

GEI Green House Gases

GIZ German Collaboration for Development
GOFO Territorial Committee for Forest governance
GRUN Reconciliation and National Unity Government

GTI Indigenous Territorial Government
GTRE ENDE-REDD+ Working Group
IDR Rural Development Institute
INAFOR National Forestry Institute

INETER Nicaraguan Institute of Territorial Studies

INFOCOOP Nicaraguan Institute for Cooperative Development
INIDE National Institute of Development Information
INIFOM Nicaraguan Institute for Municipal Development
INTA Nicaraguan Institute for Farming Technology

INVUR Urban and Rural Housing Institute
MAGFOR Faming and Forestry Ministry

MARENA Ministry of the Environment and Natural Resources

MASRENACE Program for the Sustainable Management of Natural Resources and Business

Skills Development of the GIZ in Nicaragua

MIFIC Ministry of Finance, Industry and Commerce

MINSA Ministry of Health

MOSAFC Family and Community Health Model
MPMP Medium Term Budgetary Framework
MRV Survey, Reporting and Verification System

NNUU United Nations

ODM Millennium Development Objectives
ONG Non-Governmental Organization
PCaC Farmer to Farmer Program
PIB Gross Domestic Product

PCSSAN Joint Food Safety and Sovereignty Program
PERFOR, ERA Central American Cooperation Agreement

PESA Special Food Safety Program
PFN National Forestry Program

PINE Comprehensive School Nutrition Program

PDCVD Design, consultation, verification and dissemination plan

PNDH National Fund for Human Development
PNUD United Nations Development Program
PCP Consultation and Participation Process

PRORURAL Sector Program for Productive Rural Development

RAAN North Atlantic Autonomous Region
RAAS South Atlantic Autonomous Region

REDD Reducing Emissions from Avoided Deforestation and Forest Degradation
REDPCN Network of Indigenous Peoples of Pacific, Center and Northern Nicaragua

RL/REL Reference Level/ Reference Emission Level

RPP/ENDE Readiness Phase of REDD+ of the National Efforts to reduce Deforestation

and Forest Degradation

SEJUVE Presidential Youth Secretariat

SESA Environmental and Social Assessment System
SDC Secretariat of the Caribbean Coast of the SETEC

SICA Central American Integration System
SINAP National System of Protected Areas

SINIA National System of Environmental Information

SINAPRED National System for the Prevention, Mitigation and Attention to Disasters

SNU United Nations System

SETAB BOSAWAS Technical Secretariat

STRE Technical Secretariat of the ENDE-REDD+ Process
TAC Annual Switching Rate (referring to land use change)

ToR Terms of Reference

UCA NITLAPAN Research, Creation and Dissemination of New Models and Methodologies for

Local Rural and Urban Development

UNA National Agrarian University

UNAG National Farmers and Cattle Ranchers Union

UNI National Engineering University

UN-REDD UN-REDD Program

UNDRID United Nations Declaration of the Rights of Indigenous Peoples

URACCAN University of the Autonomous Regions of the Caribbean Coast of Nicaragua

#### **Component 1: Organize and Consult**

#### **1a National Readiness Management Arrangements**

[Please include each component's standard box like this one in your submission]

Standard 1a the R-PP text needs to meet for this component: National Readiness Management Arrangements:

The cross-cutting nature of the design and workings of the national readiness management arrangements on REDD-plus, in terms of including relevant stakeholders and key government agencies in addition to the forestry department, commitment of other sectors in planning and implementation of REDD-plus readiness. Capacity building activities are included in the work plan for each component where significant external technical expertise has been used in the R-PP development process.

#### Please provide the following information:

- Summarize the national readiness management arrangements in the space below in a few pages;
- Provide a brief summary activity and budget and funding in Table 1a (detailed budget data and funding table go in Component 5);
- If necessary, attach a work program or draft input to ToR for activities to be undertaken in Annex 1a.

#### Add your description here:

#### **National Readiness Management Arrangements**

#### Introduction

Due to its geographic location, Nicaragua is part of a vulnerable region that is frequently affected by natural phenomena that are a constant threat to its population (volcanic eruptions, earthquakes, dangerous meteorological phenomena such as tropical storms and hurricanes). This vulnerability to natural phenomena increases in magnitude and intensity due to the effects of climate change and the processes of deforestation, erosion, sedimentation, pollution, expansion of the agricultural frontiers, improper land use and the deterioration of natural resources . **Nicaragua is among the 5 most vulnerable countries in the world**<sup>2</sup>; and according to the study performed by the IADB in the year 2000, it has the most prevalent vulnerability among the 14 Latin American countries studied.



Figure 1. Nicaragua's Location in Central America

<sup>&</sup>lt;sup>2</sup>Germanwatch. Global climate risk index 2011. Who suffers most from extreme weather events? Weather-related loss events in 2009 and 1990 to 2009.

Nicaragua is the largest country in Central America with 130,373.47 Km² (including 10,033.93 of lakes y lagoons) and a total estimated population of 5,483,447 inhabitants³; it is in 124th place in the Human Development Index 2010 (IDH), with a per capita gross domestic product of US\$ 1,126 dollars (BCN⁴), considered one of the lowest in Latin America with an extreme poverty index of 18.5%⁵. The **Gini coefficient showed improvement** when it fell from 0.532 (2005) to 0.46 (2009), making it **third among the countries with the best results in Latin America**⁶.

In Nicaragua, 40% of the economically active population is dedicated to agriculture, fishing and livestock, therefore their income is dependent on the endogenous and exogenous changes in these sectors. This factor affects the country's initial vulnerability<sup>7</sup>. The farming system generates over 60% of exports and is the source of 32.2% <sup>8</sup> of all employment. The farming sector contributes 19% of the Gross Domestic Product (GDP), with a growth rate of 20.8%. The contribution of the forestry sector to GDP<sup>9</sup>, in the last 6 years has decreased to a sum equal or less than 1%. Close to 32% of producers are dependent on farming for their sustenance<sup>10</sup>. Due to poverty conditions, the lack of access to the market and information and above all the scarce infrastructure, makes it very difficult for them to fight the adverse consequences of climate change. The National Human Development Plan recognizes that the consequences of climate change are a threat to human development and the efforts of countries like Nicaragua to reduce poverty; therefore these efforts must be taken on in an increasingly connected way.

The Nicaraguan territory is characterized by 60% forested land<sup>11</sup>, steep inclines in large parts of the territory, erodible soils, mostly of volcanic origin, and intense rains (over 100mm/hr), which is further evidence its level of vulnerability. Even without taking into consideration the climate change phenomenon, since the 1960's there has been an accelerated degradation of natural resources, soil and forests due to increased patterns of monocultures which are highly dependent on external consumables, and extensive cattle herding, both in detriment of the forested areas, resource degradation and therefore its natural capital.

The forest ecosystems are considered a direct source of resource for the rural and indigenous communities which are dependent on those ecosystems because of the multiple benefits (goods and services) that they generate and for their ecological functions (hydrological cycles, micro climate, water production, soil conservation, erosion control, among others); all of which is key for the tourism, agroecotourism, industry, transportation, energy, farming and forestry sectors to be able to avail themselves of, use and enjoy. Therefore, the forests and all the forest ecosystems are vitally important to the entire country's population.

The disasters that have affected Nicaragua have demonstrated the severe vulnerability of the country's economy to these threats. The effects of climate change make Nicaragua one of the most afflicted countries in Central America. With the increase in population, the demands for water could increase 300% by the year 2050. The availability of renewable water sources could decrease by 35%. The country's Biodiversity Potential Index (IBP) would be reduced 30% to 75%. Likewise, basic grains output

<sup>&</sup>lt;sup>3</sup>National Institute of Statistics and Census (INEC) 2005

<sup>&</sup>lt;sup>4</sup> Nicaraguan Central Bank Report 2010

<sup>&</sup>lt;sup>5</sup> OPS 2002 Country profile, Nicaragua

<sup>&</sup>lt;sup>6</sup> CEPAL, cited by INDE, 2011

<sup>&</sup>lt;sup>7</sup> BCN 2009 Cited by Milán, 2010; Notes on climate change in Nicaragua.

<sup>&</sup>lt;sup>8</sup> Nicaraguan Central Bank Report 2010

<sup>&</sup>lt;sup>9</sup> Gutiérrez G. 2011; GIZ; forestry sector accounting in the national accounts of the GDP of Nicaragua.

<sup>&</sup>lt;sup>10</sup>CEPAL 2010 The economy of climate change in Central America.

<sup>&</sup>lt;sup>11</sup> Nevertheless, the sector only contributes close to 1% of GDP.

will tend to diminish significantly (30 to 50%) over the next decades<sup>12</sup>. It is also possible that by the year 2020 the basic grain producing zones may increase due to migratory farming, causing major erosion problems and the expansion of the agricultural frontiers<sup>13</sup>.

The countries extension of forest is estimated at 29.4% of the national territory, equivalent to 3,533,749.7 ha, of which 98% are natural forests. Of the total natural forests, 90.3% are broad leaf forests. 81% of the country's forests are in the Caribbean Coast and Jinotega regions and the indigenous and afro-descendant communities occupy close to 50%<sup>14</sup>. Close to 2 million hectares are being overused by farming activities, making it the leading cause of deforestation, calculated at 76,000ha/year. Nicaragua has 9 RAMSAR sites and 405.502 hectares declared as important international wetlands<sup>15</sup>.

Deforestation and forest degradation represent the leading environmental problem in Nicaragua. The leading cause is the expansion of the agricultural frontier in the last five decades (migratory agriculture and extensive cattle farming). The central problem is the loss of forest, the degradation of the forest ecosystems and with that, the reduction in the production of its goods and services, impacting the quality of life of the population. The topic is dealt with in detail in section 2.a.

#### Some revealing statistics about Nicaragua's forestry problems

- Annual deforestation is estimated to be about 70,000 hectares (INAFOR, 2010)
- Forest areas of the Pacific have lost between 30 to 80% of their natural ecosystems (MARENA, 2007)
- Loss of protected natural ecosystems, their biodiversity and their capacity to generate environmental goods and services (water, biodiversity, carbon capture) (MARENA, 2007)
- It is estimated that 40% of forest soils in Nicaragua that have been seized are used for farming activities. (INAFOR, 2010)
- The tropical wetlands ecosystem represents almost 60% of the national territory and is suffering strong degradation due to inadequate use and soil management. (MARENA, 2007)
- In Nicaragua drought areas represent approximately 14% of the national territory and are characterized by severely degraded soils. (MARENA, 2007)
- According to the green house gases inventory, based on the year 2000, total emissions were estimated at 101,182Gg CO<sub>2</sub> and total absorption was 68,493Gg CO<sub>2</sub> (MARENA 2008). This outcome is mainly due to land use change, mainly deforestation and forest degradation (MARENA,2008)

A detailed analysis of the direct causes of the phenomena is described in section 2.a.

#### 1.- Elements of the National Forest Environment Management in the formulation of ENDE

Nicaragua, through the Reconciliation and National Unity Government (GRUN), is doing its part in building solutions to the causes and effects of climate change. Conscientious of the close relations between energy, economy, environment and development, the Government has proposed a substantial change in its development model, transforming the quantity and quality of its energy matrix from 25% renewable in 2007 to 94% renewable by 2017, through direct investment, expanding opportunities for private investment and approving financing for hydro-electric, solar, geothermic and aeolian projects, and working towards a sustainable development. Currently, **Nicaragua is second among countries in Latin America and the Caribbean to spearhead clean energy investment projects**<sup>16</sup>, surpassed only by Brazil.

 $<sup>^{12}</sup>$  CEPAL , et al, 2010; The economy of climate change in Central America. 2010 Summary.

<sup>&</sup>lt;sup>13</sup> Milán, 2010; Notes on climate change in Nicaragua.

<sup>&</sup>lt;sup>14</sup> INAFOR, FAO, 2009; Nicaraguan National Forestry Inventory

<sup>&</sup>lt;sup>15</sup> Second in all of Middle America

 $<sup>^{16}</sup>$  Climascopio Report 2012, in the framework of the 53 Annual Assembly of the IADB

Nicaragua was the first country to sign on to the Universal Declaration on the Common Good of Mother Earth and of Humanity (2010), which is based on the principles of protection and restoration of the ecosystems, with a special focus on biological diversity. As a practical expression of these principles, in 2010 the National Environment and Climate Change Strategy was approved to guarantee the participation of the people and the governmental institutions, to develop conservancy actions and natural resource preservation<sup>17</sup>.

Furthermore, as part of the historical compromise with the people of Nicaragua and in line with the international dialog<sup>18</sup>, it is working in a systematic and consistent way to eradicate poverty and inequality, underpinning a pro-poverty growth with social responsibility and a change in the production and consumption patterns, ensuring more citizen security and achieving sustainable development in energy, and food security and sovereignty. The approaches that favor and/or combine the country's strategy to combat poverty and climate change are highly praised by the Government. Nicaragua must go beyond bad replicas and experiments with its own growth and develop a model, with its own cultural and historical characteristics and based on the use of its land. **The ENDE-REDD+ seeks to make a substantial contribution in this direction.** 

To address the current and future climate change problems, the Reconciliation and National Unity Government (GRUN) is promoting different national mitigation strategies, as well as climate change adaptation strategies, among them, the preparation phase of the National Strategy for Avoided Deforestation, ENDE-REDD+, and will incorporate them into their strategic plan, such as the National Human Development Plan.

The National Human Development Plan defines the priorities in the fight against hunger and poverty. This Plan defines as one of its principles the "Sustainable development for the defense, protection and restoration of the environment" focused on 11 Environmental Policies that will improve the wellbeing of the people, to overcome poverty and preserve the natural patrimony; among them the Adaptation and Mitigation Policy against Climate Change (PAMCC), with a focus on preparing people to reduce their vulnerability and adapt to climate change, with a priority on adapting the human systems with the objective to reduce the poverty gap, as well as reduce land use change in the agricultural sector (cattle raising), and contribute to the energy matrix through renewable energy.

ENDE-REDD+<sup>19</sup>is conceived as an implementation tool in the strategic and programmatic framework with regard to mitigation and climate change adaptation. It is aimed at reducing emissions due to deforestation and forest degradation, as well as preventing and reducing the negative impact of climate change, through increasing resilience and coping capabilities of the forest and farming ecosystems and of the communities that depend on them, in order to reduce social, ecological and economic vulnerability, and to create the capabilities to contribute to the mitigation of GEI (mainly CO<sub>2</sub>); ENDE-REDD+ is committed to attaining sustainable management of forests, to biodiversity conservation, to increase the carbon reservoirs, and to generate the co-benefits of conservation and its effects on the wellbeing of the people. We understand REDD+ to be a mechanism capable of providing economic benefits that contribute to conserve the forests and even contribute to the reduction of green house gases (GEI). It is expected that this mechanism will offer significant co-benefits, such as,

<sup>&</sup>lt;sup>17</sup> GRUN; Profess report of the PNDH, 2010

<sup>&</sup>lt;sup>18</sup> Preparatory Meeting of the United Nations Conference on Sustainable Development, "Rio+20".

<sup>&</sup>lt;sup>19</sup> This conceptualization of ENDE will be the basis for areas of consultations. This definition is a proposal that will be reviewed, evaluated and enriched in teas of participation at the national, regional, community and territorial levels. Therefor they can vary if contributions to the current definition arise during these procedures .

ecosystem maintenance, improved biodiversity, improved rural livelihood and climate change adaptation.

Hereafter deforestation and degradation (DD) are understood to mean:

Deforestation: is the conversion, by direct human activity, of forested land into non-forested land (areas below the forest threshold, lower that 10% forest cover).

Degradation: is the condition by which a forest has been reduced in its natural capacity, but not below 10% of its forest cover (it is still within the forest threshold). Forest degradation is considered a long term reduction in carbon stocks, in the forest cover as well as at the top, nevertheless, the area is not reduced below the threshold definition of forest<sup>20</sup>.

**TABLE 1: Brief Comparison between REDD+ and ENDE** 

Comparative elements	REDD+	ENDE		
Focus	Mitigation	Mitigation and Adaptation		
Eligible	Reduce emissions due to	Reduce emissions due to deforestation		
methods	deforestation	Reduce emissions due to degradation		
	Reduce emissions due to	Improve carbon reserves		
	degradation	Carbon reservoir conservation		
	Improve carbon reserves	Sustainable forest management		
	Carbon reservoir conservation	Improvement of sustainable livelihood (agro-forestry,		
	Sustainable forest management	forest grazing, ecologic agriculture, community forest		
		managements)		
		Co-benefits of the forest, ecosystem goods and services.		
Characteristics	Incentives to improve sustainable	Attempts to strengthen strategies and existing national,		
	livelihood	regional and territorial plans.		
	Compliance with social and	Attempts to promote a fund for environmental-forest		
	environmental safeguards.	conservation and management of the forests, as an		
	National and International cross-	institutional mechanism.		
	checks.	Non-market approach and rights restitution to those		
	Demanding and expensive	who conserve their forests.		
	technical requirements.	Apply co-benefits and biodiversity.		
	Market and non-market	Focus on improving resilience for adapting to climate		
	mechanisms.	change		
		Complete respect for <b>mother earth</b> and the right of the		
	V 7	indigenous peoples.		

17

<sup>&</sup>lt;sup>20</sup> Terminology approved in the Marrakesh agreements (Land Use, Land-use Changeand Forestry) found in document FCCC/CP/2001/13/Add.1, p.58. <a href="http://www.forru.org/PDF\_Files/rfrtfpdf/rfrtfappendix.pdf">http://www.forru.org/PDF\_Files/rfrtfpdf/rfrtfappendix.pdf</a>

#### Nicaragua has advanced its institutional legal framework by delineating defining policies

Nicaragua has a modern legal framework in the forest and environment sector, consistent with the expectations established in this readiness phase. Nevertheless, there is little coordination between manufacturing and environmental policies and laws, which generates atomatization of roles and functions of the entities in charge, which results in an ineffective implementation. This will be dealt with and improved during the readiness and implementation phase. Some of the most important reference tools are:

The 25-2001 Decree: Nicaragua's environmental policy states in "Article 1.- Establish the Nicaraguan Environmental Policy for the purpose of guiding the coherent actions of the public administration, at a central, regional and municipal level, as well as involve civil organizations and the Nicaraguan people in general, in order to preserve, improve and recover an environmental quality favorable to life, guaranteeing harmony between environmental management and economic growth, social equality, quality of life improvement and the sustainable preservation of the environment".

The 69-2008 Decree: The National Sustainable Development Policy of the Forestry Sector of Nicaragua states in Article 3.- **Objective:** With a high level of citizen participation, to contribute to improving the quality of life of the current and future generations of Nicaraguan people, giving priority to the families of small and medium forest and agricultural producers, peasants, field hands, indigenous peoples, afrodescendants and ethnic communities; promoting sustainable development of the forestry sector with a focus on the replenishment of the forest resources, avoided deforestation, rationed forest management and community foresting with an entrepreneurial vision.

This policy also defines specific key objectives such as: to promote forestry governance mechanisms and coordination, encourage intra-sectoral associative processes and territorial management; to strengthen and modernize the National Forestry Management System capabilities; to encourage the coordination of the agricultural, cattle raising and forestry value chains with the promotion of financing and development mechanisms for the development of value chains that use and manage the forest ecosystems of the nation in a sustainable manner".-

Historically, the efforts to reduce deforestation and degradation have concentrated on legal and institutional political instruments, within the forest sector, with a coercive focus, while the underlying causes stem from the agricultural sector, an activity that is deeply rooted in the Nicaraguan culture. This is evidenced, when analyzing the number of laws and norms of both sectors, by a disproportionate difference, in which there is clearly a much larger content in the forestry activity.

#### 1.-The Citizen Power model

Environmental Cabinets of Citizen Power<sup>21</sup> (GAPC) were created in 2007 with the aim that the Nicaraguan people of different social sectors of the country, engaging in participative and direct democracy, organize and participate in the integral development of the nation in an active and direct way and that they support the plans and policies of the country. These GAPC have a presence in the communities, regions, neighborhoods, districts, municipalities, departments, autonomous regions and at the national level. The coordination of the GAPC at a national, departmental and municipal, regional and neighborhood level, has allowed the participation of about 350,000 students each year in the National Reforestation Campaign, and the creation of 476 voluntary community brigades for the prevention and control of forest fires at a national level. The coordination effort will contribute to the operability of the ENDE-REDD+.

<sup>&</sup>lt;sup>21</sup> Decree No. 112-2007 Creation of the Citizen Power Councils and Cabinets. November 2007 See: http://legislacion.asamblea.gob.ni/Normaweb.nsf/%28\$All%29/45B8626344F8E110062573D700655C46?OpenDocument

The axis of the Citizen Power propelled models establish, among others, the following: i) improve the quality of life of the people of Nicaragua, in shared responsibility with the citizenry, incorporating the principles of defending nature and the environment, fighting poverty and conserving the natural patrimony; respecting the ancestral rights of the indigenous peoples and of the ethnic communities; ii) implement an integral, informed and participative environmental management model, that reduces the vulnerability to climate change, that will favor the integrated management of water basins, massive reforestation, conservation of protected areas, the protection of biodiversity and the reduction of pollution.

#### 2.- The National Environmental and Climate Change Strategy

In April of 2010 the Government, through the Office of the President, launched the National Environmental and Climate Change Strategy Action-Plan 2010-2015, upheld in Article 60 of the Political Constitution<sup>22</sup> and the principals of the PNDH. It includes a wide range of knowledge at the basin level and of productive sectors, where it deals with climate risks, vulnerabilities and action lines in an integral way to create the institutional agreements, technical capabilities and necessary conditions for its implementation. The measures identified are aimed at strengthening the efforts to improve the quality of life of the population and constitutes an environmental and socioeconomic management tool.

The ENDE will be immersed or closely linked with the ENACC, as well as with other instruments and directives related to deforestation and degradation in the country. The ENDE-REDD+ proposal is formulated with directives in the PNDH, PDHCC, PAMCC, ENACC, and other international, national and regional development strategies, instances and instruments, such as the CMNUCC international frameworks and instruments and the social, environmental and indigenous peoples safeguards. In the regional arena, the PERFOR, the ERAS, the ERCC and in the national arena the ENDE are based on the PNDH.

This R-PP does not assume to precisely define the ENDE-REDD+, it attempts to create the organizational and financial conditions to develop the processes and areas of consultation and participation, taking into account the political and environmental management tools, rural and agricultural, and other strategies developed in the sector for the effective implementation of the ENDE-REDD+, including a Social and Environmental Assessment Strategy (SESA), in the entire formulation and execution process.

#### 3.- Arrangements and Provisions for the National Management of the Preparation Phase

The arrangements for the national management of the readiness phase are focused on managing and coordinating the activities of the ENDE-REDD+ phase, while they are being incorporated in the strategies and processes of broader work such as the National Human Development Plan, Environmental Adaptation and Mitigation Policies (PAMCC), the National Environmental and Climate Change Strategy (ENACC), among others. Therefore, these proposed arrangements, instances, functions and mechanisms have two directions: the current work processes to confront climate change, and the arrangements and mechanisms that respond to the ENDE as part of the management arrangements for climate change mitigation and adaptation, including plans with short, medium and long term results.

One of the main outcomes of this analysis is the combination of existing coordinating entities with the inter-sectoral working group, at a national level, that includes the main stakeholders with well defined roles and essential responsibilities. Likewise, it establishes the SESA coordination mechanisms to

<sup>&</sup>lt;sup>22</sup> "Right to a healthy environment. The Nicaraguan people have the right to live in a healthy environment. It is the duty of the State to preserve, conserve and rescue the environment and natural resources.

integrate social and environmental considerations in the readiness and implementation phase of the ENDE-REDD+.

In order to propose institutional arrangements that are effective and viable from a legal standpoint for the formulation and implementation of the ENDE-REDD+, an analysis of the mandates and interests of the stakeholders and of the possible strategies to be applied, has been carried out in order to achieve the objectives of the ENDE-REDD+. The analysis presented here is a product of the dialogs and joint planning efforts of the GRUN, through the MARENA , in order to try to resolve Nicaragua's deforestation, forest degradation and environmental problems.

The roles and functions of each of these actors are based on the analysis of the legal framework and institutional capabilities, and have been crucial in the production of this preparatory phase of the ENDE-REDD+ Strategy. They will also be important for the precise definition of roles through institutional framework reform, operational regulations of each of the three levels of the strategy, in the preparatory phase, as well as in the following phase. These regulations will be prepared in the R-package phase, with financial support. Likewise, the definitions included in this analysis will be key components to be included in the guidelines and strategic actions that this document establishes in section 2.b.

#### **Climate Change Political Institutional Framework**

The guidelines of the PNDH 2012-2016 are: i) economic growth and macroeconomic stability to increase jobs and reduce poverty and inequality; ii) strengthen the great alliance between workers, producers and the government; iii) sovereign and independent foreign policy and external cooperation, open to all the countries of the world in the fight against poverty, in order to benefit Nicaraguan families; iv) Central American integration, of the Latin American and Caribbean ALBA through CELAC; v) citizen security and the fight against drug trafficking and organized crime; vi) the integral and autonomous development of the Caribbean Coast; vii) participative public administration and direct democracy; viii) the common good and social equality for Nicaraguan families; ix) science, technology, innovation and entrepreneurship for the transformation of Nicaragua; x) the manufacturing sector, giving priority to family, community and cooperative economics and food sovereignty and safety; xi) the social, transportation, energy and production infrastructure for the transformation of Nicaragua, and xii) to protect Mother Earth and climate change mitigation and adaptation. This last guideline is in line with the ENDE.

## EJES TRANSFORMADORES DE NICARAGUA PLAN NACIONAL DE DESARROLLO HUMANO

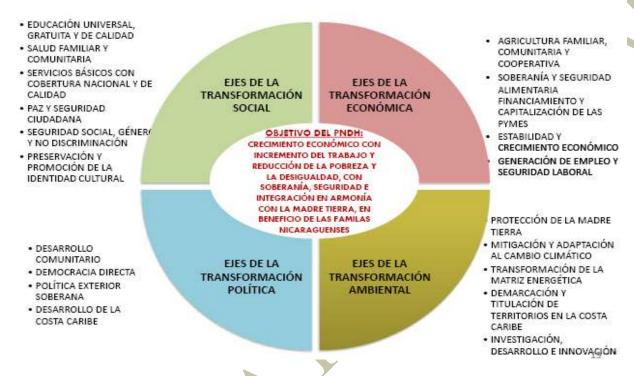


Figure 2. PNDH Axis in Nicaragua

The PNDH of the GRUN<sup>23</sup> also includes in a unique way, the development strategy for the Caribbean Coast and the transformation of the energy matrix. As part of the same plan, monitoring and assessment tools are presented, which allow to assess its own performance, the results and impact, and at the same time, define citizen participation and consultation processes with its own unique and genuine GRUN management mechanisms, which will be applied in all the development spheres of the country. The GRUN has determined in the PNDH that it is necessary to reverse deforestation and forest degradation rates. The ENDE-REDD+, through SESA, must have channels that facilitate the monitoring and assessment of the plans effectiveness, with a social and environmental perspective.

The PNDH actions referred to in the forestry sector are: i) forest regulations, in compliance with laws and policies to increase credibility and governance; ii) decentralization, distribution and regionalization to improve the process of conferring powers and capabilities of forest management, toward regional and municipal governments; iii) legislation and control to strengthen and modernize the National Forestry Legislation, Control and Verification System; iv) promote and protect the forests to adequately value the forest resources; v) prevent and protect the forests to preserve the genetic riches of the forest, particularly in protected areas; vi) community forestry of the indigenous and ethnic peoples in order to recognize their rights in the management of forest; vii) coordination of the forest value chain to assist its integration; viii) the territorial environmental legislation of forest resources; and ix) access

<sup>&</sup>lt;sup>23</sup> Presented by the Office of the President of the Republic of Nicaragua in 2008.

to resources that favor long term investment and economic, social and environmental development in the territory.

In a climate assessment of the Nicaraguan Human Development Plan, carried out by the PNUD between October 2009 and March 2010 for the forest and agricultural strategy, a specific mention related to climate change remarked the need for improving practices and tools for the sustainable management of the soil, water and forests in order to confront climate change. Likewise, an emphasis on the use of sustainable natural resources and risk avoidance of future generations was proven, which is a key foundation to promote climate change adaptation.

The Sectoral program for Rural Development PRORURAL Incluyente, represents the countries forest and agricultural strategy and integrates three programs: i) the National Food Program; ii) the National Forest Program; and iii) the National Rural Agro-Industrial Program. This program is aimed at reducing rural poverty, improve the quality of life and standard of living of people, in order to achieve full human and patrimony development for current and future generations of rural population, indigenous communities and afro-descendants. The Strategic Principles of the Program, attempt to **remove the barriers that oppress the people**, with an aim towards a **dignified and secure future**, raising the self-esteem and self-confidence of rural families through capitalization, the transformation of their products and the coordination of the internal and external markets. Through the guidelines and strategic actions, the ENDE-REDD+ connects to the PRORURAL Incluyente as a sectoral platform.

In economic terms, this means: i) increase production to improve food supply to the market; access and consumption of quality healthy food to eradicate hunger and malnutrition; ii) increase the value added of farm products, income and jobs for rural men and women; iii) the regeneration and sustainable use of natural resources; iv) the development of capabilities; and v) the association, solidarity and social cohesion of the rural villagers of both sexes, so they can guide their destiny in an autonomous, participative, socially inclusive and friendly way with the environment.

#### Institutional framework for the readiness and implementation of the ENDE-REDD+

In order to implement the National Human Development Plan (PNDH), the Producers Cabinet was formed, headed by the President of the Republic and the State institutions associated with the farming and forestry sector: 1. Nicaraguan Institute of Territorial Studies (INETER), 2. Ministry of the Environment and Natural Resources (MARENA), 3. Faming and Forestry Ministry (MAGFOR), 4. Nicaraguan Institute of Fishing and Agriculture (INPESCA), 5. National Forestry Institute (INAFOR), 6. Produzcamos Bank, 7. Nicaraguan Institute for Farming Technology (INTA), 8. Rural Development Institute (IDR), 9. Nicaraguan Institute for Cooperative Development (INFOCOOP), 10. Nicaraguan Enterprise for Basic Foods (ENABAS), 11. Ministry of Finance, Industry and Commerce (MIFIC), 12. Ministry of Health (MINSA), 13. Ministry of Transportation and Infrastructure (MTI) and 14. Ministry of Energy and Mines (MEM).

By high mandate, the Producers Cabinet guarantees food security and sovereignty, access and quality as a human right, with clean production technology, through the adequate use of water, soil and its nutrients, to defend and sustain our natural resources and confront climate change and its consequences. The forest sector strategy envisages increasing production, performance and sustainability, using forest and agricultural good practices<sup>24</sup>. The Implementation of the PNDH through the Producers Cabinet has evaluated previous experiences to determine the highest ranking authority

22

<sup>&</sup>lt;sup>24</sup> Agro-forestry, forest management, natural regeneration management, reforestation, optimal soil use, water and soil conservation work.

in the country for the decision process to guide the ENDE-REDD+ in an efficient manner. The political level of decision making for the ENDE-REDD emerges from here for its formulation, execution and assessment. The current time and political institutional context is the proper stage on which to fully develop the ENDE-REDD+.

Nicaragua has had significant advances in its organizational processes of ENDE-REDD+. It has gradually organized the readiness platform of basic conditions needed to formulate, dialog, consult and implement the ENDE-REDD+. Nicaragua sees the REDD+ mechanism as a great opportunity, and attempts to focus its efforts on fighting national deforestation and forest degradation, and to create a trans-sectoral mechanism that can identify multiple benefits and co-benefits of the forest. Independently form the UNFCCC negotiations and the existing REDD+ mechanisms, the GRUN along with the Nicaraguan people as a nation, are committed to develop strategies, plans and work processes in order to reduce the loss of forest cover in the country.

Three levels of work have been created in order to implement the ENDE-REDD+ and its sub-national outline. The first level will be formed by: i) the Ministry of the Environment and Natural Resources (MARENA); ii) the Faming and Forestry Ministry (MAGFOR); iii) the Nicaraguan Institute of Territorial Studies (INETER); iv) Treasury and Public Credit Ministry (MHCP); v) the National Forestry Institute (INAFOR); vi) the National Fund for Forest Development (FONADEFO); vii) the Ministry of Finance, Industry and Commerce (MIFIC); viii) the Associations of Nicaraguan Municipalities (AMUNIC); ix) a representative of the North Atlantic Autonomous Region Government (RAAN); x) a representative of the South Atlantic Autonomous Region Government (RAAS); xi) a representative of the indigenous territorial authorities of the Pacific Center; xii) two representatives of the Indigenous Territorial Governments of the RAAN; xiii) the Attorney General of the Environment (PGA); xiv) the Public Ministry; xv) the Nicaraguan Army; and xvi) the National Police.

Level II, formed by government officials for the technical units specialized in forest policies, climate change, technological research and innovation and information systems of MAGFOR, MARENA, INAFOR, INETER, SE-SINAPRED, AMUNIC, GRAAN, GRAAS, the Army and the Police. Along with the three representatives of the Indigenous Territorial Governments of the RAAN, a representative from the Indigenous Territories of the North Pacific Center, representatives of the ANACC, representatives of the Universities, representatives of the Producers Unions (UNAG), and a representative of CONAGAN<sup>25</sup>.

Level III is a more open authority for readiness and consultation convened by the government to inform and consider feedback on the topic from different key stakeholders .

In the constitutional framework, the public policies and laws of our country, we define the roles of the institutional members of the ENDE-REDD+, mentioned below:

- 1. Social audit and independent monitoring: Those that form organized civil society: Communities, Churches, Indigenous Peoples, Organizations, Associations, among others;
- 2. Municipal, regional and territorial governments;
- 3. The National Forestry Commission as an authority for policy dialog (Law 462);
- The National Cattle Farming Commission as an authority for policy dialog;
- 5. The National Agro-ecological or Organic Production Commission as an authority for policy dialog (Law 765);

<sup>&</sup>lt;sup>25</sup> In the accreditation process.

- 6. Writers and implementers of public policies, programs and strategies, formed by the Farming and Forestry Ministry (MAGFOR), Ministry of the Environment and Natural Resources (MARENA), Nicaraguan Institute of Territorial Studies (INETER), Ministry of Finance, Industry and Commerce (MIFIC), and the Treasury and Public Credit Ministry (MHCP);
- 7. The framework of the National Forestry Program (INAFOR), the main operator that will promote forest management, forest promotion and protection, participative forestry, communal forestry, area forestation and reforestation, regulation and control, industry restructuring to improve the value added and exploitation of forest products
- 8. The National Forest Development Fund (FONADEFO) will manage the constituted financial mechanism;
- 9. The institutions in charge of defending Nicaragua's forest ecosystem resources include MAGFOR, MARENA, INAFOR, the Attorney General of the Environment, the Attorney General, the Nicaraguan Army and the National Police that interact with the Nicaraguan Judiciary Powers which include the Courts, Appellate Courts and the Supreme Court (CSJ).
- **10.** Aside from these functions and those that are assigned to them by law, in the analysis of those involved a series of functions and important roles have been identified, in order to define the activities of each of the stakeholders, in accordance with the central objective of reducing deforestation and forest degradation in Nicaragua.

#### 4. Organization and Functioning of the ENDE-REDD+ Outline and the institutional structure

The consultation organization and the participative process related to the readiness process for the ENDE-REDD+ in Nicaragua is based, on the one hand, on the existing forest and rural development coordination structures, and on the other, the new or complimentary authorities specifically related to the ENDE-REDD+ Strategy.

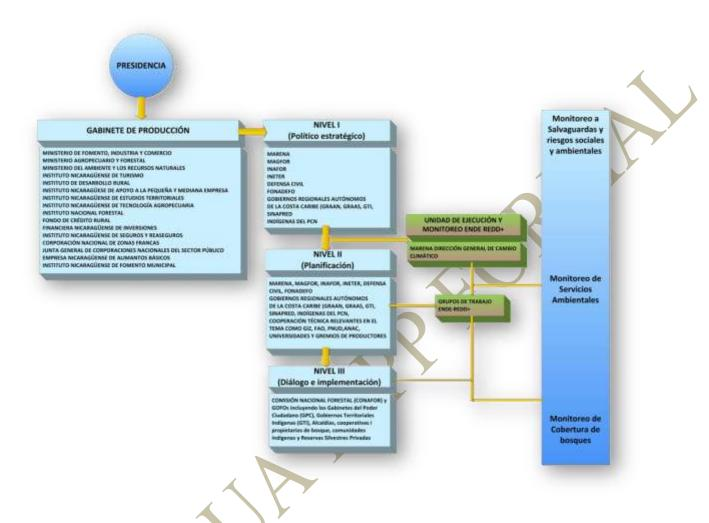


Figure 3. Functional Outline for the readiness phase of the ENDE REDD+

TABLE 2: Current and proposed specific functions and responsibilities of the working group members, in order to achieve the objectives of each component of the readiness phase.

Level	Authorities	Function Descriptions
1	MARENA, MAGFOR, INAFOR, INETER, CIVIL DEFENSE, SE- SINAPRED, representatives of the GTI, Network Representatives of the indigenous Peoples PCN, FONADEFO, AMUNIC, Regional Autonomous Governments of the Caribbean Coast (GRAAN, GRAAS).	MARENA focuses on the ENDE-REDD process, and along with MAGFOR, INETER, CIVIL DEFENS, FONADEFO, RAAN, RAAS and INAFOR, will make pertinent decisions to assist the readiness phase of the ENDE-REDD+, the process, conflict resolution and safeguard the political framework at its highest level. Level I must also coordinate and influence the activities and programs of the forestry, farming and as other relevant sectors.
2	ENDE-REDD Institutional technical platform formed by social and political specialists and operators of the MARENA, MAGFOR, INAFOR, INETER, DEFENSA CIVIL, FONADEFO, Autonomous Regional Governments	This platform will be the planning and technical agency specialized in ENDE-REDD+. In working groups, they must prepare the ToRs, technically review and evaluate the R-PP, monitor the ENDE-REDD strategy process and provide the pertinent Level 1 recommendations.

Level	Authorities	Function Descriptions
	of the Caribbean Coast (GRAN, GRAAS), relevant technical cooperation on the topic like GIZ, FAO, PNUD.	
3	GOFOs including the Citizen Participation Cabinets (GPC), Indigenous Territorial Government (GTI), the Mayor's Office, Forest coops and owners.	These are the implementation levels at the territorial level. According to section I, article 5 of Law 462 "Law on the conservation, promotion and sustainable development of the Forest Sector", CONAFOR is considered the consultation and coordination authority of the National Strategy to Reduce Deforestation and Forest Degradation. They will rely on the support of the territorial and national technical agency in the Governing Forest Committees (GOFO). The Citizen Power Cabinet (GPC), the Indigenous Territorial Governments (GTI), the indigenous communities and the forest owners, among others, will all be represented in the GOFO's.

The three levels of the ENDE-REDD+ platform previously described are incorporated into the forest sector social administration structure for participation and coordination, established by law in Nicaragua (Law 462 and regulations) or by administrative decisions. CONAFOR is the highest authority of forest coordination and is composed by the ministers of MAGFOR, MARENA, MIFIC, MHCP, the director of INAFOR, the coordinators of the autonomous governments of the RAAN and RAAS, the Nicaraguan Forest Camera and representatives of interested organizations such as the Association of Forest Engineers of Nicaragua, the associations of forest owners and environmental NGOs among others. In the ENDE REDD+ Process in the country, it will be the authority that reviews, approves and finally conveys to the Office of the President the political, strategies, administrative and financial decisions and proposals developed at the three levels of the platform and in the GTRE, to make them official and for final approval.

THE GTRE will be the participatory authority specifically dedicated to the ENDE-REDD+ relevant themes with a broader participation. This commission is in charge of preparing the political, technical, administrative and financial proposals related to the ENDE-REDD+ in a selective manner. The GTRE is composed of representatives from all three platform levels and will have two layers: (1) the Broad Group or Assembly which includes all the members of the GTRE and (2) the technical or territorial committees that will be created according to the topics of interest of the discussion (i.e. base line scenarios, MRV systems, incentive outlines, eligible ENDE-REDD+ measures, administrative and legislative implementation frameworks, social and environmental safeguards, specific challenges in the autonomous regions or indigenous communities, among others). All the institutions and people that can prove their interest or expertise in topics related to the management and conservation of forests, rural development and/or climate change in Nicaragua, can participate in the Assembly or Broader Group, in principle.

The GTRE will have a President elected by the assembly for a period of time to be defined in the Group's operational regulations. The President will chair the Group's meetings with the assistance of the Technical Secretariat of the ENDE-REDD+ Process (STRE). The other functions of the President will also be defined in the Group's operational regulations.

The Implementation Unit is assigned to MARENA and will be in charge of carrying out technical and administrative support of the process which will include coordination of meetings, workshops, studies

and all logistical processes. It will be in charge of coordinating all knowledge management and the flow of information about process, as well as of all communications. This unit will also have to procure, within the limits of the established budgetary framework, logistic and communication conditions that will allow participation of the key stakeholders to the process that live in remote areas of the country.

The Level 1 of the platform will call for the creation of the GTRE. This group will provide during its first sessions the operational regulations which will include the procedures of the committees discussions, the decision making process of the broad Group and of the committees and a conflict resolution mechanism. For the decision making process of the broad group, every attempt will be made to equally represent the interests of the main groups (i.e. national government, autonomous regional governments, forest owners, local and indigenous communities, and NGOs, among others. Technical cooperation and financial institutions will only be able to participate as observers and will not be allowed to participate in the decision making process.

The GTRE generates the fundamental proposals for the ENDE-REDD+ strategy and outline in the country and channels them through the Implementation Unit towards Level 1 of the platform and the CONAFOR. Any differences of opinions or topic propositions, where it was not possible to reach a consensus, will be clearly stated in the proposal. Differences will be addressed in a conflict resolution process based on the subsidiarity principle. This Producers Cabinet, along with the direction of the President of the Republic, will also contribute to minimize possible conflicts between State institutions. The SESA mechanism, will also be a determining instrument to resolve possible conflicts between other sector stakeholders.

Participants in the GTRE can also avail themselves of the forest coordination territorial authorities (regional, departmental, and municipal forest commissions, forest governance committees, GOFO's) and the coordination authorities of rural development planning (Producers Cabinet, rural sector GAPC's). This can take place through the participation of either the territorial commissions or committees or through the participation of their individual members in the GTRE.

To speed up the process, committees will work with initial proposals from outside technicians or consultants from the same public or private institutions that will participate in the GTRE process. The committees will discuss and decide on the content of the proposals until they arrive at an agreed upon version that will be presented in the Broad Group meetings (Assembly). The Broad Group meeting will decide on the acceptance of these proposals and their presentation to the Level 1 of the platform and CONAFOR.

The working draft of the GTRE and the schedule of activities of the committees, the GTRE meetings calendar, the territorial consultations, etc., will be established within the first months after the establishment of the GTRE. This group will convey, divulge and disclose the information, and involve the stakeholders in order to promote transparency, accountability, disclosure activities, and policy compliance of all the applicable safeguards.

#### 5. Sub-national Outline

The Autonomous Regions of the Caribbean represent 62.7% of the forests of Nicaragua. Over 50% of potential ENDE-REDD+ areas of the country are concentrated in these regions.

**TABLE 3. Forested Areas of the Autonomous Regions of the Caribbean** 

Department/	ENDE-REDD+ Potential				
Municipality	Low (ha)	Medium (ha)	High (ha)	Very High (ha)	Total
RAAS	146,616.88	771,322.34	854,169.79	913,658.33	2,685,767.33
RAAN	303,023.02	1,534,051.88	801,987.70	560,770.48	3,199,833.07
<b>General Total</b>	449,639.89	2,305,374.21	1,656,157.49	1,474,428.81	5,885,600.40

The constitutional mandate in Article 89 states that "The Atlantic Coast communities have the right to preserve and promote their cultural identity within national unity; endow themselves of their own forms of social organization and administration of local issues in accordance with their traditions. The State recognizes the Atlantic Coast's Communities communal land tenancy of property and equally recognizes their right to enjoy, use and exploit the water and forests of their communal land". Article 180 of the constitution guarantees the validity of communal forms of property to the indigenous peoples and ethnic communities of the Caribbean Coast of Nicaragua. Law 445 in Article 24 also states: "The State must recognize the rights of the indigenous and ethnic communities to the land that they traditionally occupy. Likewise it recognizes and guarantees that these lands cannot be alienated, embargoed or claimed". Article 25 also states: "In the contracts on the exploitation of natural resources of indigenous and ethnic communal land, the State will recognize ownership rights of the community of the land or territory where they live". Finally, Article 61 states that: "Land Rights of indigenous peoples are constitutional rights". Furthermore, Nicaragua is signatory to the United Nations Declaration of the Rights of Indigenous Peoples and Convention No. 169 of the ILO and as such, respects and contributed to its compliance.

The National Development Plan for the Caribbean Coast proposes an integral human development model, in harmony with the culture and the geography of the Caribbean, which includes all three regions, that will strengthen the cultural identity and an equitable increase of economic growth, via three axis: i) increase the economic wellbeing for the communities of the Caribbean coast, ii) contribute to the equitable, sustainable and harmonious economic transformation between human beings and nature; and iii) strengthen the autonomous institutions to guide human development.

Since 1987 Nicaragua has been transforming its public administration model where it specifically defines the Autonomous Regions and the Municipalities as administrative authorities of their territories. This model has been maintained since then and has lead to a strengthening of the municipal and regional autonomous regimes while carrying out their functions and specific and constitutional powers established by law.

With this in mind, the technical authorities of the autonomous regions have prepared an implementation proposal with a SUB-NATIONAL focus, within the ENDE-RED+ readiness phase, which is being negotiated in the REDD+ processes framework, conventions and international agreements, while taking into consideration the State's proposal on the necessary conditions required for the implementation readiness phase of the REDD+ process within the ENDE framework, which is being coordinated and directed by the Ministry of the Environment and Natural Resources (MARENA).

The RAAN<sup>26</sup> through the CCF-A<sup>27</sup>, as the coordination authority on the forest and environmental resources activities to be developed, has defined an agenda in which it intends to develop Regional proposals aimed at developing climate change activities, update the EDFOR-RAAN<sup>28</sup>, present proposals within the REDD+ framework and contribute to the ENDE, as well as define proposals such as the community foresting strategy and others relevant to the preservation and protection of natural resources and the environment.

This proposal summarizes legal and institutional components of the country, as well as the will of the State to coordinate efforts in order to achieve results during the implementation of the different policies and strategies of the country focused on reducing the effects of deforestation and forest degradation.

**The objective** of the sub-national outline is to create and strengthen institutional and inter-sectoral capabilities to reduce Deforestation and Forest Degradation in Autonomous and Indigenous Territories.

In order to implement the ENDE-REDD+ at a national level, it is necessary that the State, through its executive authority, develop workflows linked to the administrative processes at the governmental levels defined in Nicaragua.

The readiness phase of the ENDE-REDD+ strategy takes into account the different branches of government, taking into consideration the regional, municipal and territorial levels of governments in the Autonomous Regions; articulating the national institutional effort with the technical and governmental instances there established, which have been, over the past eight years, developing and working within the framework of the specified laws established for these zones with special systems, an articulated administration with the different levels.

The sub-national outline suggests an implementation process coordinated at the regional level (CRAAN-CRAAS) and specifically embedded in their technical authorities such as SERENAS, where an agency or a capable and strengthened technical unit would be created to develop and implement readiness activities within the ENDE-REDD+ process within the ENDE-REDD+ framework, aimed at topics such as: i) strengthening institutional and governance spaces (CCF-A), ii) the agricultural frontier, iii) protected areas, iv) territorial reorganization, v) GTI strengthening, vi) implementation of pilot activities to reduce deforestation and forest degradation and vii) the necessary control and follow-up to corroborate the strategy's effectiveness, as well as the social, environmental and indigenous communities safeguards. In Section 2.b. the guidelines and strategic activities for the ENDE-REDD+ are broadened.

The autonomous authorities propose that the strategy should include a specific axis for the autonomous regions, that will foresee the development of activities at the different governmental levels, strengthening institutional capabilities, sector and forest owners capabilities, preparing that level of critical mass in the four governmental levels, that allows for social involvement in the deforestation and degradation activities.

The implementation of the sub-national outline of the ENDE-REDD+ should have a shared process in the administration of identified resources, so that the strategy, in the regions, is attached to competent authorities, created in order to prepare the regions for decentralization and regionalization processes and effective administration of powers and functions. In this regard, the creation of SERENAS in both regions has contributed to the fact that the regions are now able to administer processes that have typically been carried out at a central level and that did not contribute to the strengthening of the autonomous authorities' powers in the decision making process.

<sup>27</sup> CCF-A: Forest and Environment Advisory Committee.

<sup>&</sup>lt;sup>26</sup> RAAN: North Atlantic Autonomous Region

<sup>&</sup>lt;sup>28</sup> EDFOR-RAAN: Forest Development Strategy of the RAAN.

The implementation at the sub-national level must be based on the powers and capabilities of the Regional Autonomous Councils and Governments, in order to structure the work to be done with the different levels of government, and strengthen and create capabilities within the Indigenous Territorial Governments, located in agricultural frontier zones and protected areas within their territories.

The internal implementation of the regions must not distort the condition and goals proposed by the country in the ENDE-REDD+ process, where we would all have responsibilities, quotas and goals to reach within the country's ENDE-REDD+ results framework.

The strategic goals of the sub-national outline need to correspond with the guidelines of the national strategy, although there will be certain strategic actions to adapt the guidelines for their implementation in the autonomous regions of the Caribbean.

The Forest and Environment Advisory Committee CCF-A will be the authority of forest governance, acts as a forum for dialog and consultation for the stakeholders of the forest and environment sector, which includes the participation of public institutions, Regional Councils and Governments, private enterprises, regional universities, non-governmental organizations, territorial leaders, community leaders, forest sector community businesses of the Autonomous North Atlantic Region (RAAN). This dialog forum has functioned as a multi-sectoral agency headed by the Natural Resources Commission of CRAAN and the Natural Resources Secretariat of GRAAN (SERENA), and as a forum for consensus and technical advice in the environmental forest sector, created by decree by the regional council of the RAAN in 2003. Since then, the CCF-A has actively functioned with a sub-structural monitoring and follow-up operation, with sector integration activities. Strengthening the CCF-A in matters of human resources, computer systems, media, equipment and implementation will substantially contribute to generate conditions and mechanism to reduce deforestation and environmental degradation.

The CCF-A as an advisory authority in the RAAN has achieved goals that contribute to the development of the sector, the most relevant of which includes, influence the shape of development policies of the North Caribbean Coast, the most notable of which are: i)defining the Forest Development Strategy - RAAN. (EDFOR RAAN 2003),ii) the Resolution by the Regional Parliament on the RAAN forest sector organization, iii) the Creation of a community forestry component strategy for the EDFOR, iv) the establishment of a communal forestry model as a key focus of forest management by the indigenous communities of the RAAN, v) the program and project management after Hurricane Felix, vi) procedural agreements and planning in the RAAN forest sector, vii) the development of a RAAN climate change strategy, viii) the RAAN forest management plan

The ownership problem, the organization of titled territories and the need to strengthen the incipient territorial governments, have been combined to become one of the strategic factors that will be strengthened in order to reduce degradation of forests on indigenous territories.

In order for the communal and territorial governments to be strengthened, they must be considered as the official, unique and united counterparts in any type of political relationship.

The principles that guide the government and the administration of the indigenous territories are democracy, autonomy, multi-ethnicity, multiculturalism, self determination, solidarity, equality, respect the memory of our ancestors, no religious discrimination, territorial development, unity and constant communication between the communities.

The indigenous communities in the RAAN integrate intercommunal territories cemented in the historic alliances between communities. They are governed in accordance with their own traditions and customs and based on their self determination.

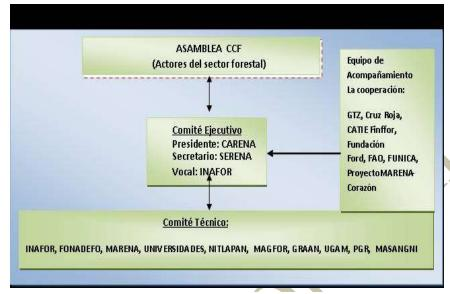


Figura 4. Structure of the Forest Advisory Committee of the RANN

#### 6.- Activities required to strengthen the existing coordination agencies and mechanisms.

The specific activities to complete the institutional arrangements and strengthen the institutions and working bodies in the ENDE-REDD+ framework, are presented in section 2.b, particularly in the guidelines: Strengthen the institutional capabilities and the governing forestry structures (national, regional, municipal and indigenous territories)

Four areas or needs have been identified in order to complete component 1a. At the end of this section the budget is presented.

#### Management of the Execution Unit of ENDE REDD+

This small team will be in charge of coordinating and assisting the national and sub-national ENDE-REDD+ readiness process (R-PP) and therefore support the formation of the ENDE.

The amounts include meetings (regional, community and territorial) and the copying and distribution costs of the technical, sectoral and inter-institutional meetings. They also include activity expenses for the preparation of advance reports, event and agreement records, among others.

#### 2. Working Group Contracts.

In order to properly monitor the activities it will be necessary to hire minimum personnel (2 people) to tend to the process, one person will have administrative responsibilities and the other will support the communication and dissemination processes. Section 1c. addresses payments to the executive unit or secretariat of the ENDE-REDD+.

- 3. Management of the working levels I, II and III, and strengthening of the capabilities and performance of the actors relevant to the strategy. The functions of each of the members of the working levels will be defined in detail in these regulations.
  - 4. Establish a claims and compensation mechanism that will be operational in the early implementation phase of the R-PP Programmed en 2.b, guideline 1.

#### 5. Sub-National Outline.

Feasibility study for the implementation of the sub-national outline, and participation of the Indigenous Territories Governments in the ENDE REDD+ outline. This study is budgeted in section 2.b

**TABLE 4: National Management Arrangements Activities and Budget Summary of Readiness 1a** 

		Estimated Cost (in thousands of US\$)			US\$)	
Main Activity	Sub. Activity	2012	2013	2014	2015	Total
	Meeting coordination and assistance (for example, GT actors					
REDD Working	travel)	\$10	\$20	\$20	\$20	\$70
	Report dissemination	\$10	\$10	\$10	\$10	\$40
	Equipment and materials	\$20	\$5	\$5	\$5	\$35
Management	Transportation	\$30	\$6	\$6	\$6	\$48
Working Group Contracts.	Working Group Honoraria	\$50	\$150	\$150	\$150	\$500
Sub-National Outline.	Operations	\$20	\$40	\$40	\$40	\$140
Total		\$140	\$231	\$231	\$231	\$833
National Government						\$0
FCPF		\$60	\$60	\$60	\$20	\$200
UN-REDD Program (if applicable)			7			
Another Development Ally 1 (name)						
Another Development Ally 2 (name)						
Another Developme	\$80	\$171	\$171	\$211	\$633	

#### 1b. Information Sharing and Early Dialogue with Key Stakeholder Groups

#### [Keep this box in your R-PP submission]

Standard 1b the R-PP text needs to meet for this component: Information Sharing and Early Dialogue with Key Stakeholder Groups:

The R-PP presents evidence of the government having undertaken an exercise to identify key stakeholders for REDD-plus, and commenced a credible national-scale information sharing and awareness raising campaign for key relevant stakeholders. The campaign's major objective is to establish an early dialogue on the REDD-plus concept and R-PP development process that sets the stage for the later consultation process during the implementation of the R-PP work plan. This effort needs to reach out, to the extent feasible at this stage, to networks and representatives of forest-dependent indigenous peoples and other forest dwellers and forest dependent communities, both at the national and sub-national level. The R-PP contains evidence that a reasonably broad range of key stakeholders has been identified, voices of vulnerable groups are beginning to be heard, and that a reasonable amount of time and effort has been invested to raise general awareness of the basic concepts and process of REDD-plus including the SESA.

#### Please provide the following information:

- Pre-consultation activities to date and additional activities planned under this component, to contribute to the development of the R-PP in less than five pages
- Provide a brief summary activity and budget and funding in Table 1b (detailed budget data and funding table go in Component 5);
- If necessary, attach a work program or draft input to ToR for activities to be undertaken in Annex 1b.

#### Add your description here:

#### Exchange of Information and Initial Dialog with Key Groups of Stakeholders

#### 1.- Levels of Participation and Cooperation

Defining the key stakeholders and necessary institutional arrangements, including the roles, functions at the different decision making levels, will assist the dialog and participation processes, in order to achieve the social constructs of the ENDE-REDD+ strategy. To achieve this social construct, work will be focused on awareness, concept application, valuing perceptions, persuasion, gather and adapt participants expectations in the ENDE-REDD+ approach. This process will be facilitated following the roles and functions assigned or desired by each of the key stakeholders. Furthermore, we hope to create conditions and if possible agreements with key stakeholders to assist the execution of the ENDE-REDD+.

Nine groups of stakeholders have been identified, that due to their mandate and interests, must participate and contribute in the creation of the strategy during the readiness phase: i) Governmental Actors at their different levels, Forest and agro-forest communities, iii) Private platform of forest owners, iv) Agricultural production sector, v) Informal and Illegal commerce and land sector, v) Academic Sector, vi) NGOs, represented by ANACC (60 organizations), vii) External Cooperation, viii) Media ix) Military and national security institutions.

In this map of stakeholders, priority in the dialog process, will be oriented towards empowering forest and agro-forest communities, territorial Governments and indigenous communities' authorities, peasants who own forests, private organizations owners of forests and their allied organizations, in the interest of reducing deforestation and forest degradation. Likewise, a guided persuasive dialog will be carried out with production sectors, that will be able to align themselves with the interests of the ENDE REDD+ strategy, for example, the cattle ranchers sector.

Early identification of the largest number of stakeholders, will assist the participative formation process of the ENDE REDD+ form the beginning. Through workshops it will be possible to develop a broad dialog process, as well as, comply with the requirements of the Carbon Fund and of World Bank, in the formulation of the RPP, the readiness phase of the strategy and the Environmental and Social Strategic Analysis (known as SESA in English).

The Key Stakeholders Map will be completed during the readiness phase of the ENDE REDD+, as well as identify more clearly the direct and indirect impact form the topics of the strategy, that can be anticipated and this way define and structure the best forms of participation in the preparation and execution phase . Eventual new stakeholders that can be integrated are the senior citizen councils, local women's organizations, churches, teachers and non-governmental organizations, aside from those already identified.

The different identification mechanisms and characteristics of the stakeholders have not been standard, they have been very diverse, from those having a historical relationship or a legal mandate with environmental issues, to stakeholders that have been recently identified at the territorial level, in the early dialog workshop processes. The ENDE-REDD+ preparation phase will attempt to define operative strategies better suited to achieve the objectives of the strategy.

This stakeholders map is will be used to identify their main functions, interests and levels of participation in the ENDE REDD+ readiness phase.

TABLE 5: Map of Stakeholders for the readiness phase of the ENDE REDD+

Stakeholders Group	Actors	Mandate/Interests	Roles and Functions for the readiness phase of the ENDE REDD+
Governmental	National	Named and headed by the	Monitor the results of the readiness
Entities	Government.	President of the Republic and	phase of the strategy through Level 1.
	MAGFOR,	formed by the State institutions	
	MARENA,	linked to agriculture and forest	
	INAFOR, INTA,	sector development	
	Regional	Enforce the mandate of the	Sub-national outline for ENDE-REDD+
	Governments	Regional Government (Law 28	implementation budget, including the
	GRAAN –	and 445). Channel and develop	dialog and consultation process with
	GRAAS	resources that benefit the ethnic	indigenous territories. Facilitate areas
		communities and indigenous	of inter-institutional coordination
		peoples of the Caribbean Coast.	(CCFA) for the management of
		Safeguard the rationed use of the	implementation mechanisms of the
		regions RRNN.	ENDE.
	Municipal	Legal Mandate (Law 40)	Participate in the readiness phase of
	Governments	Promote municipal development.	the ENDE. Recognizes and accepts the
	(Represented	Respond to the demands of the	ENDE as a management tool for the
	by AMUNIC)	people of the municipality.	conservation and rehabilitation of
		Facilitate management processes	forests in the municipality and

Stakeholders Group	Actors	Mandate/Interests	Roles and Functions for the readiness phase of the ENDE REDD+
		of the Municipality.	integrates it into the Environment and Development Municipal Plans.
	Indigenous Territorial Governments	Manage and control their territories natural resources, protected by Law 445. UN Declaration 169 and the ILO convention. Claim a leading role in the governments plan an in the administration of RN.	Is a part of the three levels (I, II y III) and of the readiness phase of the ENDE.  They are fundamental for the readiness phase of the ENDE, because they represent the forest owners communities. It is necessary to widen their participation in the readiness and implementation processes of the ENDE.  It is necessary to strengthen the internal organization of the traditional and territorial authorities.  Create and strengthen human capabilities to implement the ENDE.
Agro-forest Communities	Indigenous communities of the Caribbean and of the North Pacific Center  Peasant Population  Women's Associations of Indigenous Territories	They own most of the existing forests in the country. UN Declaration 169 and the ILO convention. Improve the social conditions of the communities.	They Actively participate in the social construct of the ENDE, during its readiness phase. They should be allowed to manage complaints and reports in the readiness phase of the ENDE.
Private Platform of Forest Owners	Private Reserves Network	Promote the development of the private reserves with a business focus.	They have participated in RPP dialog workshops and their approach has been considered in this version and will be incorporated in the readiness phase of the ENDE.
	Businesses, Forest Owners and Plantations Forest	Carry out business in the rural and environmental sector	Direct private investment down the lines of the ENDE strategies.
Farm Production	UNAG	Strengthen Farmers and Cattle Ranchers' unions.	Participation in the readiness phase of the ENDE REDD+, and the process to
Sector	Cattle Ranchers	Support small and medium producers with integral productive programs and	develop awareness of the forest environmental problems. Organize and strengthen agricultural
	Coffee Producers	projects. Improve the standard of living of	producers in the ENDE areas. Carry out manufacturing experience
	Farmer to	the families and adoption of agro-ecological technologies.	exchanges between promoters of the PCaC with community leaders .

Stakeholders Group	Actors	Mandate/Interests	Roles and Functions for the readiness phase of the ENDE REDD+	
	Farmer Program (PCaC)			
Informal and Illegal Sector	Illegal Timber Merchants	Extract the largest quantity of wooden resources; their impact is in detriment of the conservation of forest resources.	Invite them to participate in building the readiness phase of the ENDE REDD+. Prepare registries of the infractions	
	Speculators y Landowners	Amass the largest extension of land possible.	and their impact on the forest.  Apply the legal framework rigorously.	
	Settlers and invaders of Indigenous land	Seize land no longer under owners' control.	Exert more control and authority over the wood value chains, cattle and basic grains.  Intervene with the ecological battalion to avoid land invasions.	
Academic Sector	UNA, UNI, URACCAN BICU, others	Provide knowledge and experience in technological research and innovation for mitigation and adaptation to climate change.  Student academic training	Actively participate in the readiness phase of the ENDE REDD+, methodological support aimed at technological research and innovation programs and/or project knowledge management, biodiversity resources monitoring in priority ENDE areas. It is necessary to strengthen the education of human resources to improve the effectiveness of the ENDE.	
NGO, represented by ANACC (60 organizations)	C. Humboldt, CADPI, MASAGNI, Christian Medical Action, FUNDENIC, Fundación del Rio, ALISTAR, IPADE, others	Administrate and channel external cooperation resources to execute social and community health projects in consultation with and with authorization from the communities, in a transparent and legitimate way with their direct involvement in every phase of the project, which includes decision making power in the management of financial resources.	Support and integration in processes and actions within the ENDE framework. Participation and involvement in coordination processes of ENDE activities. Involvement in direct implementation ENDE activities according to its objectives. Contribute to the ENDE monitoring systems.	
External Cooperation	United Nations Agencies, European Union, GIZ, FAO, Cooperation Bilateral.	Administer and channel cooperation resources towards reducing deforestation and forest degradation. Promote ENDE within the cooperation.	Administer external resources to support the ENDE implementation. Regulate and monitor projects with external cooperation funds insist on the creation of legal instruments. The cooperation projects must adjust to the ENDE guidelines.	

Stakeholders Group	Actors	Mandate/Interests	Roles and Functions for the readiness phase of the ENDE REDD+
Media	Written, Radio, Others	Inform the citizens. Promote discussions about environmental protection. Help monitor environmental and social issues.	Promote and disseminate the implementation of the ENDE Strategy. Report and follow up on crimes and non-compliance of environmental laws within the RBB.  Keep the media informed of the ENDE Strategy activities of the Produces Cabinet.
Military and national security institutions	Police	Safeguard order and public safety. Protect ans support the actions of State institutions. Investigate crimes against the environment.	Assist the consultation process and reporting of forest environment crimes. Support the organization process of the indigenous territories Support surveillance and control in ENDE priority areas.  Provide protection and security to the physical integrity of public officers that are carrying out their functions in difficult and insecure territories.
	Nicaraguan Army	Safeguard the defense and sovereignty of the national territory. Support the protection of the natural and cultural patrimony of Nicaragua. Support the fight against illegal activities.	Integrate within the ENDE readiness and implementation process. Establish Check Points in conjunction with the MARENA, INAFOR and PN, Regional Governments and GTI. Implement surveillance and control activities by the Ecological Battalion in priority forest areas. Exert pressure on offenders of the environmental and forest laws in force. Carry out identification, prevention and crime fighting patrols in priority forest areas. Support law compliance and enforcement in cases of land invasion, including TI. Provide security to the physical integrity of officers that are carrying out their functions in difficult and insecure territories.

This preliminary stakeholders list will serve as a base to invite the different organizations and institutions involved in dialog, consultation, training and knowledge management activities, among others, that will be developed during the readiness phase of the strategy. Likewise, it will be useful to guide a balanced participation of vulnerable groups, particularly women, in the different proposed activities.

In this list we will identify and define the interests of those stakeholders that must be consulted, paying special attention to the communities that depend on the forests, to indigenous populations, and to marginalized rural communities.

For some stakeholders platforms, such as ONGs, the media, academic institutions and the production sector, it is important that in this ENDE-REDD+ readiness phase, the representation mechanisms be defined, in order for them to witness how they will be represented in the work process, be it as a network or individually.

During the dialog and consultation process, for each workshop, MARENA will prepare a matrix that will reflect the different topics discussed and the input obtained from the different participants, highlighting the participation and inputs for their subsequent verification in the proposed strategy. This matrix will be later shared with all the participants and will become part of a broader communication strategy, during the readiness phase of the ENDE-REDD+. The matrix must also show how these contributions were taken into account.

### 2. Dialog Process

The dialog is being held at different levels, Governmental entities and in different territories of the country. In this context and through the work carried out by MARENA, we have made advances in the communication flow management and cordial relations with the indigenous communities. This is witnessed in several ways, among them, the BOSAWAS reserve management plan update, accepted by the GTI. The creation of methodological and monitoring tools used by the indigenous leaders advances, but the dialog and participative consultation continue. There are stakeholders who promote dialog, while others it is necessary to force the dialog with others.

Essential elements of the sub-national outline have been proposed in the advanced dialog framework between the National Government and the Regional and Indigenous Territories Governments; Workshops were also carried out to present this outline to the regional representatives with the participation of key stakeholders from all three levels of this readiness phase of the ENDE-REDD+, including not only national and regional institutions, but local NGOs, cooperation agencies (GIZ) and GTI representatives, as well as other interest groups. As a result of the dialog, a series of strengths and weaknesses have been identified, that will be an important starting point to design the strategy.

Recently a dialog took place with 7 indigenous territories, legitimate owners of the forest areas of the main reservation of the country, through 12 workshops, many of which took place in their own territories. Despite these dialogs, the level of knowledge of the indigenous community authorities about the REDD is very limited, therefore it is necessary to deepen their knowledge form a conceptual point of view, in the institutional arrangements in which they are participating and the potential benefits to them under this ENDE-REDD+ initiative.

As for the institutional arrangements, the existing arrangements with the Autonomous Regions will be used based on the institutional legal instruments of Law 28<sup>29</sup>, Law 445<sup>30</sup>, among others mentioned below: 1) Communal Assembly, meeting of community members, gathered to make decisions on

<sup>&</sup>lt;sup>29</sup> LAW No. 28 "AUTONOMY STATUTE OF THE ATLANTIC COAST REGIONS OF NICARAGUA" DECREE A.N. № 3584 of 2003, and it regulations.

http://legislacion.asamblea.gob.ni/Normaweb.nsf/%28\$All%29/878312CA9631B9F60625723400675DDB?OpenDocumenthttp://legislacion.asamblea.gob.ni/Normaweb.nsf/%28\$All%29/878312CA9631B9F60625723400675DDB?OpenDocument

Law No. 445 COMMUNAL PROPERTY SYSTEM LAW OF THE INDIGENOUS PEOPLES AND ETHNIC COMMUNITIES OF THE AUTONOMOUS REGIONS OF THE ATLANTIC COAST OF NICARAGUA AND OF THE BOCAY,COCO, INDIO AND MAIZ RIVERS. http://www.manfut.org/RAAN/ley445.html

community interest issues, according to their customs and traditions; 2) Territorial Assembly, meeting of the traditional communal authorities that form a territorial unit, gathered to make decisions on territorial issues, 3) others stipulated by the Autonomous Regions.

For the Caribbean Coast (RAAN and RAAS) focus groups were assigned<sup>31</sup>, both of whom will serve as technical advisors, to adapt the proposals and activities to the region and to the indigenous communities, as well as act as liaisons and spokesmen of the group of Caribbean authorities within the ENDE-REDD+ platform.

**RAAN Focus Group:** Is the National Resources Commission (RRNN) of the Autonomous Regional Council of the North Atlantic (CRAAN), and the secretariat of the RRNN of the Autonomous Regional Government of the North Atlantic GRAAN (SERENA-RAAN).

**RAAS Focus Group**: Is the RRNN Secretariat of the Autonomous Regional Government of the South Atlantic (GRAAS) denominated (SERENA-RAAS).

The authorities of the autonomous regions of the Caribbean and of the Governments of the indigenous territories have been informed and have participated in the process to define this RPP through local workshops, ensuring their participation in the ENDE decision making levels (I, II y III). Likewise they have made strong statements about their perspective and their expectations<sup>32</sup>. They have also defined how to follow up on the results obtained, in other forms of dialog or consultation that will allow the information to flow to and from the indigenous communities.

For the other regions of the country the participation forum should be widened so that everything related to the ENDE/R-PP can be presented and discussed in an assertive way. Some of these means could be: ONG Associations, Universities, municipal associations, coops, Association of forest owners, among others.

Also, it is suggested that during dialog and consultations, discussions and decision making, the gender focus and the climate change risk be taken into consideration in a transversal way in the readiness and strategy development phase of the ENDE-REDD+.

The R-PP formulating executive team has had several consultative and technical meetings that have provided input for this new version of the R-PP. It is important to point out that thanks to the financial and technical support of the German Collaboration for Development (GIZ) we have been able to begin the construction of the preparatory plan or RPP as well as its improvements.

Nevertheless, the Government, aware that this effort in not enough and that it is necessary to make decisions from the local level to the national level within the ENDE-REDD+ national strategy guidelines, will not be able to produce a conclusive document on the steps that Nicaragua must implement in order to confront the current challenges of deforestation and forest degradation. This new version of the RPP will serve as a guide of the fundamental topics that must be address during the dissemination, consultation and design of the ENDE in the country.

Some of the events that MARENA has carried out at a national level under the ENDE-REDD+ creation framework are described next.

2.

<sup>&</sup>lt;sup>31</sup> Workshop Report: Basic Training and pre-consultation of the National Strategy to Reduce Deforestation and Forest Degradation, 22 and 23 of November, 2010. 14 p.

<sup>&</sup>lt;sup>32</sup> More details in the early dialog workshops, part of the RPP process.

TABLE 6: Events carried out at a national level within the readiness framework of the ENDE REDD+

Date	Meeting	Objectives	Main Actors	Main challenges/comments
May 2010	Initial standards	Define roles y functions de los of	State institution	It is necessary to have at least three
Way 2010	of the REDD process in Nicaragua	the different consultation and coordination levels for the RPP.  -Broaden the participation	representatives (INETER, MARENA, INAFOR, MAGFOR), Regional Government	levels of participation during the design of the ENDE Strategy (Political level, Technical level and popular
	Micaragua	methodology in the readiness phase, and the official and updated information requirements for the creation of the RPP.	representatives (GRAAN, GRAAS), NGO representatives() and German Technical Collaboration (GIZ).	consultation level).  The challenge will be to be able to coordinate the different approaches and proposals to achieve an agreed upon ENDE in the territories.
16-18 of June. 2010	The World Bank's technical mission	Evaluate the technical and fiduciary conditions to initiate the donation of \$200,000 for the REDD preparatory phase in Nicaragua.	Central WB Team, national WB team, "Proyecto Corazón", Senior Directorate of MARENA e INAFOR, and the Forest Advisory Committee (CCF-A).	This donation will help improve the RPP proposal and socialization at a national level. This donation is not yet available, which is why Nicaragua must seek additional funding to initiate the readiness process of the RPP.
July 2010	Official start of the RPP preparation	-Present the progress of the ENDE process at a national levelFormalize the R-PP preparation, foundation document for the ENDEPresent the formulating team of the ENDE/ R-PP.	State institution representatives (INETER, MARENA, INAFOR, MAGFOR), Regional Government representatives (GRAAN, GRAAS), SERENA, NGO representatives(CADPI) and German Technical Collaboration (GIZ).	The R-PP document must take into account the national reality and that of the Autonomous Regions, and at the same time comply with the technical requirements of the template (format) of the FCPF.  At the moment we count on a minimum budget provided by GIZ to start this phase, which is one of the limitations to opening the dialog space in the RPP preparation at a national level.
17-19 of Nov. 2010	The World Bank's technical mission	Support the formulation of the Readiness Proposal Plan for REDD en Nicaragua.	Central WB Team, national WB team, RPP formulation team, Senior Directorate of MARENA e INAFOR, and the Forest Advisory Committee (CCF-A).	
22-23 of Nov. 2010	Basic training and pre- consultation on the draft document RPP (version 1)	Instruct the participants on the terminology used in topics of emissions reduction due to deforestation and degradation (REDD+). Introduce the members of the ENDE national platform, that are duly knowledgeable about the relationship between forests and climate change, as well as the basic REDD+ terminology and related policy and strategy formulation. Carry out an RPP pre-consultation to improve the document and the consultation process definition as a next step.	State institution representatives (MARENA, INAFOR), Regional Government representatives (CCF-A, GTI, CRAAN, GRAAS), Non-Governmental Organization representatives (FUNDENIC, NITLAPAN-UCA, URRACAN-IREMADES) and German Technical Collaboration (GIZ).	-Design a participation, dissemination and consultation plan with the local stakeholders at a national levelReinforce the support of this process by the regional Government of the RAAN and RASSA key matter to plan will be the participation of all the forest owner indigenous communitiesA limiting factor is that the funds to carry out consultation at the three levels of the ENDE platform (political, technical and popular or civil society) are not yet available.
11/30/2010	Dialog between the RPP formulating team and SINIA-	-Introduce the REDD mechanism and report on the RPP preparation progressReview the equipment needs	SINIA technical equipment and RPP formulation team members.	- SINIA can support the initiative to formulate the REDD national monitoring systemSINIA can support the variable and

Date	Meeting	Objectives	Main Actors	Main challenges/comments
	MARENA	necessary, coordinate with territorial nodes, as well as training and education nodes required during the REDD implementation phase in the country.		methodology standardization workshops (with a focus on environmental and forest indicators)During the consultation process it is important to do it through the network of institutions associated with SINIA.
12/09/2010	Presentation of the REDD+ multi-criteria model at a national level.	-Review the criteria used and the model deviationsReview the necessary information to complete the analysis.	Members of the SINIA technical team, INAFOR (forest protection member) and members of the RPP formulating team.	-It is suggested to take into account other protected areas of the country within the indigenous communities (i.e. Mozonte) -SINIA will provide the missing information in order to complete the analysis or reference sources of the RPP.
January 2011	RPP review version 2	-Institutional review of the RPP version 2 to guarantee it will be formally sent to the FCPF of the WB.	Members of the General Management on Climate Change of MARENA and member of the RPP formulating team.	-In the following version more attention should be given to the effects of forest and agricultural firesThe ENDE should be more closely linked to the topics of adaptation and climate risks.
February 25 2011	Meeting with part of the RPP formulating team	- Review the Annual Operational Plan of the REDD CCAD-GIZ project and its relationship with the current RPPPrioritize activities for 2011 and define the budgets.	Part of the RPP formulating team, representatives of the GIZ-Nicaragua, and a representative of the REDD CCAD-GIZ program.	-The activities suggested in the RPP should be reviewed as well as the 2011 Annual Operational Plan (POA) activities, to avoid duplication, both frameworks should be linked and the sources of financing should be adequately separated.

TABLE 7: Events carried out at a national level within the Readiness Framework of the ENDE REDD+ in 2012

Date	Objective	Participants	Actors	Results	Agreements
13, 14	Present the national	10 women, 30	Institutional	Identify the	Present the Report
April	experience with the forest	men	representative,	methodology for	Socialization workshop
2012	deforestation rate		technicians,	calculating	materials
	calculations and		specialists,	deforestation rates,	Report review and
	methodologies.		university	mapping of	adjustments
	Summarize and make		representatives,	specialists,	Executive summary
	recommendations on a		NGO (ANACC)	information gap	presentation to level 1
	unique system for			identification and	Working session to
	deforestation calculations.			pertinent activities	update the National POA
	Review institutional			to fill the gaps.	with the action plan
	capabilities to monitor forests				Presentation of the POA
	and land use changes.				with its established
	Analyze the existing national				execution mechanisms
	information, gaps and needs				
	for a multi-level, multi-				
	purpose forest monitoring				
	system in the current national				
	circumstances.				
15	Rapidly analize the causes of	10 women, 30	Institutional	Identification and	Bing to the table the

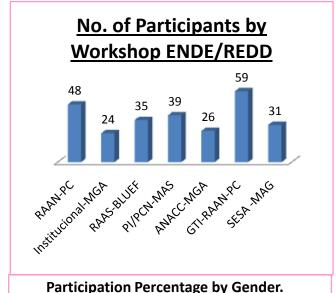
Date	Objective	Participants	Actors	Results	Agreements
April 2012	deforestation and forest degradation and establish a hierarchy matrix and a preliminary proposal of solutions.	men	representative, technicians, specialists, university representatives, NGO (ANACC)	classification of the direct and underlying causes of deforestation and forest degradation.	ENDE topic at PRORURAL to coordinate the country's efforts. Bring ENDE to the Regional Councils of the Autonomous Regions. Coordinate ENDE with the Caribbean Coast Development strategy. Foresee RPP approval or rejection scenarios.
4/17/2 012	Socialize inputs for the ENDE readiness through dialog and the ENDE sub-national outline.	13 women 35 men	Municipal Government, Regional Government, Indigenous Territory Government, National NGO, Indigenous NGO, International, NGO University/Acade mia, Private Sector, others.	Initiate the dialog and technical coordination process between the Autonomous Region of the North Atlantic and the national platform.	Continue the readiness process of the subnational outline with a focus on Indigenous Territorial Governments and carry out ENDE consultations with the GTI, CRAAN, and Municipal Councils.
4/19/2 012	Socialize inputs for the ENDE readiness through dialog for the review and adjustments of the version 5 of the National Strategy of Avoided Deforestation / R –PPA document.	9 women 15 men	Regional Government, Indigenous NGO, International, NGO Environmental NGO, University/Acade mia, Private Sector, others.	Establish the coordination and integration of key stakeholders in the review and adjustments process of the 5th version of ENDE and sub-national outline.	Implement the CONSULTATION AND EARLY DIALOG PROGRAM OF THE ENDE STRATEGY. The Alto Wanky Bocay GTI can participate in the Masaya workshop on the 18th of May.
4/25/2 012	Socialize inputs for the ENDE readiness through dialog for the review and adjustments of the version 5 of the National Strategy of Avoided Deforestation / R-PP	14 women 21 men	Municipal Government, Regional Government, Indigenous Territory Government, Environmental NGO, University/Acade mia.	Establish the coordination and integration of the RAAS with regional authorities in the readiness phase of ENDE and the subnational outline.	Continue the readiness process of the sub- national outline with a focus on Indigenous Territorial Governments and carry out ENDE consultations with the GTI, CRAAS, and Municipal Councils.
5/17/2 012	Socialize inputs for the ENDE readiness through dialog for the review and adjustments of the version 5 of the	10 women 29 men	Indigenous Territorial Government National NGO,	Initiate the consultation process with the indigenous peoples	Integrate representatives of the PCN indigenous peoples in Level I and II of ENDE,

Date	Objective	Participants	Actors	Results	Agreements
	National Strategy of Avoided Deforestation / R –PPA document.		Indigenous NGO,	of the Center North Pacific (PCN) for the ENDE readiness according to convention 169.	according to the agreement: One representative of each territory (Chorotegas, Dirigen, Masaya, Nicarao y Adiact-Agateite) for Level I and the same for Level II.
5/18/2 012	Socialize inputs for the ENDE readiness through dialog for the review and adjustments of the version 5 of the National Strategy of Avoided Deforestation / R –PPA document.	10 women 16 men	Municipal Government, Regional Government, Indigenous Territory Government, National NGO, Indigenous NGO, International, NGO Environmental NGO, Universidad/Acad emia, Private Sector	Establish the coordination and integration of key stakeholders in the review and adjustments process of the 5th version of ENDE and the subnational outline.	Implement the CONSULTATION AND EARLY DIALOG PROGRAM OF THE ENDE STRATEGY.
23-24 /05/12	Initial dialog with the Indigenous Territorial Governments to build in a participative way the Nicaraguan forest and climate change proposal.	13 women 35 men	Municipal Government, Regional Government, Indigenous Territory Government, International, NGO University/Acade mia, Private Sector, others.	Initiate the consultation process with the indigenous peoples (GTI) of the (RAAN) for the ENDE readiness according to convention 169.	Integrate representatives of the PCN indigenous peoples in Level I and II of ENDE, according to the agreement: A representative for each territory (Waspam, Puerto Cabezas, Triángulo Minero) for Level I as well as for Level II. Integrate the representatives of the PCN indigenous Peoples in Level I y II of the ENDE, according to the agreement: One representative for each territory (Waspam, Puerto Cabezas, Triángulo Minero) for Level I and Level II.
5/25/2 012	Increase the capabilities of the key stakeholders of the Social and Environmental Strategy Assessment (SESA), to support the ENDE/REDD+	11 women 20 men	Municipal Government, Regional Government, Indigenous	•Contextualize the public aspects de ENDE/REDD+. • Input generated for the R-PP in	Implement the CONSULTATION AND EARLY DIALOG PROGRAM OF SESA in the ENDE STRATEGY or

Date	Objective	Participants	Actors	Results	Agreements
	readiness phase.		Territory	component 2d.	Critical Route to 2015.
			Government,	<ul> <li>Socialized SESA</li> </ul>	
			National NGO,	methodological	
			Indigenous NGO,	process	
			International,		
			NGO		
			Environmental		
			NGO,		
			Universidad/Acad		
			emia, Private		
			Sector		<b>Y</b>
5/28/2	Carry out the return and	2 women	Municipal	The participants	The formulation team
012	validation of results obtained	25 men	Government,	have been	counts on the
	during the early dialog		Regional	informed about the	contributions and
	workshops , with		Government,	reach of each one	recommendations made
	representatives of the main		Indigenous	of the topics in the	by the workshop
	stakeholders and sectors		Territory	ENDE R-PP	participants to be
	linked to the preliminary		Government,	proposal.	integrated into the ENDE
	readiness proposal of the		National NGO,		R-PP document, which
	National Strategy to Reduce		Indigenous NGO,		will be presented to the
	Deforestation and Forest		International,		FCPF.
	Degradation in Nicaragua		NGO		
	(ENDE) "ENDE R-PP"		Environmental		
			NGO,		
			University/Acade		
			mia, Private		
			Sector, others.		

It is important to point out that many other initiatives exist on ENDE-REDD+ topics in the country, like courses, fora, symposia, sectoral dialogs, among others, where the challenges, threats and opportunities that Nicaragua and its public and private organizations will have to face in order to create an adequate ENDE-REDD+ readiness plan, and overall the role that the country's rural and indigenous communities will play in this process. These public activities on ENDE-REDD+ have mainly been organized by non-governmental authorities.

It is important to mention that the National Government as well as the non-governmental organization have had to date a common concern over what options should be followed to avoid the possible negative impact the implementation of ENDE-REDD+ measures may have at a local, territorial, regional and national level. This common concern is an opportunity to find synergies and key partners in the ENDE-REDD+ preparatory phase (RPP) and while building ENDE. Likewise, it represents an opportunity for the Government to coordinate efforts with an array of civil society institutions with the common interest of biodiversity conservation and the sustainable management of forest ecosystems.



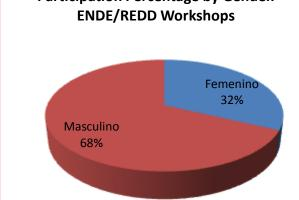




Figure 5. Early dialog workshop participants

A summary of the participants by type are presented next along with the main results and agreements achieved in the latest's dialog workshops carried out in the month of May 2012.

### **RESULTS**

- 1. Initiated the dialog and technical-political coordination process between the RAAN, RAAS, PI-PCN and the national platform.
- 2. Establish the coordination and integration of key stakeholders in the review and adjustments process of the 5th version of ENDE and sub-national outline.
- 3. Initiate the consultation process with the Indigenous Peoples of the Center North Pacific for the ENDE readiness according to convention 169.
- 4. Initiated the consultation process with the indigenous peoples (GTI) of the (RAAN) for the ENDE readiness according to convention 169.
- 5. Socialized SESA methodological process.

### **AGREEMENTS**

- 1. Continue the readiness process of the sub-national outline with a focus on the GTI, carry out ENDE consultations with the CRAAN, and Municipal Councils.
- 2. Integrate representatives of the PCN IP in Level I and II, according to the agreement: One representative by territory (Chorotegas, Dirigen, Masaya, Nicarao y Adiact-Agateite).
- 3. Integrate representatives of the GTI: One representative for each territory (Waspam, Puerto Cabezas, Triángulo Minero) for Level I and also in Level II.
- 4. Implement the EARLY DIALOG WORKSHOP PROGRAM AND SESA CONSULTATIONS in the strategy preparations.

### **Future event planning**

As a result of these courses, MARENA has planned one round of early dialog workshops and other training activities that will continue while the R-PP is undergoing the formal revision. The following is a general plan for these activities which is contingent upon getting support from other ENDE-REDD funding partners in Nicaragua:

TABLE 8: Early dialog and training activities plan

Product	Activities	Dates
Completed Social, Strategic and	5 national workshops and hiring	June – August 2012
Environmental work plan (SESA)	of three consultants.	
Awareness raising and training	2 national workshops and hiring	June – August 2012.
on Forests and Climate Change	of 3 consultants	
Formulation of pilot projects on	4 regional workshops and 1	July – September 2012
Forest and Climate change.	national workshop, including	
	payments for 3 consultants.	
Design of the Forests Monitoring	10 regional and national clinics,	August – December 2012.
System.	including 1 consulting firm.	
Implementation of an	Consultations and workshops	July – December 2012
information and communication		
platform on Forests and Climate		
Change		*
Formulation of Level I,II,III	Consultations and workshops	July – December 2012.
operative regulations.		
Forests and climate change	Consultations and workshops	July – December 2012
capability strengthening for		
Levels I,II,III		

The dialog and consultation workshops will be created using a methodology tool developed by UN\_REDD in March 2012 titled: Guidelines on Stakeholder Engagement in REDD+ Readiness with a Focus on the Participation of Indigenous Peoples and Other Forest-Dependent Communities.

It is important to ensure that the methodology for the clinics opens dialog spaces that will allow the communities and organizations to provide feedback on their concerns and/or points of view with respect to REDD. This feedback should later be incorporated to the RPP. It is recommended to adapt the focus of the presentations (Make them short, appropriate for the audience in terms of format and language, Complicated technical terms should presented in layman terms) and increase sessions for participants discussion and feedback. It is recommended to organize the clinics in such a way that they become spaces for dialog about the problems, concerns and the ideas and expectations of the participants with respect to a future ENDE-REDD+ process.

### 3. Dissemination and communication strategy

The ENDE REDD+ readiness phase, as a negotiation process, requires an effective and agile communication strategy to support not only the readiness process, as well as other SEA related matters, but the grievance and complaints mechanism that should be implemented in order to improve the transparency of the process. Amongst the main elements for this strategy the following should be considered:

- i. Publishing of the R-PP in the MARENA web page and its main hyperlinks.
- ii. It is necessary that dissemination of information be proactive from the R-PP to the stakeholders map, and include the ability to send and request comments.
- iii. MARENA should build a matrix based on comments received during the workshops and/or other sources and annex it to the R-PP. Information should include how MARENA interpreted each comment and how it incorporated it in the R-PP.
- iv. MARENA will disseminate the workshop summaries carried out up to date, on the discussed topics, the proposals and the agreements and these should also be published on the institution's web page.

In order to assure a well-informed participation, it is important that validation and early dialog workshops be preceded by awareness workshops. It is understood that at this point validation refers to the early dialog with the key stakeholders on the different ideas, alternatives and options being developed in draft R-PP. According to REDD and FCPF procedures, for the current formulation phase of the R-PP, it is not recommended to carry out a formal or final validation because it is a process that will continue during the readiness phase of the REDD.

### 4. Recommended training topics

During a level 2 workshop of the ENDE platform , the main training topics needed for the REDD+ readiness process in the country were identified. Every training should be in line with capacity strengthening real needs according to the main participants and the scale of work (Local, territorial, regional and national). The topics proposed were grouped in seven general categories, this is a wide collection of topics that will later be revisited in the specific training plans. Some of the suggested topics were:

- Natural resources
  - Environmental services
  - Natural resource sustainability
- Conservation and production
  - Forest enrichment
  - Sustainable forest management
  - Reforestation
  - Protected areas and Indigenous Territories Government (GTI)
- Deforestation, Degradation
  - o REDD Design and ENDE implementation
  - Adaptation topics
  - REDD+ and its applicability for indigenous peoples
  - o Benefits of REDD+
  - Land us, loss of carbon stock (mitigation)
  - Baseline with a methodology adapted to indigenous people
  - Calculations and methodologies of biomass and carbon dioxide (CO<sub>2</sub>)
  - o Ecosystems modeling with a carbon focus
  - Basic concepts: scope, potential use, current use

#### Governance

- Territorial forest governance ENDE (RAAN y RAAS)
- ENDE and indigenous territories
- o Laws and policies: environmental, forest y agricultural
- Development plans: National (PNDH) and Caribbean Coast (PDCC)
- Citizens duties and rights, indigenous people rights.
- Readiness pilot programs and projects in communities (ENDE)
- Promote ENDE at the territorial level and foster the CCF (RAAN) and CRT (RAAS)
- Types of binding commitments in contracts with REDD+ (risks and opportunities) for the regions and territorial governments.

#### Social and economic matters

- Carbon rights of titled indigenous peoples
- o Freedom of participation and self determination
- o Free, prior and informed consent
- o Inter-cultural sustainability indicators
- Methodology consulted with indigenous peoples as established in Law 445, convention 169, Law 28 and political constitution
- Traditional knowledge and customary use of the forest (Right CBD Art. 8 and 10e)
- Organizational strengthening
- Training of instructors (promoters, diplomas or intensive courses) in climate change topics, carbon emission topics, amongst others.

### Technologies

- SIG and remote sensors
- o Geo-statistics

## Finances

- o Financial mechanisms of carbon emissions
- Distribution incentives

## 5. Budget

The Budget for this component was estimated at US \$332,000. This includes funding for consultancies, facilitation of the readiness process of ENDE REDD+ in the country and the technical team that will provide specific support to the ENDE (GT-ENDE) working group. The estimated items in this budget cover: Salaries, training of local stakeholders in ENDE-REDD+ topics, logistics to ensure participation to cover all topics and the implementation progress of the ENDE-REDD+ strategy. This budget covers financing of the participative process, tackling all the topics and progress in the implementation of the ENDE-REDD+ strategy.

TABLE 9: Activity, Timeline and Budget Summary of component 1b

Activity and	Activity and Budget Summary								
	Estimated Cost (in thousands of US\$)					f US\$)			
Main Activity	Sub. Activity	2012	2013	2014	2015	Total			
ENDE Participator y Process	Consultation and facilitation of participatory processes	\$10	\$25	\$20	\$20	\$75			
, 1100033	REDD+ trainings for the implementation of the RPP	\$12	\$20	\$20	\$20	\$72			
	Travel cost for actor participating in events (workshps, meetings) of the ENDE				Q-				
		\$10	\$30	\$30	\$30	\$100			
	Assessment and planning workshops	\$10	\$25	\$25	\$25	\$85			
	- Total	\$42	\$100	\$95	\$95	\$332			
National Gove	ernment					\$0			
FCPF		\$42	\$60	\$60	\$38	\$200			
UN-REDD Program (if applicable)						\$0			
MASRENACE Program phase III Regional program REDD-CCAD-GTZ						\$0			
						\$0			
Another Dev	velopment Ally 3 (name)	\$0	\$40	\$35	\$57	\$132			

## 1c. Consultation and Participation Process

### Standard 1c the R-PP text needs to meet for this component: Consultation and Participation Process

Ownership, transparency, and dissemination of the R-PP by the government and relevant stakeholders, and inclusiveness of effective and informed consultation and participation by relevant stakeholders, will be assessed by whether proposals and/ or documentation on the following are included in the R-PP (i) the consultation and participation process for R-PP development thus far (ii) the extent of ownership within government and national stakeholder community; (iii) the Consultation and Participation Plan for the R-PP implementation phase (iv) concerns expressed and recommendations of relevant stakeholders, and a process for their consideration, and/or expressions of their support for the R-PP; (v) and mechanisms for addressing grievances regarding consultation and participation in the REDD-plus process, and for conflict resolution and redress of grievances.

Please provide the following information in the space below:

- Consultations held so far in the development of the R-PP in one to three pages: Detail
  and document the contents of the consultation materials, the consultation outcomes, any
  next steps, and how the outcomes have been taken into account into the R-PP. If
  necessary, please use Annex 1c to present additional materials.
- Proposed full consultation and participation plan in three to ten pages. If necessary, please use Annex 1c to present additional materials. Note that the full consultation and participation plan is required, not a summary or draft input to ToR.
- The summary budget and funding request in Table 1b (the detailed budget and funding data go in Component 5).

## Consultations held so far in the development of the R-PP:

### Add your description here:

## **Consultation and Participation Process**

This section discusses the general characteristics and guidelines of the process of consultation and participation that should be developed during the R-package phase. This component defines the general directives and the framework plan of the consultation process, which will be adjusted and given feedback during the final RPP preparation.

### 1. Framework and objective of the consultation and participation process (PCP)

In order to develop the National Strategy for Avoided Deforestation, a plan will be designed for the consultation and participation process (PCP) specifically for the next phase. This consultation process will adhere to the requirements of the United Nations Declaration of the Rights of Indigenous Peoples (UNDRID) 169 of the ILO, ratified by the Government of Nicaragua, which includes the free, prior and informed consent of the indigenous peoples. This implies the respect to their culture and vision, the use of their oral and written language in the process of consultation, and the traditional consultation mechanisms of these communities. Moreover, this process will adjust to the requirements of the safeguards policies of the World Bank (OP 4.10) and the World Bank guidelines on the participation of the stakeholders.

It is important to note that even though NSS-REDD + is a new initiative, for the relationship between government authorities and communities this is part of an ongoing process of dialogue with successes and expectations to be met.

Consultation with the stakeholders will have the objective to ensure effective, transparent and inclusive decision making as part of the development of the NSDS-REDD+. This will ensure adequate consideration and integration of the views, opinions, concerns and interests of key stakeholders through dialogue and consensus building.

Training and pre-consultation of the ENDE-REDD+ is essential for improving its quality. Effort should be put into using robust official information which has been reviewed by key people in the territories and institutions mainly related to forestry and environment and have not neglected involvement of other sectors. To move forward with the revision of the draft document R-PP, a dialog was planned with key stakeholders of the ENDE institutional platform. Some of the events that have taken place nationwide under the ENDE development framework and the RPP preparatory plan are described next.

#### 2. Basic Elements of the PCP

The basic elements of the consultation process will have the following characteristics:

- Foster trust among the stakeholders and identify mutually beneficial solutions.
- Clear definition of the rights, duties and roles of the participants.
- Use of appropriate language, terminology and verb tense to facilitate communication. If they are with indigenous communities the consultation will take place in their own language.
- The Consultation should be seen as a permanent feedback process during the design , execution, monitoring and assessment of the strategy.
- ➤ Participants' willingness to cooperate amongst themselves, to listen and learn from each other and to reconcile different interests, in order to reach a consensus on the main solutions and decisions.
- > Strengthen the network of government, non-governmental, producers, communities, academics and professional stakeholders.
- > Professional guidance and facilitation of the process with proven and effective participation techniques.
- Provide enough time for the entire process and for the stakeholders to form an opinion.
- > The process must count on ways to verify of the effectiveness of the communication process.

The organization of the consultation and participation process as it related to the ENDE-REDD+ in Nicaragua, will be based on three working levels. Among the existing authorities, the forest coordination structure, the existing forest governance and rural development committees, including the civil society environmental cabinets, in the territories where they exist, and on the other hand, among the new or complementary authorities specifically related to the ENDE-REDD+.

The three levels of the ENDE-REDD+ platform previously described in section 1.a will be incorporated into the participation and social coordination structures and authorities of the forest sector established by law in Nicaragua (Law 462 and regulations) or by administrative decisions. The CONAFOR as the highest authority will be key in this forest coordination process.

### 3. Main Phase of the consultation and participation process

The consultation and participation process will be the central and transversal axis throughout the development of the R-PP, the development of proposals, mechanisms and decisions on all the required elements of the preparation for a successful implementation of an ENDE-REDD+ outline in Nicaragua. This process can be divided in three phases: (1) Initial activities with the necessary information and

training of the key stakeholders, (2) Development of the readiness proposals agreed upon, and (3) Validation, formalization and dissemination of the proposals. These phases are linked to the roles of the three levels.

### a. **Initial Activities**

The initial activities phase requires approximately 12 – 15 months and includes the following activities or elements:

- Creation of a Technical Secretariat (STRE) as an entity dependent on MARENA that must operate with permanent personnel throughout the process.
- Development of workshops for national, regional and community authorities, as well as for key stakeholders, with a special emphasis on territories with the most potential for REDD+ (RAAN, RAAS, Center-North area). The participants for the training and information workshops will be identified through a key stakeholders' analysis. The training topics will be mainly related to the R-PP, R-package and the achievements of the REDD+ in the national, regional and territorial context. At the same time we will take preliminary note of the perceptions and concerns of the stakeholders as they relate to the topic to be taken into consideration in future discussions in the GTRE.
- Formulation of the GTRE by convocation of Level I and CONAFOR. This GTRE can formally depend on CONAFOR because it is authorized to form commissions and working groups, or it can depend directly on Level I of the platform.
- Development of a functioning structure of the GTRE. This structure is important so all the participants in the GTRE can clearly know their rights and responsibilities, how to act and make decisions in the GTRE and the procedures to be followed in case there are differences of opinions or conflicts among the parties. For the GTRE structure it would also be feasable to establish a decision making authority (directorate or a board of directors) where the different interests of the REDD+/ENDE topics are equally represented. The details of this structure will be defined over the first three months after the establishment of the GTRE.
- Development of a GTRE work plan for the duration (4 years) of the process. The work plan must include the support of the entire R-PP process and develop all the required elements in the ENDE-REDD+ outline.
- Development of a draft ENDE-REDD+ strategy for Nicaragua.

### This draft includes:

- A detailed and differentiated analysis of land use and the direct and indirect causes of land use change, applicable to the regions, areas and territories identified as having the most potential for ENDE-REDD+.
- o Proposal of eligible ENDDE-REDD+ measures territorially differentiated.
- National and sub-national (regional) base line alternatives or reference scenarios.
- Design proposals for a monitoring system with categories and attributes in accordance with the base line, potential ENDE-REDD+ measures, including key aspects to monitor its governance.
- Environmental and social safeguard proposals
- o REDD incentives system proposal the can be applied with national funds.

 Analysis of a feasible legal and administrative framework to apply the ENDE-REDD+ outline in the country, that is compatible with the international process requirements related to forests and climate change.

### b. Development of the agreed upon readiness proposals

This phase will require approximately 15-20 months and constitutes the central phase of the entire process. The discussions between the stakeholders, their agreements and decisions will be generated here. Any conflicts or disagreements will also be solved here, if possible. The discussions between the stakeholders will take place at the heart of the GTR and its committees. The main activities or elements are:

- Set up GTRE committees in accordance with the main topics of interest. An initial split may occur following the main elements of the ENDE-REDD+ strategy draft, but the final decision lies with the GTRE. Each committee will receive a mandate to generate an agreed upon proposal on each respective proposal of the ENDE-REDD+ strategy draft (see previous phase). The makeup of the committees must reflect, as much as possible, an equitable representation of the different interest groups as well as that of specialists in each topic institutional consultants or technicians). The committees will elect a coordinator or rapporteur that will communicate the decisions and definitive proposals to the broader group (assembly) of the GTRE. The STRE functions as a committee facilitator as well as for the GTRE.
- Develop the work plan of the different committees. These plans will be generated with the support of the STRE and must be approved by the broader GTRE group.
- The broader GTRE group will meet regularly (i.e. every three months) to review the
  progress of each committee and also receives information on any conflicts or
  disagreements among the participants. Early recognition of possible conflicts is
  necessary in order to adequately address the conflict in its initial stages.
- Present the results of the different committees work to the broad GTRE group and the
  key stakeholders that don't permanently participate in the GTRE meetings. Once the
  committees are quite advanced in their discussions, or when they are about to finish
  their discussions, they can present the main results of their work. This could be done in
  specific GTRE sessions.
- Decisions about the proposals at the heart of GTRE. When all the elements of the strategy have been discussed and the final drafts have been produced by the committees, the broad group (or specific authority within the broad group, depending on the GTRE structure is developed)will decide on each of them.
- Develop a final draft of the agreed upon ENDE-REDD+ strategy.

### c. Validation, formalization and dissemination of the proposals.

This phase will begin once the final agreed upon draft has been produced at the heart of the GTRE. This phase can last between 9 – 12 months. The following activities will be carried out:

- Validation of the final ENDE-REDD+ draft strategy to Level 1 and CONAFOR for its approval.
- Daft assessment by technical and political authorities of the FCPF and CMNUCC

- Formalization of the ENDE-REDD+ strategy by the office of the President of the Republic
- Recognition of the ENDE-REDD+ strategy by the FCPF / CMNUCC
- Dissemination and publication of the ENDE-REDD+ strategy
- Transition towards strategy implementation and the R-Package phase.

The following minimal standards must be considered during consultation and discussion during the process and review of the abovementioned activities:

- Respect the territorial property rights and rights to access to resources of the stakeholders (producers, indigenous and local communities, etc.)
- Equitable distribution of the ENDE-REDD+ program benefits among all the relevant stakeholders and those whom by right are entitled to them.
- Improve the security and wellbeing of the indigenous and local communities
- Accordance with the social and economic development objectives with the highest importance in the country
- Maintenance or improvements of the ecological co-benefits (biodiversity and ecosystem services)
- Effective participation with previous and adequate information for all of the stakeholders and those whom by right are entitled to it, to allow for an appropriate governance and decision making process.
- Compliance with all the relevant national and international laws, agreements and conventions.

## 4. Design, consultation, verification and dissemination plan (PDCVD) of the ENDE-REDD+ in the Autonomous Regions

The technicians of the Caribbean Coast that are part of Level 2 of the ENDE-REDD+ platform were consulted to develop and adequate approach with an emphasis on the Caribbean Coast. It is important to point out that the representatives of the Autonomous Regions will be a part of the GTRE and the committees (or working groups) that will discuss the different aspects that will lead to the ENDE-REDD+ proposal. It is possible and pertinent that at the right time, territorial committees be formed to discuss the specific interests of the Autonomous Regions.

The PDCVD of the ENDE-REDD+ will have as base the organizational structure and decentralized mechanism of the current forest Governance process that will be developed at a national level under the forest policy framework during 2007-2009 (Annex 1a-2), through the Forest Governance Committees (Territorial GOFOs) and s expected to take into account the lessons learned in this process and from the forest Governance Alliance<sup>33</sup>.

- Establish a decentralized agreement mechanism (Forest Governance Committee)
- Agree on an forest policy/strategy
- Territorial consultation platform (biodiversity policy, soil, basin, food safety and ENDE-REDD)
- Central American cooperation platform (PERFOR, ERA)

•

To build the PDCVD organizational strategies were defines as well as the process strategies. These considerations will be taken into account to improve the efficiency of the ENDE-REDD+ readiness and obtain the necessary effectiveness and efficiency.

## 5. Methodological aspect for consultation and readiness of the studies related to ENDE that are linked with the Autonomous Regions.

- Consultation mechanism taking into account free and previous consent and free self-determination of the indigenous peoples.
- Permanent interface and coordination process between the different Governance frameworks.

## 6. Necessary Activities

To comply with the development of the ENDE-REDD+ in stages, a series of activities related to national, regional and local level consultations were suggested as well as for the functioning of the GT-ENDE.

We will develop a preliminary consultation phase as well as national an d regional consultations.

The previous consultation phase will consist of feedback from this RPP document through working meetings with key stakeholders on topics regarding the agricultural, forest and environmental policies, institutional agreements, forest monitoring, among other key topics suggested in the R-PP. The

<sup>&</sup>lt;sup>33</sup> Inter-institutional Authorities formed by: MAGFOR, INAFOR, MARENA, GRAAS, GRAAN, AMU, FONADEFO, GTZ, FAO, Common Fund (Finland, Switzerland, Sweden, Norway), VERIFOR, CATIE, CIFOR, Global Witness

objective of this phase is to improve the draft RPP document version 3 through consultations with key national and regional stakeholders , which will allow for more accurate and adequate feedback and adjustments of the national and regional vision of the readiness plan of the ENDE-REDD+. This phase will last one month (March 2011), and the final product will be the delivery of the R-PP version 4 to the FCPF in April 2011.

An ENDE-REDD+ design, consultation, validation and dissemination plan will also be developed, which will include the development, design, implementation and reproduction of material to tackle the REDD+ topic and other key national and regional topics. Some of the necessary materials are: brochures, manuals, foldable banners, poster, booklets, pens, T-shirts, bags, flipcharts, etc.

All these material will be designed with a focus on the national group to which the ENDE-REDD+ development process and proposal design will be aimed at. It is expected that all the texts and images will be adapted to the national reality (technical and colloquial language) with a gender, multiethnic and multi-lingual focus. Likewise, any dissemination program for mass media should take into account the cultural particularities of the population they will be aimed at.

Another important aspect of the consultations will be to implements and information and training program for indigenous communities, rural communities, local, municipal and departmental decision-making stakeholders, focused on socializing the ENDE-REDD+ topic and the ownership of the ENDE-REDD+ development process.

TABLE10: Proposed full consultation and participation plan (describe here):

Early Dialog Program for the review of the (5th) formal version of the Nicaraguan RPP

# MINISTRY OF THE ENVIRONMENT AND NATURAL RESOURCES FCPF NI TF099264 DONATION

Early Dialog Program for the review of the (5th) formal version of the Nicaraguan RPP

Works hop	Date	Theme	Department	No. of Participants	Observations
1	4/17/2012	Dialog Workshop of the ENDE-REDD+ Proposal with Local and Municipal Authorities, Citizen Power Cabinets, CCF-A.	RAAN	35	
2	4/19/2012	Dialog Workshop of the ENDE-REDD+ Proposal with Local and Municipal Authorities, Citizen Power Cabinets. Level II	Managua	40	
3	4/25/2012	Dialog Workshop of the ENDE-REDD+ Proposal with Local and Municipal Authorities, Citizen Power Cabinets. CTR	RAAS	35	
4	5/16/2012	Dialog Workshop of the ENDE-REDD+ Proposal with Local and Municipal Authorities, Citizen Power Cabinets.	León	35	Including participants from Chanandega.
5	5/17/2012	Dialog Workshop of the ENDE-REDD+ Proposal with Local and Municipal Authorities, Citizen Power Cabinets.	Estelí	35	Including participants from Somoto, Matagalpa and Jinotega.

6	5/18/2012	Dialog Workshop of the ENDE-REDD+ Proposal with Local and Municipal Authorities, Citizen Power Cabinets.	Granada	35	Including participants from Rivas and Masaya.
7	5/21/2012	Workshop: "Development of the SESA Analysis", of the benefits and positive social and economic satisfaction of peasant families, native and afrodescendants that have assumed the care and protection of the forests.	Managua	35	Confirm with WB
8	5/22/2012	Workshop: Final proposal completion (integration and editing of the components). Structuring of the final document of the ENDE-RPP	Managua	35	

TABLE 11: Budget, Timeline and Activities Summary of Consultations and Participation.

		Estimate	ed Cost (in	thousan	ds of I	(22
		Latiniau	eu Cost (III	tilousain	us 01 C	(42)
			Thousan	ds of US\$	_	
Main Activity	Sub. Activity	2012	2013	2014	2015	Total
	National Workshop	\$10	\$10		\$10	\$30
	Regional Workshops	\$20	\$20	\$30	\$20	\$90
	Develop dissemination material to tackle the REDD topic and other key topics (brochures, manuals, foldable banners, texts and images adapted to the national reality with a gender, multiethnic and multilingual focus).	\$30	\$40	\$40	\$30	\$140
	National and Regional dissemination program (including the program and implementation design)	\$20	\$30	\$30	\$30	\$110
	Information and training program for indigenous communities (including program and implementation design)	\$30	\$40	\$40	\$40	\$150
ENDE Advisory	Development of a proposed functioning structure of the GTRE.	\$10				\$10
	Personnel	\$33	\$33	\$33	\$33	\$132
	Office Expenses	\$12	\$12	\$12	\$12	\$48
Estationian of the	Equipment	\$10	\$20	\$20		\$50
Functioning of the GTRE secretariat	Web Page and multimedia	\$3	\$3	\$3	\$3	\$12
	Assessment and planning workshops	\$5	\$10	\$10	\$5	\$30
	Broad group and committee meetings	\$10	\$15	\$15	\$15	\$55
Functioning of the GTRE	Exchanges	\$4	\$4	\$4	\$4	\$16

Studies and consultations to develop draft proposals	\$10	\$10		\$10	\$30
Total	\$207	\$247	\$237	\$212	\$903
National Government					\$0
FCPF	\$100	\$200	\$200		\$500
UN-REDD Program (if applicable)				4	\$0
MASRENACE Program phase III					\$0
Regional program REDD-CCAD-GTZ				7	\$0
Another Development Ally 3 (name)	\$107	\$47	\$37	\$212	\$403

## **Component 2: Prepare the REDD-plus Strategy**

## 2a Assessment of Land Use, Land Use Change Drivers, Forest Law, Policy and Governance

Standard 2a the R-PP text needs to meet for this component:
Assessment of Land Use, Land Use Change Drivers, Forest Law,
Policy and Governance:

A completed assessment is presented that: identifies major land use trends; assesses direct and indirect deforestation and degradation drivers in the most relevant sectors in the context of REDD-plus; recognizes major land tenure and natural resource rights and relevant governance issues and shortcomings; documents past successes and failures in implementing policies or measures for addressing drivers of deforestation and forest degradation; identifies significant gaps, challenges, and opportunities to address REDD-plus; and sets the stage for development of a national REDD-plus strategy to directly address key land use change drivers.

## Please provide the following information:

- The assessment of land use, forest law, policy and governance in the space below in five to ten pages.
- Fill in the activity and budget in Table 2a for any follow-up activities or studies needed (detailed budget data go in Component 5)
- If necessary, attach additional materials, a further work program, or draft input to ToR for further work in Annex 2a.

Add your description here:

Assessment of Land Use, Forest Law, Policy and Governance

## 1.- Analysis of the historical facts on change of land use<sup>34</sup>

Historically in Nicaragua the analysis of the causes that drive land use changes have been carried out mainly anecdotally, without an analysis that would allow for the explicit quantification of these causes. For this reason the need for an integral estimation and analysis of the factors or drivers of deforestation and forest degradation is even greater.

The present analysis of the Forest Transition theory and the Agricultural Allocation theory (Angelsen, 2007), which is based on the supposition that all departmental land at one point in more or less recent history, had been forests of low intensity use, used at the most for sustenance extraction or pristine forests. 5 phase or states can be confirmed over this transition gradient: (1) natural forests, used at most for sustenance (2) natural forests with market extractive uses, (3) areas with low intensity land use, preserving at least some tree cover, (4) intense land use areas y (5) areas in recovery (natural succession, reforestation).

TABLE 12: Categories correspondence of the National Forest Inventory (INF) with the phases of the forest transition gradient

Phases in the transition gradient	INF Category	Comment
1. Natural forests, pristine forests or those used solely for sustenance	Natural forest, BN	For this analysis the different degrees of intervention in the BN category were not differentiated
2. Natural forests with extractive uses	Natural forest, BN	
3. areas with low intensity land use	Forest grazing, OTSAF, incl. Extensive cattle raising, Gea	
4. Areas with high intensity land use	Crops without trees, Ca+Cp, Extensive cattle raising, G, Secondary Forests, Ta	The secondary forest areas are included here because they were generated by agricultural production activities and constitute, generally, a temporary resting phase in the agricultural management of tropical land
5. Areas in recovery	Forest plantations	Are not included in this analysis

A surface of hypothetical historic forests was calculated adding the surface of all the INF categories that correspond to phases 1-4 of the transition gradient (table 2) according to the following formula:

(1) 
$$A_{FH} = A_{BN} + A_{Gea} + A_{OTSAF-Gea} + A_{Ta} + A_{OTAN-Ta} + A_{Ca+Cp} + A_{G}$$

The historic land use change was then calculates subtracting from the historic forest surface, the remaining forest surface (for the year 2008).

(2) 
$$A_{CH} = A_{FH} - A_{BN}$$

7 relevant land use categories were grouped in 3 agents or factors of change of historic land use: (a) cattle raising (Gea+G), (b) agriculture (Ta+Ca+Cp) and (c) agro-forestry (OTSAF-Gea).

 $<sup>^{34}</sup>$  Arnold F. 2010. Analysis of the historical facts on change of forest use to other uses in Nicaragua FEA/INAFOR-CIM/10/8/10. 10 p.

The relative importance of each of the main 3 agents of change was calculated dividing the aggregate surface of the agents of change by the respective surface of historical change at the three regional levels (national, by zones, departmental/regional).

The results of these calculations indicate that the main historical cause of forest change to other land uses (deforestation) in Nicaragua is extensive cattle raising with 53.2% of the surfaces changed, followed by agriculture with 39.5%. Agro-forestry is only responsible for 7.2%.

The distribution between the 3 main agents of change in the Pacific was agriculture with 55.9%, cattle raising with 34.4% and agro-forestry with 9.8%. The tendency in the Centre-North of the country (the Segovias, Jinotega, Matagalpa) was cattle raising (45.5%), agriculture (39.5%) and of relatively high importance is agro-forestry at 15.1%.

In the Center-South zones (Boaco, Chontales, Río San Juan) and Atlantic (RAAN, RAAS) the tendency towards cattle raising is higher, the Center-South zone with 74% for cattle raising, 21.2% for agriculture and only 4.8% for agro-forestry. Finally, in the Atlantic Zone, the tendency of change due to cattle raising diminishes somewhat, but is still dominant at 56.2% of the surfaces with use change while agriculture is responsible for 41.3%.

Another interesting aspect is that in the two autonomous Regions, the relative importance between cattle raising and agriculture are the opposite. While in the RAAS most of the changes (64.8%) are due to cattle raising, only 33.6% is caused by agriculture. Meanwhile, in the RAAN most of the change is due to agriculture with 54.1% making it the main cause of deforestation while cattle raising accounts for 41.9%.

The surface of the original forests in the national territory were inferred, and the accumulated losses were calculated over the entire processes of historic colonization and recent settlements up until the year of the national forest inventory (2007-2008).

Zone	Original historic forest	Historic accumulated usage change until 2008	Percentage of original forests	Remaining natural forest until 2008	Percentage of original forests
Pacific	1,581,554	1,292,794	81.7%	288.760	18.3%
<b>Center North</b>	2,155,938	1,619,313	75.1%	536.625	24.9%
<b>Center South</b>	1,694,654	1,396,783	82.4%	297.871	17.6%
Atlantic	4,715,935	2,665,157	56.5%	2,050,778	43.5%
Country Total	10,148,081	6,974,407	68.7%	3,173,674	31.3%

TABLE 13: Historic forest surface and accumulated usage change by zone, in ha

The zones where, in relative terms, the most forests have been lost are the Pacific (81.7%) and the Central-South zone (82.4%). Nevertheless, in the autonomous regions of the Atlantic and the Centernorth is where the largest original forests were lost in absolute terms (4.8 millions of ha) but these are also the regions of the country where most of the natural forests still remain.

The results of this analysis can be considered indicators that it is possible to find differences in terms of the importance that the causes of deforestation and degradation (DD) have in different areas or zones of the country. A deeper analysis of this topic is recommended in order to estimate in a more thorough way, the relative and spatially explicit importance of cattle raising, agriculture and agro-forestry in the deforestation and degradation processes of each region and department in the country. These results may serve as input to determine the national baseline and/or make sub-national baseline proposals in cases where there are significant differences in specific regions.

### 2.- Analysis of the direct and underlying causes of deforestation and forest degradation in Nicaragua.

The phenomenon of deforestation and forest degradation has roots in the growth and development model of extractive culture adopted in the country over the last decades aimed at monocultures for export, such as cotton in the Pacific Region, at the expense and sacrifice of the forests; peasant migrations, product of the agrarian colonization process of the seventies; the re-settlement of those displaced by war in the early nineties, especially in the Autonomous Regions of the Caribbean; the focus of policies and programs aimed at promoting agricultural activities (basic grain crops, extensive cattle raising) that still continues today, a forest regulatory framework with little effect and coordination with other development sectors of the country, leading to a large deterioration of the forest ecosystems and an accelerated advance of the agricultural frontier.

In Nicaragua you can identify the leading causes for the loss of forests and forest degradation (INAFOR 2004) as: i) the expansion of the agricultural frontier in the last five decades (migratory agriculture and extensive cattle farming); ii) felling and illegal extraction of forest products (wood and timber), iii) forest and agricultural fires, iv) Environmental emergencies due to natural phenomena (hurricanes, mud slides, flooding, drought, forest plagues), v) Social pressure over the need for resources by poor families and vi)settler invasions of indigenous territories<sup>35</sup>.

## **Expansion of the agricultural frontier**<sup>36</sup>

Extensive cattle raising practices with low productive performance, leads to and accelerates advancement of the agricultural frontier making this activity the main threat to natural forests in the country. Converting forests into agricultural areas is linked to food security of poor rural families, while the objective of expanding pastures is to supply grazing areas for cattle during the dry season, and the Atlantic region is the one to solve or amortize the pasture shortage in other parts of the country.

It is estimated that out of approximately 200,000 cattle ranching families and a herd of 4.2 million heads of cattle, 80% are considered small or medium productive units. The stocking rate is approximately 0.5 Animal Units (U. A.)per block (0.84 Ha).

The minimal development conditions of this zone does not allow to count on permanent roads, and most of the rural communities don't have electricity, water and light. One of the main problems is also the legality of the land and the definition of the property rights of the indigenous communities.

## Illegal felling

The illegal felling of forests continues to be one of the most important causes of deforestation and forest degradation. The data is imprecise and therefore should be improved as part of the ENDE-REDD+ strategy implementation. However, studies carried out in 2000 and 2003 indicate that the volume extracted by illegal felling is equivalent to 60% of the court authorized volumes registered by INAFOR<sup>37</sup>. Studies carried out by the World Bank and cited by the same source, indicates that illegal logging oscillates between 30,000-35,000m<sup>3</sup> in broad leaf wood and between 110.000 and 135.000 m<sup>3</sup> in conifer wood. The same study estimates that the financial losses from illegal felling cost the Nicaraguan government between \$ 4

MAGFOR. Sectoral agricultural policies 2004-2006? <a href="http://www.iica.int.ni/Estudios\_PDF/Estrat\_Des\_Rural.pdf">http://www.iica.int.ni/Estudios\_PDF/Estrat\_Des\_Rural.pdf</a>
<a href="http://www.iica.int.ni/Estudios\_PDF/Estrat\_Des\_Rural.pdf">http://www.iica.int.ni/Estudios\_PDF/Estrat\_Des\_Rural.pdf</a>

<sup>&</sup>lt;sup>35</sup> Workshops with 17 indigenous territories and a joint Management Plan for the BOSAWAS Biosphere Reservation .

<sup>&</sup>lt;sup>36</sup> Sources: INAFOR 2004. Agricultural Frontier.

<sup>&</sup>lt;sup>37</sup> In 2000 INAFOR authorized logging of 56,100 m<sup>3</sup> of round wood, but exports were 70,392 m<sup>3</sup> of sawn timber. INAFOR Annual Report 2009

and \$8 million USD each year, which calculated in terms of net present value (VAN), these losses are estimated between \$30 and \$60 million USD. From this we can infer that in addition to contributing to achieve the stabilization objectives of the emission levels of GEI, a proper implementation of the ENDE-REDD+ will also have economic, social and environmental contributions.

### Forest fires

Fire is the main instrument used to widen new crop and pasture areas which is why it is closely related with the advances of the agricultural frontier, affecting large forest extensions annually (degrading their structure and floristic composition). Fires represent economic loss, environmental emergencies or disasters in the short, medium and long term, among others effects are: a) severe impact to basic environmental factors, mainly biodiversity and forest ecosystem functionality; Increased concentrations of carbon dioxide emissions and a reduction of 'sinks', which increases the green house effect; c) human infrastructure and life are affected; d) production activities are deficient due to reduced fertility of the soils; and e) Increased rural poverty.

### **Environmental Emergencies or natural disasters**

Hurricane Mitch, caused losses in the order of half of the country's GDP. The sub-sector that was most affected was agricultural exports. The main problem generated by hurricanes is the degradation of forest ecosystems. Along these lines, we hope to build technical and methodological criteria to evaluate the impact of natural disasters. On the other hand, other adverse climate phenomena like drought and intense rain have affected pine forests in the central zone of Nicaragua, combined with the natural conditions of these forest ecosystems, they have been afflicted by pest such as the southern pine beetle(*Dendroctonus frontalis*), in one area was of 32,873.46 ha, a volume of almost 4 million m³ (INAFOR 2009b and according to the environmental emergency declaration in 2000). Impacting the economy of the sector, and as a consequence, rural poverty, and its even greater exposure to future disasters. The ENDE-REDD+ readiness phase can carry out a study of the forests impacted by hurricanes, on how they were affected and on the response to the natural recurrence of extreme environmental events.

## Settler invasions of Indigenous territories

The Mayagna and Miskitus ethnicities are pre-columbine inhabitants with ancestral ownership in the Atlantic territories of Nicaragua, while the Mestizos appeared with the advance of the old agricultural frontier and extensive cattle raising that began in the 1950's until now, in a social process related to poverty, political concessions and illegal land trafficking. The culture of these indigenous peoples is very in tune with the conservation of their natural resources. The average deforestation rate is over 2.15 ha per person, per year, while in indigenous communities it is around 0.2 ha per person, per year<sup>38</sup>. The deforestation rate of the Mestizos is ten times higher than that of the indigenous peoples, which is clearly evident in the geographic analysis done by MARENA in 2011. The indigenous peoples and their culture have been a fundamental factor in the conservation of forests in Nicaragua. For example, 90% of the existing forests in the heart of the BOSAWAS Reserve are located in indigenous territories.

The production logic of the Mestizos is similar to that of the cattle ranchers of the old agricultural frontier. Peasants without land who have been displaced form the Center of the country, enter the territory to dispute land they consider to be idle, being indigenous territories, they deforest them and in time, they convert them into stables and secondary forests. Once these lands acquire some value and the capitalize on them, they sell them to landowners of the Center or the Pacific<sup>39</sup>.

<sup>&</sup>lt;sup>38</sup> MARENA; 2011; Joint Management Plan for the BOSAWAS Biosphere Reservation . Citing (Stocks, *et al.* 2005).

<sup>&</sup>lt;sup>39</sup> Lezama, M 2007; The Natural Capital index as an anlysis instrument of biodiversity loss in Nicaragua.

In the year 1987, an average of 95% of the indigenous territorial extension had forest coverage. By the year 201 that percentage had been reduced to an average of 88.9%, affected by the land invasion process by settlers.

### 3.- A multi-temporal analysis of the years 2000 to 2009

For the multi-temporal analysis of 2000-2009, two satellite images were prepared to correspond to the year 2000 and the year 2009 (both are Landsat images which allows them to be compared). The year 2000 image was acquired from the United States Geological Service webpage (USGS), which is an Orthorectified Landsat Thematic Mapper Mosaics at 30m elaborated by the United States National Aeronautics and Space Administration (NASA) and modified by Earth Satellite Corporation (2002). The 2009 image is an orthorectified multi-spectral image mosaic at 30m elaborated by the Cooperation Agency of the Chinese Republic of Taiwan (see annex, multi-temporal analysis report and multi-criteria model to select ENDE-REDD+ areas in Nicaragua).

To establish the class or category of land use, 6 general categories were grouped with the uses reported in the usage map of 2000. Additionally, the use categories were compared with the use units identified in the sample plot of the Nicaraguan Forest Inventory, and a quick analysis of vegetation was carried out using the NDVI index.



Figure 6: Reclassification of the land use categories year 2000 to carry out the multi-temporal analysis

With the vegetation index (NDVI) the quantity, quality and development of the vegetation was calculated by the combinations of spectral bands. The NDVI value varies according to the use of the soil, phenological state of the vegetation, water situation of the territory and the climate environment of each zone of Nicaragua. This was complemented with cartographic information published within the dates contained in the interval of time that was studied (2000-2009).



Figure 7: Multi-temporal analysis (2000-2009 period) to evaluate the land use change at a national level (Preliminary Study)

Land use in Nicaragua has experienced substantial changes (see figure 8). Between the years 2000 and 2009 dense forest has been reduced at a rate of 72,455.09 ha/year. The situation is particularly critical in the case of sparse forests which changed at a rate of 115,563.84 ha/year. In the crops category the change represents a surface increase of 122,190.29 ha. The pasture category, which was the one that gained the most surface, did so at a rate of 163,351.81 ha/year, making it the most damaging activity in the national territory. Finally the secondary forest category increased by 201,617.72 ha for a total rate of 22,401.97 ha/year in the period analyzed.

Año 2000 Año 2009 % Uso/ Cobertura ha Uso/ Cobertura ha % Cambio ha Cambio % 248,309.03 2.09 146,505.06 1.23 Agua Agua 101,804 Cultivos 767,034.28 6.45 Cultivos 889,224.57 7.47 -122,190.29 -1,470,166.31 **Pastos** 2,717,484.50 22.84 **Pastos** 4,187,650.80 35.20 5% 25.84 -201,617.72 3,074,019.77 3,275,637.49 1% **Tacotales Tacotales** 27.53 Bosque Abierto 2,042,550.88 1,002,476.36 8.43 17.17 Bosque Abierto 1,040,075 Bosque Cerrado 3,047,619.47 25.62 Bosque Cerrado 2,395,523.64 20.14 652,096 11.897.017.92

TABLE 14: Soil Use Changes between the year 2000 and 2009

To establish the dimension of the natural spaces degradation we present the following table in which we quantify a total area of 1,490,552.63 ha in process of degradation by cattle raising activities, illegal forest extraction and agriculture.

In the data obtained in the previous exercise we see an important consistency. When we compare the data published in the 80's and 90's we find that for the period 1981 to 1990, the FAO reports a rate of change for Nicaragua of 1,4% and a rate of change of 2.5% for the period between 1991 and 1995 (FRA 2000).

The results represent an indicative element to locate and quantify the degradation areas as input for the Multi-criteria Assessment Model (MEM) which will be used to determine in a general way, the areas of the country that qualify for the REDD+ Focus. To improve the precision of this analysis it is recommended, in the future, to use the images with the broadest spectral resolution and applying all the classification techniques (supervised and unsupervised) and field verification.

The analysis of the results of the national forest inventory and the publications of the national and international institutions (MAGFOR, GTZ) indicate that the main historical cause of forest use change to other uses (deforestation) in Nicaragua is cattle raising (Arnold, F. 2010), which is confirmed by the results of the exercise carried out for the 2000-2009 period.

TABLE 15: Use Change in Nicaragua 2000-2009

	Cambios de uso en Nicaragua - 2000 - 2009					
Cultivos a	grícolas		Past	to		
ultivos-Pastos	457,194.78 ha		Pastos-Cultivos	251,881.07 ha		
Cultivos-Tacotal	306,862.29 ha		Pastos-Tacotal	831,571.41 ha		
Cultivos-Bla	231,320.59 ha		Pastos-Bla	114,222.99 ha		
Cultivos-Blc	280,267.03 ha		Pastos-Blc	434,648.90 ha		
Sin Cambio	394,524.15 ha		Sin Cambio	546,327.78 ha		
		Bosque lati	foliado abierto		Bosque lat	i
		Bla-Cultivos	84,870.90 ha		<b>Blc-Cultivos</b>	l

Bosque lati	foliado abierto	Bosqu	ie latifoliado cerrado
Bla-Cultivos	84,870.90 ha	Blc-Cul	tivos 41,791.68 ha
Bla-Pastos	1,703,872.15 ha	Blc-Pas	tos 92,029.41 ha
Bla-Tacotal	981,199.72 ha	Blc-Tac	otal 855,672.63 ha
Bla-Blc	994,150.82 ha	Blc-Bla	116,562.76 ha
Sin Cambio	510,647.23 ha	Sin Can	nbio 1,097,575.58 ha

This data reveals that the tendency of ecosystems degradation in Nicaragua resulting from cattle raising activities which promotes forest degradation, represents 82% of the change area; agriculture is responsible for 7% of the degradation area and 11% of the secondary forest areas, which generally represent the forest extraction activities. We can conclusively declare that the exercise carried out corresponds with the data published by the institutions and the national inventory which confirms the deterioration tendency of the forests.

It is important to point out that even though the data obtained in the exercise does not substitute the data obtained in the national inventory, they are nevertheless an important input to spatially value the degradation and deforestation areas in the decisions to incorporate said areas in the RED+ focus.

### 3.- Multi-criteria Analysis

This analysis suggest a methodology based on the integration of the Geographic Information Systems (SIG), the Multi-Criteria Assessment Techniques (EMC) and the analytical hierarchy methods, so as to procure a model that will make it easier to locate the areas of deforestation and degradation, which includes the socioeconomic, environmental and productive variables associated with these processes and with the potential to be applied in the ENDE-REDD+ approach. A digital vector and raster database was built which included Biophysical, Environmental, Socioeconomic and land-use variables, associated with territorial planning defining the surface where degradation and deforestation scenarios occur.

The areas eligible for the ENDE-REDD+ mechanism will be framed in the scope of the territorial analysis, therefore it was considered valid to apply the SIG integrated with EMC techniques to determine these areas, and ensure that they fulfill all the conditions to be incorporated into the ENDE-REDD+. The assessment was carried out with weighted linear addition applications (simple objective and multiple criteria). From this analysis information was generated the assisted the decision making process, particularly in land use definition problems, productive activities and territorial management.

According to the results of this model, the leading causes of deforestation in Nicaragua can be attributed first to cattle raising activities and second to the farming activities that put a strain on the forested spaces of the national territory.

This model determines the 3 levels that correspond to the possible ENDE-REDD+ mechanism application options. The lower level corresponds to the areas with low forest cover that have historically shown high rates of deforestation, with a higher incidence of its causes and where there is the most potential to apply the guidelines proposed in the ENDE-REDD+ strategy. The second important value corresponds to forested areas where it is possible to reduce the deforestation rate and incentivize degradation reduction activities and that historically have been used for extensive cattle raising and sustenance agriculture.

The Multi-criteria Assessment tool has been fundamental in the selection of new priority areas for the ENDE-REDD+ mechanism in Nicaragua, contributing to simplify these complex processes, allowing the decision maker to easily assign functions. Provides enough confidence in obtaining the information on the causes of deforestation, first because it has been possible to handle mathematically and statistically enough information quickly and safely, and second because the information obtained allow us to evaluate the alternatives to achieve the required objective without losing information. The model and the Multi-criteria assessment allow adjusting the analysis to a local, sub-national and national scale.

Starting with the geographic layer obtained as a result of the SIG operations, a set of tables have been generated (see annex 2a) that numerically describe the interactions of the different variables that integrate the model and the land use change distribution by municipality, basin, region and country.

### Key terminology description of the ENDE-REDD+

**ENDE Areas:** Are the areas of the country where it is necessary to slow down the deforestation and forest and environmental degradation process (DD) , as well as implement activities that will provide social, economic and environmental co-benefits to the forest owners. The ENDE areas are the places where there is a larger threat of the DD drivers.

These areas where intervention of the REDD+ mechanism can have optimal results, where the forests suffer major deforestation threat s and where it is possible to implement activities such as: increase carbon reserves, conservation of carbon *stocks* and the sustainable management of forests, as well as obtain additional cobenefits.

**APR:** Are areas that were deforested and where a land use change occurred. They are areas with reforestation potential, they could be eligible under the MDL mechanism or the establishment of sustainable agro-forest grazing cattle production systems.

**REDD** is the reduction of emission produce by deforestation and environmental degradation. But in this document we reference that Nicaragua will implement a **REDD+**, national strategy, which is understood to be the reduction of emissions produced by the reduction of deforestation and environmental degradation, through increasing carbon reserves and sustainable forest conservation and management.



Figure 8: Preliminary result of the multi-criteria model analysis that identifies ENDE areas at a a national scale

## 4.- Cattle raising and land use change in Nicaragua

## The socioeconomic importance of beef cattle raising

From 2000 to 2009 the agricultural sector grew at an annual rate of 3.6%, slightly over the average for Central America (3.2%). Part of this growth is due to the performance of the cattle raising subsector, which grew at an annual rate of 5%. Beef cattle, one of the most important economic activities of the country, generated approximately 5% of GDP and represented 27% of the value of domestic product exports<sup>40</sup>. Over the last six years, beef exports have significantly increased, surpassing 107.6 million lbs. in 2006, and reaching 230.4 million lbs. in 2011, an increase of 114%; and increasing 188% in monetary units. Nevertheless, livestock exports have diminished by 45%, during the same period. Additionally, national milk production has seen an increase from 170 million gallons to 205.9 million gallons, which represents an increase of 21%<sup>41</sup> in volume, but 119% in monetary units; while cheese exports have increased 138%<sup>42</sup>.

The main export destinations of Nicaraguan beef are: Venezuela, United States, Mexico, El Salvador, Puerto Rico, Guatemala, Costa Rica and Honduras. When it comes to beef, aside from the traditional markets, the FTA with Mexico and exports to Venezuela have been important factors in this increase.

<sup>&</sup>lt;sup>40</sup> IADB; 2012; Project Profile: Sustainable Agricultural Productivity Promotion Program (NI-L1067)

<sup>&</sup>lt;sup>41</sup> Statistics Office of MAG-FOR March 2012, Using their own sources and those of the Central Bank of Nicaragua.

<sup>&</sup>lt;sup>42</sup> CETREX

But, for 2010 and 2011 the established quotas for beef exports was 64,805 MT for both years, of these, in 2010 47,173.89 MT were exported which represents 72.79% and for 20011 45,003.46 MT were exported, equivalent to 69.44%, which reflects that there is even a larger demand.

Agriculture and cattle raising form part of the Nicaraguan culture and cattle raising represents a certain status; in the social perception, to be a cattle rancher is more than just being a farmer and cattle raising represents not only an income, but it also represents a savings account for family emergencies. The actual and potential contribution to the economy is undisputable; cheese and milk represent almost 27% of the fixed basket of goods of Nicaraguan families<sup>43</sup>; but the damages to the forest resources and ecosystem benefits are evident and should be approached in a strategic way at the highest level in the country. The ENDE-REDD+ readiness phase is a pertinent and timely framework in which to guide the nations efforts.

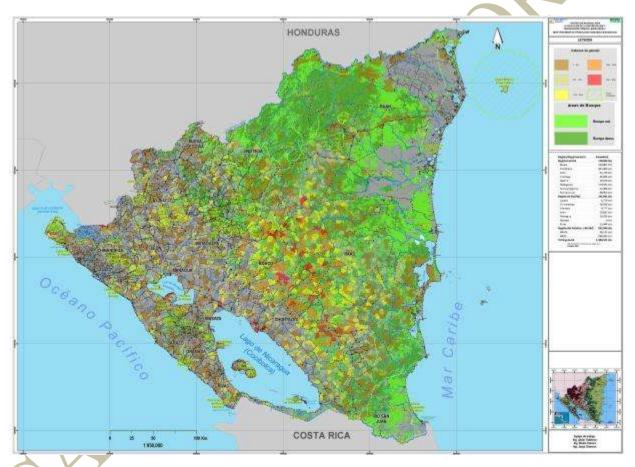


Figure 9: Preliminary Map of cattle production in Nicaragua

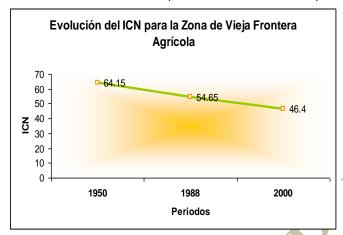
68

<sup>&</sup>lt;sup>43</sup> MAGFOR, 2012; Dairy Sector Report, 2012.

### Cattle raising and the loss of natural capital.

A study carried out by UCA NITLAPAN, with Dutch Cooperation <sup>44</sup>, in the Central Region of Nicaragua, researched the phenomenon of extensive cattle raising as one of the main cases of forest destruction in the country and presents resounding numbers on the relationship between land use change and natural capital loss of land and their subsequent socioeconomic effect<sup>45</sup>. During the periods studied, a hectare of forest or mountain, as it was called, had less value that a hectare of cleared land, as a reflection of the same agricultural and cattle raising policies and vice-versa, for forest management and natural resources.

Studies carried out in 1998, after Hurricane Mitch<sup>46</sup>, showed that the agro-ecological plots<sup>47</sup> of Central



America were able to resist the impact much better than the conventional agricultural plots. Even though the damages were tremendous, the agro-ecological plots were able to preserve more fertile layers, humidity and tree vegetation than the conventional ones. They also suffered less erosion, landslides and economic losses. From this study we can infer that cattle raising isn't in itself the problem, it is the extensive manner in which it is carried out in detriment of the countries natural capital, which is primarily represented by forests.

FIGURE10. Evolution of the ICN for the Old Agricultural Frontier Zone

In the next table we present the main drivers of deforestation and forest degradation, the main agents identified, the locations or regions of the country with the most incidences of these causes and a brief description of how to implement actions to reduce the impact of these drivers.

TABLE 16: Drivers of deforestation and forest degradation (DD) in the country.

Leading Causes	Agents	Regions of the country with	How the country currently manages or reduces the causes of deforestation and	Institutions involved in reducing these causes
		incidence	degradation in the country.	
Expansion o	f Farmers,	Caribbean	National Food Program	MAGFOR, INAFOR,
the	extensive cattle	Center	National Agro-industry Program	MARENA, Businesses,
agricultural	ranchers		National reforestation campaign	Schools, Universities,
frontier			National Forestry Program (PFN)	NGO
Forest an	d Farmers that	Pacific	-Systematic monitoring of hot-spots (NOAA	MARENA-SINIA
agricultural	practice slash	(León Chinandega,	satellite)	INAFOR
fires	and burn	Carazo, Masaya,	-Joint development between MARENA,	Civil Defense

<sup>&</sup>lt;sup>44</sup> NITLAPAN; 2006; Cattle raising development in Nicaragua y its influence on: The socioeconomic wellbeing of families, biodiversity and environmental services.

69

<sup>&</sup>lt;sup>45</sup> ICN: Natural Capital Index

<sup>&</sup>lt;sup>46</sup> Erick Holt Giménez (2000 v 2008)

<sup>&</sup>lt;sup>47</sup> Agro-forests, forest grazing.

Leading Causes	Agents	Regions of the country with incidence	How the country currently manages or reduces the causes of deforestation and degradation in the country.	Institutions involved in reducing these causes
	methods, logging, uncontrolled fires, and illegal hunting.	Rivas) North (Estelí, Nueva Segovia, Madriz) RAAN and RAAS.	INAFOR, CIVIL DEFENSE of the Nicaraguan Army of a yearly integral plan for the prevention and attention to forest fires.  - MARENA, INAFOR, CIVIL DEFENSE of the Nicaraguan Army will identify 5 regions as critically vulnerable to forest and agricultural fires.  -Consolidated and standardized report of the forest fires that occur at a national level.  -Projects that finance the organization, systematic training, constant equipment procurement for local fire fighting brigades.	SE-SINAPRED Local and military volunteer brigades
Felling, extraction and illegal trafficking of forest products.	Loggers, forest owners, squatters, agricultural merchants	Caribbean North Pacific	Forestry Project Facility: Improvements in forest law implementation, better promotion of sustainable management of forests through Communal Forestry.	INAFOR FAO Community forestry businesses
Environmental Emergencies or natural disasters	Hurricanes, mud slides, flooding, drought	Pacific Caribbean	Management of environmental risk management Projects in 70 municipalities throughout the country. Risk management of disasters due to climate change	Presidency, MAGFOR, INETER MARENA-DGEA INAFOR, SE-SINAPRED, Civil Defense, Red Cross
Insecurity in land tenancy	Squatters, peasants, the displaced	Caribbean, Pacific and North	Registering over 65,000 rural and urban land titles in the Pacific, Central and Northern Region of the country. Registration of Indigenous Communities 15 registered Territories, inhabited by 214indigenous and afro-descendant communities. Registered territorial extension of 22,478.996 Km², approximately 103,790 beneficiaries.	Presidency INIDE CONADETI GRAAN GRAAS URACCAN
Promotion of mining activities.	Mining Companies,	Central, Caribbean	More control over the environmental impact of mining activities, implementation of environmental law and environmental impact studies (EIA)	MEM MARENA

In the next table we present a detailed analysis of the main direct and underlying causes linked to deforestation and forest degradation, as a starting point to propose guidelines and strategic actions, necessary activities and resources, to reverse the phenomenon, according to hierarchy, in a manner consistent in time and space, approaching the underlying cases more than the phenomenon itself.

TABLE 17: Deforestation and Forest Degradation Causal Analysis, the Presumed Origins and Some Action Proposals for Foreseen Causes

Direct Causes	Underlying Causes	Origin of the Cause	Strategic Actions proposed for identified causes			
Environmental Forest Governance Arena						
Weakness of the inter-institutional coordination, monitoring and assessment mechanisms	<ul> <li>Topic is not a priority on the policy agenda</li> <li>Institutional activism is distanced from long term priorities</li> <li>Limited institutional environmental vision</li> </ul>	Institutional weakness	Strategic planning and organizational study, Broaden the technical and technological capacity strengthen the analytical capacity of the production cabinet members and of Level 1			
Incomplete Agreements with displaced groups	Policy juncture and peace efforts.		Implement coordination of the property and territory reorganization processes.			
Invasions of Indigenous communities land	Search for fertile soil/land for agriculture (Basic Grains) Economic interest in precious wood trees Lack of indigenous areas delimitations	Weak territorial Government, Inappropriate use of technology	Broaden the institutional territorial coverage, research, innovation and development of technologies; knowledge management; stop the expansion of the agricultural frontier			
limited territorial presence of judicial power	Budget Insufficiency to tend to the basic needs of local offices Low institutional priority for environmental problems	Institutional weakness	Strengthen the institutional capabilities to manage economic resources; Strengthen the analytical capabilities of the production cabinet members			
Local institutional Presence (INAFOR, MARENA, INTA, MAGFOR)	Budget Insufficiency to tend to the basic needs of local offices	Institutional weakness	Strengthen the institutional capabilities to manage economic resources			
Local institutional presence (police, army, PGR, Attorney General)	Budget Insufficiency to tend to the basic needs of local offices Low institutional priority for environmental problems Institutional priorities focused on common crime and other crimes	Institutional weakness	Alignment of the political and regulatory framework			
		o-Cultural Arena				
Search for income opportunities by poor rural families	- Lack of capabilities to generate new alternative business Outdated, unprofitable production technology management that is detrimental to the environment - Means used by large	Technologic Deficiencies	Technology research, innovation and development; Knowledge management; Create and strengthen structures with a business focus			

•	•	•	1
	producers to expand their		
	exploitation areas		
Temporary Societies and uncontrolled sharecropping	- Lost or handicapped productive areas which are no longer able to produce enough food for animals Low cost business opportunity for low income producers; Weak organization of business focused producers	Technological deficiencies, weak business capabilities	Technology research, innovation and development; Knowledge management; Create and strengthen structures with a business focus
Limited			
recognition of the			
social value of	The commercial focus of	Weak business	Knowledge management
forests to the	goods and services prevails	capabilities	Knowledge management
indigenous			
peoples vision			
Ignorance of laws, transactions, regulations, norms, etc at the rural level	-Poor dissemination of laws, norms, legal procedures, in communities distant from the urban areas. Low level of schooling in communities Poor dissemination in indigenous languages	Human Capacity	Dialog and Environmental Awareness

TABLE 17: Deforestation and Forest Degradation Causal Analysis, the Presumed Origins and Some Action Proposals for Foreseen Causes

Direct Causes	Underlying Causes	Origin of the Cause	Strategic Actions proposed for identified causes
Direct causes		tal Forest Governance Arena	Strategie Actions proposed for identified eduses
Weakness of the inter- institutional coordination, monitoring and assessment mechanisms	Topic is not a priority on the policy agenda Institutional activism is distanced from long term priorities  Limited institutional environmental vision	Institutional weakness	Strategic planning and organizational study, Broaden the technical and technological capacity strengthen the analytical capacity of the production cabinet members and of Level 1
Incomplete Agreements with displaced groups	Policy juncture and peace efforts.		Implement coordination of the property and territory reorganization processes.
Invasions of Indigenous communities land	Search for fertile soil/land for agriculture (Basic Grains) Economic interest in precious wood trees Lack of indigenous areas delimitations	Weak territorial Government, Inapropriate use of technology	Broaden the institutional territorial coverage, research, innovation and development of technologies; knowledge management; stop the expansion of the agricultural frontier
Limited territorial presence of judicial power	<ul> <li>Budget Insufficiency to tend to the basic needs of local offices</li> <li>Low institutional priority for environmental problems</li> </ul>	Institutional weakness	Strengthen the institutional capabilities to manage economic resources; Strengthen the analytical capabilities of the production cabinet members
Local institutional Presence (INAFOR, MARENA, INTA, MAGFOR)	Budget Insufficiency to tend to the basic needs of local offices	Institutional weakness	Strengthen the institutional capabilities to manage economic resources
Local institutional presence (police, army, PGR, Attorney General)	Budget Insufficiency to tend to the basic needs of local offices Low institutional priority for environmental problems Institutional priorities focused on common crime and other crimes	Institutional weakness	Alignment of the political and regulatory framework
	So	cio-Cultural Arena	
Search for income opportunities by poor rural families	Lack of capabilities to generate new alternative business Outdated, unprofitable production technology management that is detrimental to the environment	Technologic Deficiencies	Technology research, innovation and development; Knowledge management; Create and strengthen structures with a business focus

	Means used by large producers to expand their exploitation areas		
Temporary Societies and uncontrolled sharecropping	- Lost or handicapped productive areas which are no longer able to produce enough food for animals Low cost business opportunity for low income producers; Weak organization of business focused producers	Technological deficiencies, weak busines capabilities	Technology research, innovation and development; Knowledge management; Create and strengthen structures with a business focus
Limited recognition of the social value of forests to the indigenous peoples vision	The commercial focus of goods and services prevails	Weak business capabilities	Knowledge management
Ignorance of laws, transactions, regulations, norms, etc at the rural level	Poor dissemination of laws, norms, legal procedures, in communities distant from the urban areasLow level of schooling in communitiesPoor dissemination in indigenous languages	Human Capacity	Dialog and Environmental Awareness

Direct Causes	Underlying Causes	Origin of the Cause	Strategic Actions proposed for identified causes
Weak coordination between GTI and State institutions	Little State institutional presence in distant rural sectorsLack of local capabilities to respond to the problemLack of institutional policies to tend to the problemLack of clarity in visualizing the problem	Institutional weakness	Carry out and organizational study and articulate a strategic plan for each institution; Strengthen the institutional structures of forest governance
Indigenous peoples' weakness to defend their territories	Difficulty to apply the rights conveyed to them by law and inability to put them into practice. Weak indigenous institutions subjected to the vision of the leaders of the moment. Little support from competent institutions for the protection of indigenous territories.	Weak territorial governance	Strengthen the land ownership system and reorgannization in conflict areas.

Uneven deforestation benefit distribution	Monopolized commercial structure focused on the sale of round wood or at its first processing stagesWeak local capabilities to develop diverse viable economic alternatives with forest productsPoor negotiation skills of the titleholder tree owners.	Weak commercial structure.	Create and strengthen organizational structures with a business focus
		Financial Arena	
Higher opportunity costs than the forest			Apply incentives to reduce significant differences in opportunity costs.
Presence of financial institutions	Financing of agricultural and cattle raising activities which increase forest degradation	Financing without and environmental vision	Alignment of the political and regulatory framework
Value chain influence			Research, open new markets
The market does not quantify nor value environmental services	Technical and institutional incapacity to generate the requirements or comply with the procedures to acknowledge those resourcesTradable volumes that have not been labeled to attract markets for these services	Technical weakness, value chain weakness	Knowledge management
Taxation measures	Tax payments directly related to the condition of the farm, the better the condition of the farm the higher the tax rateAn Exoneration policy for agricultural activities encourages their increase.	Weak political and regulatory framework	Alignment of the political and regulatory framework
Lack of control over commercial permits linked to the informal market	Institutional incapability to provide protect from and control , the informal market at a national level	Institutional weakness, weak territorial governance	Broaden the territorial institutional protection coverage, strengthen the institutional forest structures and governance
Few incentives for alternative markets for agro-forest products	Financial institutions interested more in the profitability of their operations than in socio-economic development Little private or institutional capabilities to develop alternative markets	Financial weakness, value chain weakness	Develop financial incentive mechanisms

Budgetary limitations of key institutions	The environment is not considered a priority in the national budgetPoor budgetary management over run by burocratic administrative procedures	Financial weakness, istitutional weakness	Strengthen the institutional capabilities to manage economic resources			
Direct Causes	Underlying Causes	Origin of the Cause	Strategic Actions proposed for identified causes			
Lack of economic alternatives (formal employment) for landless peasants	Weak capacity to generate profitable and sustainable economic activities in all the economic sectors of the country High dependency on external hiring as unqualified manual labor	Weak capacity to generate business, weak value chains and access to markets	Knowledge management, research, open and develop markets, promote the development of new eating habits, create and strengthen organizational structures with a business focus			
Lack of financial mechanisms to reduce deforestation	State Institutional weakness to manage economic resources while supporting the environmentInstitutional incapacity to visualize new alternative economies to fianace environmental activities	Financial weakness	Implement the forest voucher, develop financial incentives mechanisms			
Low value of land in the agricultural frontier zones	Poor access roadsPersonal and well as land insecurity Difficult access to agricultural products markets	Weak capability to access markets, technological weakness	Create and strengthen organizational structures with a business focus			

		Legal Arena	
environmental laws where the forests are most affected		Institutional weakness	Broaden the institutional protection coverage, strengthen the institutional forest governance structures
Land speculation	Insecurity in legal land ownership Illegal ownership	Institutional weakness, weak territorial governance	Strengthen the land ownership system and reorgannization in conflict areas.
Illegal land ownership	Lack of organization in the national registry, primarily of indigenous land	Institutional weakness, weak territorial governance	Strengthen the land ownership system and reorgannization in conflict areas.
Lack of livestock registration	Lack of regulation and organization of activities in State institutions	Institutional weakness, weak territorial governance	
Lack of property	Institutional incapacity to	Institutional weakness, weak	Strengthen the land ownership system and reorganization in

registration	provide ofice space, particularly in the autonomous regions of the country	territorial governance	conflict areas.
Little cattle control mechanisms	- Poor policies and laws to effectively regulate and organize this activity Poor institutional presence in higher intensity zones where this activity is carried out	Institutional weakness, weak territorial governance	Alignment of the political and regulatory framework
Complicated bureaucratic transactions to sell wood (INAFOR)	-Improperly guided regulation policies and rules, tainted procedures and gaps that allow for personal interpretations	Institutional weakness, weak territorial governance	Alignment of the political and regulatory framework

#### 5.- Some of the national efforts to reverse the causes of deforestation and forest degradation

The first national activities to protect the forest resource were laws such as: The Preservation of Natural Resources Law (1958) and the Conservation, Protection and Development of the Countries Forest Resources Law (1967). Nevertheless, at this time forest policy established that the forests belong to the State and not to the landowner, which was a disincentive for those who wanted to manage the forest. Forest concessions of areas from 1,500 to 15,000 km2 could be given by the State. Within this structure, forest concessions were encouraged by foreign investment. This system didn't favor the internal market nor did it favor forest activities. In fact, during this time timber exploitation degraded and deforested large extensions of natural forest.

As of 1979, big advances are made in environmental and forest management. The Institute for the environment and Natural Resources (IRENA) was created and forest concessions, that saw their AUGE from 1960 to 1080, were canceled. The National Parks Services was created in 1980. But political instability and war hindered forest production development during that period. Moreover, between 1980 and 1990, the forest royalties increased, which encouraged agricultural expansion towards the Central and Atlantic regions of the country, as well as coffee and cotton crops in the Pacific region. The increase in grazing pastures proves that regions quickly changed the forest scenery land to one of agricultural use , given that in 1977 there were 3.1 million ha of pastures and by 1991 they had reached 5.0 million ha (FAO, 1992).

In the early 1990s, the main sectoral laws with an incidence on the forest sector were: land policy, industrial development policy and tourist policy, all of which had a negative influence on the country's forest development. For example, land policy promoted and awarded forest land to forest plaintiffs (most of them from those displaced by war and repatriated citizens). In addition, this land designation process was not accompanied by a process of titling and registration, increasing land ownership instability and confusion regarding the status of the forests and patrimony. Both of these elements led to the devaluation of natural forests in the country.

Likewise, the restructuring and industrial development policies established for the 1995-2000 period, did not take into account the development of the forest industry, and to the contrary, it limited forest activity to extraction, planting and the production of wood products of first transformation. In addition, insufficient promotion mechanisms were available to reactivate the forest industry and modernize forest technology. As a consequence of this lack of promotion and support, obsolete equipment is maintained, there is poor development of the forest chain and low forest products exports.

During the year 2000 until now, a series of initiatives in the forest sector have SURGED such as, larger extensions of forest plantations for commercial as well as protection purposes; increase in rural, ecological or mountain tourism; promotion of natural forest certification, among others, which has given a boost to sustainable forest management, restoration and reforestation of degraded areas and of other lands outside of the forest areas. But, each of these forest initiatives or project s are not seen as part of a national program in favor of the development of the forest sector.

The national Policy on Beef Cattle<sup>48</sup> is focused on improving the livelihood of all the stakeholders in the milk and beef chain, and to contribute to fight poverty and to guarantee food sovereignty and safety for all Nicaraguan people. It focuses on maintaining the ecological functions and recovering agro-ecosystems and working and promoting regulation programs with institutional and financial

-

 $<sup>^{4848}</sup>$  In the final phase of discussion, national agreement and approval.

support in order to improve the cattle raising sector's environmental behavior. Incorporating improvements in the practices and management could promote an equitable relationship between environmental, socio-cultural and economic factors. This will allow to recover, maintain, develop and offered ecosystem services to Nicaraguan society and contribute to mitigation and climate change adaptation.

Thanks to the Cattle Policy, instruments can be design and executed, and their INTERVENTIONS will be supported within the policy guidelines These instruments will guide the production of quality competitive products, which will make it easier to market them in a sustainable manner, guaranteeing taking care of Mother Earth with an emphasis on reversing the damaged caused to her. Regulations to strengthen the organizational processes between stakeholders who have traditionally been marginalized, will also be incorporated.

Likewise, the objectives of the agro-ecological or organic production promotion law (Law No. 765, approved in 2011), is to promote the development of agro-ecological or organic production systems, through regulation, promotion and the support of activities, practices and process that are environmentally, economically , socially and culturally sustainable and that contribute to the restoration and conservation of the ecosystems and agro-ecosystems, as well as to the sustainable management of land. This law suggests the creation of a Agro-ecological or Organic Production Council, COPAGRO, as a national agency for agreement, assessment and consultation on agro-ecological or organic production policies, programs, actions and regulation to promote these activities, where a focus on gender should be incorporated in accordance to law No. 648 on "Equal Rights and Opportunities". It is proposed that this commission become a part of the implementation mechanism of the ENDE-REDD+.

Additionally, this law establishes a certification registration and national and international accreditation, aimed at promoting and applying tax incentives<sup>49</sup>, facilitate transactions<sup>50</sup>, access to credit<sup>51</sup> and other types of incentives that municipal and regional governments can implement within the framework of their powers. This initiative combined with the incentives proposed in the ENDE-REDD+ hopes to have an impact at the medium term in terms of the adoption of agro-ecological production systems as well as forest and agro-forest systems.

Another important effort of the Government of Nicaragua, associated to this law, is guided towards the implementation of the Sustainable Agricultural productivity Promotion Program<sup>52</sup>, to be executed by MAGFOR and INTA, organized in two components: i) Support sustainable production management and promotion, including agro-ecological production (US\$21.0 million), and ii) Strengthen agricultural technology innovation. (US\$19.0 million). Logically, this program does not pretend to be able to respond to such a huge challenge as this, at a national level, but it is profiled as a good agricultural productivity and environmental conservancy alignment instrument.

١

<sup>&</sup>lt;sup>49</sup> Through the revision of the taxation nomenclature executed by the Minister of HOUSING and Public Credit. <sup>50</sup> Law No. 691, "Law on Simplification of transactions and services in Public Administration", published in the GACETA, Oficial Diary No. 144

GACETA, Official Diary No. 92 on May 23, 2009. Within the agro-ecological or organic production promotion policies and the special credit programs of the PRODUZCAMOS Bank, special attention and preference will be given to products and producers with production systems EN ROUTE towards forest restoration, soil regeneration, water reservoirs and biodiversity conservation.

<sup>&</sup>lt;sup>52</sup> Through a loan by the IADB, (NI-L1067), of 40 million US dollars

Lastly, another important instrument to use is the Executive Decree No. 78-2002. (Rules, guidelines and criteria for territorial reorganization), pots out that the territorial reorganization should contain certain important elements: dedicated zones for economic activity, protected nature zones and restricted use zones. In theNicaraguan Technical Norms for Soil Use and Management (NTN 11 020 – 07), and taking into consideration the socio-economic reality of the municipalities, the following categories were established: i) Agriculture with few to moderate restrictions (A), ii) Agriculture with strong restrictions (Ar), iii) Agro-forestry with annual crops (Afca), iv) Forest grazing systems (Ss), v) Agro-forestry with permanent crops (Afp), vi) Forest land for exploitation and production (F), vii) Forest land of limited exploitation (Fr), viii) Wild life protection (PVS). The application of this decree should probably be applied in a more effective manner. ENDE REDD+ should be focused on strengthening the establishment and management of the last six categories of soil use.

# Summary of results of the Inclusive Rural Development Sectoral Committee on April 13, 2012.

<u>Carry out agricultural zoning based on water basins</u>; including promoting the shared management of basins. To achieve this, it is necessary to strengthen the <u>producers organization</u> to facilitate the management. of basins.

It is recommended that the cattle ranchers prepare a strategy for the transition from extensive cattle raising to intensive cattle raising in farms, as well as indicators to measure the improvement or damage to Natural Resources from cattle raising activities.

Strengthen the research and technology innovation system. As part of this strengthening process, a set of adaptation and mitigation practices that can be adapted to agricultural production systems, were shared. Among these are: Water harvesting, efficient irrigation, drought resistant crops, plague management, hydrographic basin management, revitalization of traditional knowhow, recovery of vegetation coverage in recharge areas, good agricultural practices, community seed banks, local genetic resource conservation adapted to drought and floods, farm planning, promote local food programs and peasant market programs, consultation materials such as guides and/or encyclopedias on the agro-ecological production systems.

It is recommended to instate a good practices systematization that takes into account the recovery of local ancestral knowledge and practices keeping in mind (SENTENCE WAS INCOMPLETE)

<u>For the Agricultural Extension system</u>, it is recommended to institutionalize the extension methodology, among these: Farmer to Farmer program, Sectoral Promoters, multi-thematic and sectoral Farmer Field Schools.

<u>Adequate water resource management</u>: Improve the hydrologic conditions of the bodies of water, ensuring technological practices that increase water infiltration, control runoff, control currents, rivers, creeks, manage groundwater, irrigation and associated infrastructure.

TABLE 18. Cattle Raising Sector Proposal Summary: Transition from Extensive Cattle Raising to Intensive Cattle Raising with a more rationed use of natural resources.



#### **Forest Governance Elements**

The forest governance process in the country began between 2006-2007. Forest governance is based on three basic principles defines as: 1) The country's sovereignty and direction, 2) Coherence and integration within the forest sector as well as externally, and 3) Association and participation. The Government adopted the governance focus proposed at the United Nations Forum on Forests in 1997, under the concept of National Forest Programs.

The current governance challenges the country faces are: i) a coordinated legal framework between the Agricultural-Forest-Environmental sectors, ii) dialogue between the government-private-community levels to resolve conflicts and facilitate cooperation, iii) monitoring and control mechanisms, iv) paradigm shift if the forest resource use: from exploitation to sustainable management, v) fiscal and monetary incentives for sustainable forest management, vi) strengthen local stakeholders capabilities, reduce the existing dependency gap, promote efficient and sustainable production activities around the forests.

Since 2007 Nicaragua began a process to establish in a participatory manner the National Forest Program (PFN) of Citizen Power 2010-2014. The PFN became the coordination platform between the public and private sector linked to forest ecosystems in the country. The PFN also has a close relationship with the national framework of national policies such as the National Fund for Human Development and is the instrument to implement the National Policy on Sustainable Development of

the Forest Sector of Nicaragua. In annex 1a-3 we present a detailed outline of the consultation process on forest law and the participatory process developed in the PFN.

In Nicaragua the main achievements reached in the governance process have allowed for significant advances in communication and alliances with regional governments of the Autonomous Regions of the North and South Atlantic, which has allowed an active participation of the indigenous communities representatives in the country, and has promoted local participation and consultation of the different stakeholders involved and interested in the development of the forest sector in the country.

The main achievements to date on governance themes are summarized as: i) established a decentralized agreement mechanism (Forest Governance Committee), ii) coordinate a forest policy/strategy, iii) territorial consultation platform (policy, biodiversity, soil, basins, food security and REDD+), iv) Central American cooperation platform (PERFOR, ERA), v) alliance with different public institutions, such as: MAGFOR, MARENA, INAFOR, FONADEFO, GRAAS, GRAAN, AMUNIC, as well as international organizations that collaborate during the different steps of the process: GIZ, FAO, Common Fund (Finland, Switzerland, Sweden, Norway), VERIFOR, CATIE, CIFOR, Global Witness, among others.

# Restitution of the rights of indigenous and afro-descendant peoples of the Caribbean Coast

Deforestation and forest degradation represents a serious problem for the communities dependent on the forest ecosystems<sup>53</sup>, which can be grouped in two large camps according to their historical characteristics, thise who suffered the Spanish colonization in the Pacific and Center, and the indigenous peoples that have prevailed as a culture and an organized community, with their own traditions and expectations

In general, the indigenous peoples have preserved their habitat in the farthest areas of the Atlantic, central and northeastern zones, where the tropical wetlands are found. Currently, indigenous peoples represent 10% of the national population and they are distributed in approximately 59 thousand square kilometers of territory. The national forestry inventory estimates that the indigenous peoples of the Caribbean Coast occupy almost 50% of the country's forested territory.

As part of their vision, the interaction of the indigenous peoples with their natural ecosystems has been constant throughout history y carries different meanings. The forests are viewed as a vegetable community of many species, wooded, medicinal, fiber, food and others, for humans and animals, in which reciprocal influence is evident between vegetable species, the soil, the atmosphere, the environment and the geographic landscape. The forests also represents the leading source of energy, the natural habitat of wild life, and therefore a source of food and healing, as well as of sacred rituals (Thompson,sf3).

The deforestation and forest degradation process represents a direct threat the the relationship between the indigenous communities and nature, due to illegal wood felling, timber concessions to transnational companies, forest and agricultural fires, the loss of biodiversity (native flora and fauna), among others.

Over the last 5 years, certain rights have been restored to the indigenous peoples and communities, among them, the demarcation, entitlement and title transfer of their ancestral land, that are mainly in

<sup>&</sup>lt;sup>53</sup> Thompson H. Indigenous peoples and natural resources in Nicaragua. CEDUPAZ. /Molina, C., Facing the third millennium: the indigenous and multi-ethnic vision. 1998. (Analysis Document) Brochure

broad leafed and conifer forested areas. The entitlement and transfer process can be seen in the following table.

TABLE 19: Summary of the property titles transferred to indigenous communities and afrodescendants (Created based on data provided by the Caribbean Coast Secretariat)

Year	Territories	No. of Communities	Extension of Territory (Km²)	Indigenous Peoples Benefited (Inhab.)
2007	5	85	5,756.02	34.267
2008	2	17	3,147.01	10.843
2009	5	50	6,415.80	17.485
2010	3	63	7,160.17	41.195
2011	2	39	6864.32	27.428
Total until 2011	17	254	36,207.64 (30.1%)	96.051
In process in 2012	5	79	7.345	30.694
<b>Grand Total</b>	22	333	<b>43,552.64</b> (36.2%)	126.745

In 5 years the GRUN has handed over property titles a over 250 communities belonging to 17 indigenous territories of the Caribbean Coast, native peoples and afro-descendants of the Caribbean Coast of Nicaragua, equivalent to 30% of the national territory(over 36 thousand ha of land), benefiting almost one hundred thousand inhabitants, recognizing and restoring the rights of these peoples as owners of their land. Another 5 territories are undergoing this entitlement process, which would complete over 36% of the national territory<sup>54</sup>.

In addition, in the majority of the territories, their authorities have been recognized, and Indigenous Territorial Government (GTI) have been constituted, with the power to manage their own territories. An important matter that is still pending with part of these territories refers to their territorial reorganization process. These territories were indefinitely occupied over a large number of years by colonists, who in the last decades have settled in these territories and others claimed by the indigenous peoples. Due to the delicate nature of this situation, this Government has proceeded with extreme care. There is a permanent dialog with the GTI and the implementation plans of cohabitation and reorganization that allow for non-violent alternatives, as well as the implementation of conflict resolution instances, facilitate the fluidity of these processes.

Considering the availability of forests, the priority that these peoples have had over the last years and the problems that persist in the in relation to the environmental and forest governance mechanisms of the indigenous territories (see deforestation causes matrix, 2.a), the strengthening of governances and organization process of the indigenous territories is proposed as a strategic guideline for this ENDE (section 2.b).

#### Updating the joint management plan for the BOSAWAS Biosphere Reserve

In 2011, with the support of the core project of the biological corridor of the Trans-border Reserve, carried out by MARENA and financed by the World Bank, the management plan for the BOSAWAS

<sup>&</sup>lt;sup>54</sup> A territorial extension larger than 60 of the worlds countries, including China, Taiwan, Belgium and El Salvador.

Biosphere reservation was updated<sup>55</sup> located in the RAAN, emphasizing that the plan was developed jointly and formally accepted by the six GTI that form it, with a presence in over 80% of the core zone. This aspect is relevant for the ENDE-REDD+ strategy because the territorial extension with forest cover in these territories is approximately 88.9%. Additionally, the exchange rates over the last 5 years of the indigenous territories in BOSAWAS are 9 times lower the the average municipalities with "mestizos" present in the buffer zone<sup>56</sup>. This initiative has had important advances in the development of instruments to monitor of the effectiveness of the management of the reservation through socioenvironmental indicators validated and applied by the indigenous communities, which represents an significant contribution to the ENDE-REDD+.

# The establishment and operation of a new ecological brigade of the Nicaraguan Army

In January 2011, the Nicaraguan Army signed Order No. 7 for the establishment of the Ecological Battalion. This Order established that the creation of the Battalion should be done through the reinforcement and restructuring of the forces of the Mountain Military Detachment; prepare it and equip it to protect, in compliance with the laws aimed at the protection of the most important Reservations and Protected Areas of the Country. For this Army, the preservation of the Natural Resources, its 72 protected areas, and particularly BOSAWAS and the Indian Corn Reservation, is a matter of National Security, because, aside from the preservation of the flora and fauna that exists there, the most important water basins of the country are on these reservations, and because they are renewable life and energy sources for the people of Nicaragua.

It is important to point out the excellent coordination and support relationships between other national institutions like MARENA, INAFOR, the MAGFOR, the Regional Governments, the Indigenous Territories Governments, the Environmental Organizations, the Attorney General, the Public Ministry, that along with the population, work firmly to stop this environmental devastation. Even if coercion is not the most desirable instrument, in certain circumstances, it is the only one that can guarantee the common good, and combined with incentives and education, will improve its effectiveness and sustainability. These achievements comply with the political will of the current Government in giving a high priority to the environment and adapting to climate change, including integral forest management, as well as popular participation and the restitution of rights to native peoples.

# Opportunities of the governance process and the ENDE-REDD+ mechanism

The experience of Forest Governance in Nicaragua represents an opportunity for the promotion of the ENDE-REDD+ mechanism, because the members that form the agreement structures at every level (national, regional and territorial) are key stakeholders that are also directly linked to the RDD+ theme.

The territorial committees' representation is currently formed by: State institutions representatives linked to the forest and environmental themes, non-governmental organizations, small and medium private forest enterprises, forest owners associations, indigenous groups, women's associations, Forest professionals association of Nicaragua, municipal governments, autonomous regional governments of the Caribbean Coast and civil society representatives. It is also important to mention that in the territorial level Forest Governance Committees, 29% of the leaders are women, that participate actively in decision making and represent their community.

<sup>&</sup>lt;sup>55</sup> La Biosphere BOSAWAS reservation, recognized by the Man and the Biosphere Program (MAB-UNESCO), with an area of 19,926 km<sup>2</sup>, represents 15.25% of the country's surface. The core zones with 8,065.93 km<sup>2</sup> and the buffer zones with 11,861.96 km<sup>2</sup>.

<sup>&</sup>lt;sup>56</sup> MARENA; 2011; Joint Management Plan for the BOSAWAS Biosphere Reservation 2012-2017

Nevertheless, strengthening Forest Governance is a key activity to achieve significant and sustainable reductions, which implies, among other things, broadening the participation of interest groups according to the inter-institutional roles associated to the theme, as well as, strengthening the inter-institutional and inter-sectoral coordination capabilities to ensure a decision making process that is transparent and inclusive.

Taking into account that the ENDE-REDD+ strategy demands a high level of participation, one of the key aspects to consider is, as a first step, the socialization of information. In this sense the consensus forum created by the forest governance to date and strengthened inter-institutionally and inter-sectorally, provide an ideal platform for this purpose.

Another key aspect where the forest governance of Nicaragua represents an opportunity for ENDE-REDD+ is that with this experience, participative monitoring mechanisms were formalized and applied to the National Forest Policy consensus and the National Forest Program was implemented. This has generated national and local capabilities that can be used for monitoring the ENDE-REDD+ activities as a type of social audit to promote transparency.

The laws, policies and pertinent matters related to land ownership and the rights to resources and the traditional use of land by indigenous peoples; titling of indigenous land; indigenous claims over additional "extensions" of land and the delimitation process according to land titles; the way accountability is and will be approached in the income distribution system; the effectiveness of applying the laws; and how the coordination of the actual political processes take place, specially related to decisions on land use.

# Limitations to implement the Reduction of Deforestation and Degradation of Forests under the international mechanism REDD+

Limited techniques and technology capabilities in national institutions linked to the environmental and forest sector,

- i. There is a weak and insufficient conservancy and forest management promotion policy,
- ii. Weak and insufficient environmental and forest planning and monitoring system. For example: Nicaragua doesn't have sufficient environmental and forest indicators to evaluate if the state of the national deforestation and forest degradation is advancing or being reduced,
- iii. Weak inter-institutional coordination to develop a real environmental and forest monitoring system in the country,
- iv. The planning divisions of the environmental and forest sectors focus on the physical and financial execution, and not on the technical aspects in terms of the state of the forests,
- v. Projects generate their own monitoring system, but there isn't a national environmental and forest monitoring system to build a national ACCOUNT of the advances made
- vi. The approach to deforestation and forest degradation in the current national strategies is not being applied with an integral focus (direct and indirect causes versus direct and indirect effects), the data and information available require significant improvements in order to comply with national and international requirements.

Recognizing the existing threats and weaknesses in the institutional, regulation and political framework in the forestry sector, the Government began work between 2007 and 2008, to make adjustments to the National Policy on the Sustainable Development of the Forest Sector in Nicaragua. This policy was reviewed and updated by the Forest Governance Committee of Nicaragua that is part of the Forest and

Agricultural Ministry (MAGFOR), the Environment and Natural Resources Ministry (MARENA), the National Forest Institute (INAFOR), the National Fund for Forest Development (FONADEFO), the Regional Autonomous Governments of the North Atlantic (RAAN) and South Atlantic (RAAS), the Nicaraguan Municipalities Association (AMUNIC), the Forest Professionals Trade Union Association(AGREFOR), Indigenous Peoples, afro-descendents and ethnic communities, among others, in response to the adjustment and updating requirements of Decree No.  $50 - 2001^{57}$ . Therefore we can say that it is a renewed forestry law that includes the current sentiment and circumstances of the Nicaraguan forest sector.

In this context a broad consultation and agreement process was initiated with over thirty five hundred leaders from all the departments and regions of Nicaragua. The activities are briefly described below:

- 1. A territorial consultation and coordination with stakeholders of the forest sector and the Citizen Power Cabinet, from February to July 2007;
- 2. An national workshop with the leaders named by the Forest Governance platform of the departments and the Autonomous Regions of the Atlantic of Nicaragua, July 12, 2007;
- 3. A workshop of national and international experts in Environmental Policy, Natural and Forest Resources, July 26 and 27, 2007
- 4. The presentation to the authorities by the Regional Councils of the RAAN, RAAS and AMUNIC, July to August, 2007
- 5. General review and approval on behalf of the National ForestCommission (CONAFOR), December 14, 2007
- 6. The presentation to the various delegates of the Citizen Power Cabinets, November 2007 to March 2008
- 7. A conciliation, alignment and adjustment of this forest policy with the Political Constitution of Nicaragua and with the policies, approved or driven by the Reconciliation and National Unity Government, was carried out from November 2007 to April 2008:
  - a) Food Security and Sovereignty policy and it's new proposal;
  - b) Territorial Reorganization Policy;
  - c) General Land Policy;
  - d) Hydrographic Basin Management Policy Proposal;
  - e) Nicaraguan Industrial Policy Proposal;
  - f) Nicaraguan Biodiversity Policy Proposal;
  - g) Nicaraguan Biotechnology Policy Proposal;
  - h) Access to Financing for the Rural Sector Policy Proposal;
  - i) Other environmental and rural policies propelled in 20017 and 2008

<sup>&</sup>lt;sup>57</sup> Decree Document available at:

http://www.inafor.gob.ni:8080/legislacion\_normas/PDF/Decretos/Politica%20Forestal%20de%20Nicaragua,%20Decretos/2050-2001.pdf Decree Document available at:

http://www.inafor.gob.ni:8080/legislacion\_normas/PDF/Decretos/Politica%20Forestal%20de%20Nicaragua,%20Decreto%2050-2001.pdf

8. In June of 2008 the National Forest Commission (CONAFOR), the highest forest sector consensus authority, approved the forest sector National Sustainable Development Policy of Nicaragua. This approval counted on the consensus and acceptance of the different sector and entities that were consulted<sup>58</sup>.

The main results and future steps of this process are:

- A broadly consulted forest policy that includes adjustments in the transversal guidelines of: I. Forest Governance, II. Decentralization and III. Territorial reorganization and of specific lines to the sector, such as: I. Access to resources, II. Forest promotion and, III. Community forestry y IV. Value chain coordination.
- 2 Each one of these guidelines were complemented by financing mechanisms and economic instruments, that should be driven and implemented by the institutions of the Nicaraguan States to fulfill the goal of sustainable development of the Nicaraguan forest sector.

The Government through its institutions will continue to promote within the different phases of the ENDE-REDD+ framework the following: I. Environmental and Forest Communication, Dissemination and Education, II. the construction of the National Forest Program (PFN), III. the development of Avoided Deforestation Initiatives, IV. the design of mechanisms that promote socioeconomic retributions for environmental services, V. the National Reforestation Crusade y VI. community forestry with forest sector and Citizen Power leaders, including groups of afro-descendants, indigenous peoples and ethnic communities

# Plans, programs and projects for the reduction of deforestation and forest degradation

The 69-2008 Presidential Decree: National Forest Sector Sustainable Development Policy of Nicaragua, published in the Official Gazette No. 03 of January 7, 2009, in Chapter V. on the Finance mechanisms and economic instruments guidelines, maadated in Article 23. Numeral 5. "Mechanisms for the reactivation and capitalization of the National Fund for the Environment (FNA) will be promoted, which will be administered by the Environment and Natural Resources Ministry to manage the environmental and capitalization services of the Forest Development National Fund (FONADEFO), appointed to the National Forest Institute (INAFOR), for the sustainable forest repositioning and management in the Nicaraguan hydrographic basins" mandates the continuation of the capitalization process of FONADEFO, as one of the financial mechanisms that the government will make available to the Nicaraguan people to tend to the requirements linked to production, protection and conservation of the forest ecosystem's goods and services.

Nicaragua, the competitive funds for Development Policies and Agricultural and forest Sector Strategies (PASA-DANIDA) and the Agricultural Technology Project of MAGFOR (PTA II BM).

<sup>&</sup>lt;sup>58</sup> The policy was managed and supported in a strategic alliance of the Program for the Sustainable Management of Natural Resources and Business Skills Development (MASRENACE/GTZ), Local Governance and Development Program (PROGODEL/GTZ), the Forest and Agricultural Biodiversity Project for Food Security of the Food and Agriculture Organization of the United Nations (FAO/FNPP), the Agency for the Development of Austrian Cooperation - PRODESOA (ADA), Rainforest Alliance (RA) – United States Agency for International Development (USAID), Forest Law Enforcement and Governance (FLEG/BM), Tropical Agronomic Research and Teaching Center (CATIE), Araucaria Project/MARENA, Sustainable Land Management Project (MST/MARENA), Executive Secretariat of the Central American Environment and Development Commission (CCAD), the Embassy of Brazil in

In Nicaragua, forest and environmental incentives have been applied, but in a localized way or by particular projects, in one territory, but the attempt here is to promote a mechanism of massive but guided coverage, in order to achieve an impact at a national level.

The Forest Grazing Support Fund - FONDOSILVA (1992-1997), (US\$2.0 million, with the financial support of the Swedish Development Agency, ASDI) The incentive and disbursement plan for energy and timber plantations, consists on delivering an incentive for each activity carried out on the farm. The project functioned with 30% of the plantation costs being covered by the producer and 70% by the Fund. The average size of the plantations was of 12 ha per producer, and the way to ensure the technical and training assistance services to producers, was to provide 15% for technical assistance and training through private advisors, that were complemented by the National Forest Services technicians.

The Forest Socio-environmental and development Program (POSAF 1996-2008), during its two phases, was conceived in the framework of the Forest Action Plan of Nicaragua PAFNIC, aimed at the country's priority basins, based on the forest development potential, as well as at a high population pressure, suffering rural poverty, and an accelerated deterioration of natural resources, which is reflected in the territories high vulnerability. It also promoted the implementation of management systems and models of cattle raising associated with the forest, among them, forest grazing, and natural regeneration management with cattle, as a forest coverage recovery process. This model is promising due to its low risk, low unit costs, easy adoption and faster results than other systems, such as the plantations system.

The Corazón Transfrontier Biosphere Reserve Project (GEF Funds, World Bank) is developing a valuable experience with the indigenous communities of the Caribbean Coast, under the protected areas jurisdiction. Along with other projects such as, PAGRICC MARENA BID, the araucaria project, the Marribios project, the integrated basin management project of Lake Apanás, ENEL BID GEF; the joint environmental window project PNUD MARENA and others.

To summarize, Nicaragua has experience in the use of forest socio-environmental incentives, with important lessons learned, that will be reintroduced in the ENDE in order to achieve higher efficiency and institutional sustainability of the instrument.

In so doing, it is important to recognize that the abovementioned incentives have been limited with the completion of the project and that the country has not been able to finance in a substantial and sustainable way a national mechanism for this subject area, even though it is well defined and is functioning. The aim with the ENDE strategy, is to institutionalize and standardize the incentive model in a sustainable manner through a Nicaraguan State mechanism. To this effect the existing legal framework, specific to the forest sector will be used.

Finally, to carry out the analysis of the direct and indirect causes of deforestation and degradation, as well as the strategic lines and actions to confront them, a process of information exchange, dialog and consultation with key stakeholders of the public and private sector has been developed, which includes authorities form the different levels (national, regional, municipal and territorial), forest owners, indigenous community leaders, academics of the sector, trade union representative, NGO's; taking into account the vision of the ancestral peoples, as well as a gender focus; creating the political, social and organizational base to respond to the guidelines of the preparation and development phase of the ENDE-REDD+ strategy.

Missing elements from these dialog, consultation and participation processes, will be developed in the R-package phase, with an emphasis on the social, environmental and indigenous peoples safeguards, through a process of previous, free and informed consent. Likewise, the results of this process will be

incorporated in the Environmental and Social Management Framework (ESMF), for monitoring and Control.

TABLE 20: Budget, Timeline and Activities Summary of the Assessment of Land Use, Forest Policy and Governance (Necessary Monitoring Activities)

		Estimated Cost (in US\$)				
Main Activity	Sub. Activity	2012	2013	2014	2015	Total
2a1. Detailed	Multi-temporal and multi-criteria					
analysis of the	analysis at a regional and territorial					
causes of	level, including onsite control.	\$200				\$200
deforestation	Result validation by experts and	<b>7200</b>				<b>7200</b>
and forest	institutions (meetings, workshops)	ćao				ćao
degradation (DD)		\$20				\$20
and its relative	Results validation of the analysis					
importance by	carried out at regional/territorial					
department	workshops with relevant stakeholders					
and/or zone	stakenoluers					
(RAAN, RAAS, the						
Segovias,						
Jinotega,		/ 7				
Matagalpa) prioritizing the						
direct and						
underlying	<b>Y</b>					
causes of DD			\$50			\$50
2a2. Key	1) Analyze the current land use		755			700
elements review	(according to the results in 2a1) and					
to formulate the	develop preliminary proposals					
ENDE strategy in	about the possible REDD+ strategy					
Nicaragua	measures, based on cost					
	opportunity studies; 2) Assess					
	possible conflicts and trade-offs					
	between the elements of an REDD+					
	strategy and the sectoral, national					
	and regional development					
	objectives in the country; 3)					
	evaluate the possible risks					
	associated to the measures		4.			
	proposed en the REDD+ strategy,		\$25			\$25
	3) Validate the results of the study					
,	with experts, relevant institutions					
	and national and regional		640			44.0
	stakeholders.		\$10			\$10
T	otal	\$220	\$85	\$0	\$0	\$305
National Government						<b>\$0</b>

FCPF	\$50	\$100	<b>\$0</b>	<b>\$0</b>	\$150
UN-REDD Program (if applicable)					\$0
Another Development Ally 1 (name)					\$0
Another Development Ally 2 (name)					\$0
Another Development Ally 3 (name)	\$170	-\$15	\$0	\$0	\$155

# 2b. REDD-plus Strategy Options

# Standard 2b the R-PP text needs to meet for this component: REDD-plus Strategy Options

The R-PP should include: an alignment of the proposed REDD-plus strategy with the identified drivers of deforestation and forest degradation, and with existing national and sectoral strategies, and a summary of the emerging REDD-plus strategy to the extent known presently, and/or of proposed analytic work (and, optionally, ToR) for assessment of the various REDD-plus strategy options. This summary should state: how the country proposes to address deforestation and degradation drivers in the design of its REDD-plus strategy; a plan of how to estimate cost and benefits of the emerging REDD-plus strategy, including benefits in terms of rural livelihoods, biodiversity conservation and other developmental aspects; socioeconomic, political and institutional feasibility of the emerging REDD-plus strategy; consideration of environmental and social issues and risks; major potential synergies or inconsistencies of country sector strategies in the forest, agriculture, transport, or other sectors with the envisioned REDD-plus strategy; and a plan of how to assess the risk of domestic leakage of greenhouse benefits. The assessments included in the R-PP eventually should result in an elaboration of a fuller, more complete and adequately vetted REDD-plus strategy over time.

Please note that, at this stage, the requirement is not to reach agreement on the REDD-plus strategy itself (as this would require analytic studies, consultations, etc., which are identified in the R-PP, but have not yet been carried out). However, if the national REDD-plus Strategy is already available, please provide it. Please provide the following information:

- A summary of preliminary REDD-plus strategy options in the space below, and a description of the process proposed for developing and assessing various strategy options (in three to six pages);
- The budget and funding request in Table 2b (detailed budget and funding data go in Component 5);
- If necessary, attach the work program and/or draft input to ToR for activities identified to be part of the REDD-plus Strategy as Annex 2b.

Add your description here:

# **ENDE-REDD+ Strategy Options**

# 1 General Aspects

The purpose of this sector is to describe a series of principles and fundamental routes that will guide the ENDE-REDD+ implementation process (in force) and/or that will confront the causes of deforestation and forest degradation in the country, and therefore, contribute to reduce its green house gases emissions; likewise, we describes the proposed options to implement ENDE-REDD+ in the future. These proposals must feed back during the broader dialog and consultation process that will be developed with the different sector and key national, territorial and community stakeholders in the R-Package phase

It is important to point out that the structures that will be used and the activities that will be developed within the ENDE\_REDD+ framework, are immersed and linked to the current lines of work of public entities that are directly or indirectly responsible for supporting the reduction of deforestation or forest degradation in the country. In the short, medium and long term, the future readiness and implementation of the ENDE-REDD+, based on the legal framework, will take into account the existing public and private structures, and in cases where it is necessary, the creation of new structures will be planned, that respond to the priorities of a national and sub-national ENDE-REDD+ outline, as mentioned in sections 1a, 1.b, 1.c.

There is an interest on the part of all the stakeholders involved to develop this national proposal that will influence in an effective way the productive processes, refurbishing them into systems that are sustainable and in balance with the environment. Because this has affected the productive capacity of natural resources, it has also affected the profitability and the capacity of agricultural activities, cattle raising activities and all other activities that are in some way related to natural resources, to generate wealth. To break this dynamic will require a clear, effective, broad and viable strategy to be carried out, and using as a starting point, the organizational capacity and the available human, technical and financial resources.

# Issues to consider in the Strategic Approach

Chapter 2a clearly addressed the multiple causes and complexity in dealing with the effects of deforestation and forest degradation in Nicaragua, issues arising from policies and laws with low levels of coordination, habits and customs derived from a culture focused on ancestral productive exploitation of natural resources without due attention to the consequences.

Furthermore, government entities' limited operational and technical capacity, and institutional vulnerability processes that add to the problem, a lack of a national vision and a social apathy, that effectively influence the origins of the problem which is also fueled by economic, political, and social disadvantages among others. This necessarily forces us to think that a strategic approach should focus actions on reversing socio-cultural processes, both institutionally as well as within the population, generates the greatest impact with the least investment possible, and initiates a process of transformation that starts from the current situation and leads to the desired situation, strategic in its approach, but with the ability to be easily implemented so it can be adopted by the participating institutions and also be accepted by the general population.

The strategic approach focuses on sustainable livelihoods resources for the resolution of root causes that have a positive multiplier effect on the network of causes and effects, assuming the challenge of coordinating what is being proposed and what is already being done in terms of ENDE-REDD+, reverse the vision of the forest uses, and the use and management of natural resources to their benefit and to better take advantage of them, without affecting their integrity in the future.

A set of strategic options have been created that emerge from the causes previously identified (in section 2.a), advantageously selected to have a larger impact on the reduction of deforestation and forest degradation in the future, and ensure the sustainability of this reduction. The approach proposes an institutional reorganization and institutional strengthening, that initially prioritizes and focuses its activities on having an impact on territories that have been affected the most, that will allow a reversal of the current production dynamic, that focuses its attention on improving and taking better advantage of resources, with a focus on economic profitability according to general social and environmental needs.

In the guideline design we shall consider attacking the causes, with an emphasis on activities that have a larger impact on deforestation and forest degradation, confronting them from different angles according to their complexity. A case in point is cattle raising which, given its level of impact in the country and the origin of it causes, its negative effects will be confronted through the adjustment and alignment of the regulatory policy framework, the restructuring of the production systems, the development of incentives for the protection, conservation and soil use change, strengthening the commercial networks and value chains, and the improving territorial governance.

#### The approach suggests the following guidelines:

# 1. Strengthen the institutional capabilities and the governing forestry structures (national, regional, municipal and indigenous territories)

From here we propose attacking the institutional weaknesses in an integral manner, creating technical and human capacity that allow for an effective implementation of the policy, regulatory and normative framework at a national level, with a territorial focus<sup>59</sup>. This process emerges from the involvement of entities and organizations involved at the different organizational levels, proposed in the institutional arrangements described in section 1.a., to carry out an alignment process between the real institutional capabilities - technical and human - and the achievements anticipated from the policies, programs and activities.



Figure 11: Strategies and operations alignment in the implementation of ENDE-REDD+ for Nicaragua

The search for a political, normative and regulatory balance to reduce the effects of agriculture and cattle raising as the main activities that cause deforestation and degradation is necessarily implicit in this process.

\_\_\_

<sup>&</sup>lt;sup>59</sup> Taking into account some of the elements of the territorial, multidimensional, multi-sectoral focus, human, social and natural capitalization, urban-rural coordination, territorial value added, territorial differentiation and lastly territorial coordination.

Part of the institutional strengthening process entails the development of activities designed to ensure economic operability, identify institutional budgetary gaps and develop the strategic actions that ensure that the missing resources will be obtained through different means of financing.

It also suggests promoting changes in the taxation measures that currently promote extensive agricultural activities in the agricultural frontier zones.

#### **Strategic Actions**

# a. Carry out an organizational study and articulate a strategic plan for each key institution for the ENDE-REDD+ strategy

Through these studies we aim to measure the real and necessary capabilities to provide optimal and sustainable services that includes social and environmental safeguards from each of the institutions involved, in order to effectively develop strategic plans that are properly coordinated with institutional activities which are complementary and have the same objectives.

# b. Broaden the institutional territorial coverage

Develop the capability to offer institutional coverage at a national level, starting with a territorial prioritization, and centralizing operation in order to optimize resources. All the institutional gaps related to improper practices that promote illegal timber and land trafficking, will be corrected.

Promote the improvement of inter-institutional coordination between relevant public services and between the private sector and public institutions. Strengthen the dialog between multiple stakeholders and their management capabilities through the GOFO platforms or other consensus entities (CONAFOR, among others).

The necessary action to strengthen the establishment of a grievance and complaints mechanisms will be carried out, in order for the general population to be able to report deforestation or forest degradation actions.

Broadening the coverage makes it necessary to have technical training of personnel, as well as establishing automated information databases that allow to maintain a fluid and current communication on all the activities developed, as well as new development technologies that can be implemented, making it necessary to also create the skills and knowledge necessary for the use of these new technologies.

# c. Strengthen the institutional capabilities for a transparent management of economic resources

The results of an organizational study will allow us to obtain information on the budgetary gap for the proper functioning and economic sustainability of the institutions. From here an economic sustainability strategy will be developed that ensures the resources for operational capacity and proper organizational performance, and the development of capabilities to formulate and manage proposals that will lead to access to resources that can fill the budgetary gaps.

#### **Draft document**

TABLE 21: Strengthen the institutional capabilities and the governing forestry structures (national, regional, municipal and indigenous territories)

Ctratagia Actions	Activities	Deeneneikle				Peri	iod			
Strategic Actions	Activities	Responsible	2012		2012 2013		3 2014		20	15
			ı	II	ı	II	ı	II	ı	II
Carry out an organizational study and	Organizational Studies on Level 1 authorities							7		
articulate a strategic plan for each key institution for the ENDE-REDD+ strategy	Develop institutional strategic plans on Level 1 authorities									
<u></u>	Strengthen the dialog between multiple stakeholders and their management capabilities through the GOFO platforms or other consensus entities (CONAFOR, among others)									
Broaden the institutional territorial coverage	Establish an institutional performance monitoring system.									
tomena oo torago	Broaden the institutional coverage of technical equipment, means and facilities.	<b>Y</b>								
	Establish a grievance and complaints mechanism for deforestationa and forest degradation.									
Strengthen the institutional capabilities to manage economic resources	Training in management and institutional sustainability development strategy formulation.									

# 2. Adjustment and alignment of the political and regulatory framework

The aim here is to increase the impact capacity that government authorities have, from the logic from which they act to the dimensions of responsibilities they hope to carry out. This entails reviewing policies, resizing the scope in accordance with insitutional capabilities, and strategically complement them, allowing institutions to act in different ways, but with a common direction. From here we hope to strengthen the monitoring and control capabilities for policy and program compliance of each institution, and include in the analysis of personnel performance, the levels of compliance and non-compliance of their results.

Have an impact on the institutional policy orientation, in how they affect the reduction of deforestation and environmental degradation, broadening their impact on agricultural and cattle raising activities. Redirect growth towards exports including improving productivity, mechanization and increasing the value of primary production that is based on cheap labor. Review and redefine rules or policies that promote in an indirect way the growth or broadening of the agricultural or cattle raising activities, whether because they are exonerated or because they are economically encouraged.

Act upon the regulatory mechanisms by simplifying their procedures and guiding their effect and direct it towards development. Change rules and regulations that in their attempt to control economic activities, they hinder their progress or implementation.

## **Strategic Actions**

a. Strengthen the analytical capabilities of the production cabinet members particularly those of level one

Carry out workshops and seminars that include exercises that develop the skills necessary to identify key development factors or strategic activities that will have a multiplier effect on State interventions. This process will involve politicians and State personalities who have a large impact on decision making, so they will include the topics related to conservation and protection of forests in their agendas.

b. Adaptation of credit policies to encourage forest investment and to discourage agricultural activities in conservation areas.

Laws, rules and regulation adjustment proposals will be prepared, once these have been studied as well as their impact on the deforestation and forest degradation factors. New policy proposals that increase productivity and that generate social wealth will be proposed, in areas with production intensification and pressure on natural resources with an emphasis on activities that have a larger impact on deforestation and forest degradation, as is the case with extensive cattle raising.

c. Improve the environmental forest management regulation and control systems and instruments (independent monitoring).

Studies and consultations will be carried out which will allow to identify the weaknesses in the regulation and control instruments of forest management and the necessary activities will be carried out to create institutional and human capabilities to implement the instruments developed.



#### **Draft document**

TABLE 22: Adjustment and Alignment of the regulatory framework

Strategic Actions	Activities	Responsible	Period							
			20	12	201		2013 201		20	15
			-	Ш	Τ	Ш	1	Ш	1	II
Strengthen the analytical capabilities of the production	Workshops and seminars to develop tactical and strategic capabilities at level 1						1			
cabinet members particularly those of level one	Fora and discussion areas for the design, enrichment and inclusion of environmental topics in the politicians agenda.									
Adaptation of credit policies to encourage forest investment and to discourage agricultural activities in conservation areas.	Carry out studies and prepare proposals for change and improvement of credit laws, rules and regulations.						,			
	Workshops on validation and consensus of the proposed changes and improvements of credit laws, rules and regulations.			J						
Improve the environmental forest management regulation and control systems and instruments (independent monitoring).	Study to identify weaknesses and strengthen the forest management control and regulation tools									

# 3. Restructuring of the agricultural, livestock and forest production systems with a focus on adapting to climate change

This guideline is focused on the conservation and reahbilitation of agro-ecosystems, through the following models i) Forest Management Systems. The sub-systems include natural pine forest management, broad-leaf forest management and the management of the natural regeneration of both types of forests, ii) Forest grazing systems; sustainable extensive cattle raising, improved cattle raising, natural broad-leaf forest grazing and natural pine forest grazing, iii) Agro-forest Systems: improved sustainable agriculture, improved traditional agriculture, eco-forest coffee and cocoa and iv) Forest Plantation Systems: pine plantations, broad-leaf-energy plantations, broad-leaf timber and those of multiple uses.

Promotion and research activities of technologies that, though agriculture and cattle raising, will improve the productivity of the soil, increase the diversified production of biomass, which will be incorporated into the diet of production animals, increasing their productivity and reducing the costs of production, and therefore having a positive effect on the areas profitability. Redirect the focus of how production systems are managed by strengthening the sustainable business model with a focus on the environment.

This restructuring process will be accompanied by an induction and awareness process in order to influence and generate, in a systematic way, changes in productive habits and customs that have greatly damaged the production capacity of the soil and the natural regeneration systems, as is the case with cattle raising and migratory agriculture. Every available means of communication will be used, combining messages on the virtues of technology promoted along with the direct and indirect benefits they provide. This activity will be supported by an increase in the regulation and control

mechanisms to directly influence the sectors that promote migratory agriculture, this way affecting their ability to expand, so that production intensification becomes their only option.

During this process the alignment of existing and new incentive programs will be promoted, for the most affected territories and for the sectors that lag behind the poverty sector, which are sent to invade forested areas as an expansion mechanism. This will allow to create effective productive options that will respond to the needs of these vulnerable sectors, while trying to reduce the social pressure generated by the strict and rigorous implementation of resource use rules and regulations, especially in sensitive areas that are of interest to the entire nation, redirecting the expansion of the agricultural frontier, intensifying cattle raising, and ensuring the conservation and recovery of forest areas.

#### **Strategic Actions**

# a. Agricultural and forest technology research, innovation, rescue and development

Form strategic alliances with reserarch centers and universities so they will focus on creating high productive value and low cost technologies. The agricultural and forest technology advances will be reintroduced, the rescue of good practices will be promoted, especially those that increase soil coverage, improve its physical and biological structure, and those which use the tree in their practices. Support the improvement of the means of technology research and development, the development of research capabilities at a local level, as well as support to implementation methods. Support initiatives that promote the generation of co-benefits of the forest that include forest biodiversity; carry out studies that benefit the management of natural regeneration for the recovery of forests affected by hurricanes; emphasize the creation of technologies the intensify cattle raising and at the same time improve soil use in this activity.

#### b. Knowledge management

Design a strategy that allows an effective adoption of technologies mainly in the cattle raising sector; introduce a new business focus in agricultural, livestock and forest activities. Promote the development of production capabilities of the means of production (soil) and the business variables that affect profitability and cost reduction. Make use of training styles and methods that combine theory and practice, and that clearly identify the economic value that technology represents for those who use it. Carry out and effective rapprochement of the research and development sectors with the agricultural production sector.

Support the establishment of regional forestry extension programs with a promotion focus in ENDE-REDD+ priority areas; develop extension plans and establish technical teams in ENDE-REDD+ priority areas. Support the establishment of regional and national programs to prevent and fight forest fires, forest plagues and climate risks.

#### c. Dialog and Environmental Awareness

Carry out awareness campaigns; create awareness; discussion fora, workshops and seminars, and mass media campaigns; carry out systematization studies of successful practices in forest conservation and protection; promote the generation of forest by-products; and present all the possible profitable and sustainable business alternatives that can be derived from the forest, nature and its scenic beauty.

Develop specific programs for REDD+ priority areas (documents, guides, meetings, workshops). Awareness and training campaigns for relevant stakeholders, including the agricultural and livestock sector.

The dialog and awareness programs should prioritize themes with an emphasis on cattle raising and agricultural activities which allow the restructuring and improvement of soil use in these activities to be effective.

# d. Promote territorial reorganization

Begin by generating OT techniques proposals, considering especially the areas with high REDD+ potential, developing a technical proposal validation process with key stakeholders at a national and territorial level. Support the implementation of laws and policies that complement and promote the reorganization of soil use and its effective exploitation balanced with the environment; coordinate with authorities that promote and implement activities to reduces environmental risks; and support the development of inter-institutional plans to implement activities that promote territorial reorganization.

# **Draft document**

TABLE 23: Restructuring of the agricultural, livestock and forest production systems with a focus on adapting to climate change

Stratagia Astiona	Activities	Daananaihla				Per	iod			
Strategic Actions	Activities	Responsible	20	12	20	13	20	)14	20	15
			T	II	ı	II	ı	II	I	II
Agricultural and forest technology research, innovation, and development	Modeling of physical and chemical soil variables in productive areas to influence the reduction of the agricultural frontier.  Development, validations and adaptation of natural resource	Q A								
development	management methodologies and technologies.									
	Development of specific programs for ENDE-REDD+ priority areas (documents, guides, meetings, workshops).	<b>&gt;</b>								
	Development of forestry extension plans (brochures, manuals, pamphlets with a gender, multiethnic and multilingual focus).									
Knowledge management	Feasibility studies to establish a community extension system for ENDE-REDD+ areas (pilot areas).									
	Development of a productive model for tropical wetlands, and training methods for its use and technological management									
	Carry out experience exchanges and establish demostration plots.									
Dialog and Environmental Awareness	Awareness and training campaigns for relevant stakeholders, including the agricultural and livestock sector on preventing and fighting forest fires, forest plagues and climate risks.									

	A 41 141			Period		
Strategic Actions	Activities	Responsible	2012	2013	2014	2015
	Awareness fora, discussion dialogs, workshops and mass media campaigns; on the use of natural resources and environmental conservation					
Promote territorial	Generate OT technical proposals considering especially the areas with high and very high ENDE-REDD+ potential (studies, consultations)					
reorganization	Validation of technical proposals by key stakeholders at the territorial and national levels (workshops, meetings)					

# 4. Development of incentives that will lead to the protection, conservation and changes of soil usage

These guidelines will be complement by the technology transfer guidelines, and will aim to ensure the economic resources for the implementation of the technologies proposed in guideline 2; establish alliances and conventions with financing authorities and with execution programs that count on resources for this purpose; support design and improvement processes of incentive delivery mechanisms, ensuring that these arrive in an effective manner without incurring additional costs that may affect their implementation.

Ensure the incentives are properly used by the beneficiaries, by developing control and monitoring mechanisms to accompany their implementation; support all activities that bring the financial and productive sectors closer, verifying that this rapprochement is beneficial to both parties.

Promote activities that promote the demand for new agricultural products or that redirect rural economic activities to new ways of generating income, such as rural and agro-ecological tourism or tourism in general, for both national and international visitors. Establish alliances with agencies that promote these activities and develop mechanisms so their activities can be more effective. Support the review and improvement of the policies, rules and regulations of this sector that will help it be more dynamic and develop higher demand of tourist services, as well as bring them closer to the new supply generated in the different rural sectors of the country.

Support the activities designed to ensure incentives or payments for environmental services, develop organizational mechanisms, procedures and structures that allow effective access to these resources and that these resources reach the interested sectors.

Support the development of a national level outline of direct incentives for forest protection and conservation measures that promote ENDE-REDD+, its measures, and activities, to ensure the establishment of payments for environmental services in the country and facility access to these payments to priority sectors.

#### **Strategic Actions**

# a. Develop financial incentive mechanisms

Promote dialogs with the financial sector, government authorities and micro-finance sector to design and validate mechanisms that ensure the access to incentives to priority productive sectors like cattle raising, as well as in established forest areas, where studies that allow the implementation of pay per environmental services will be carried out. Restructuring of the production systems with a stronger emphasis on the cattle raising systems and access to resources for these objectives.

# b. Broadening the financial institutions structures

Support the improvement of financial services, in access and cost to the ENDE-REDD+ priority sectors; create the necessary structures to ensure financial incentives in ENDE-REDD+ interest zones and that will have a larger impact on cattle raising, agricultural and forest production; support the creation of structures that allow access to financial resources directed towards payments for environmental services and make sure these reach the interested sectors.

# c. Implement the forest environmental voucher

This voucher system will aim to reduce deforestation and forest degradation and to generate environmental goods and services, with an emphasis on indigenous peoples and areas with high levels of poverty. Some of the eligible activities include:

- Emissions reduction due to deforestation
- Emissions reduction due to degradation
- Forest carbon stock conservation
- Capture and improvement of carbon stock through forest sustainable management.
- Increase carbon stocks
- Biodiversity Conservation
- Water Conservation
- Scenic beauty and historical site conservation.

This voucher system is composed of income or vegetative or non vegetative materials, technical assistance and training; monitoring and control expenses. The labor for voucher implementation, will be supplemented by the participating family. The voucher can be applied in two ways: an individual voucher and a communitarian voucher aimed at indigenous populations. In the annexes we present the implementation of the forest environmental voucher in more detail.

#### **Draft document**

TABLE 24: Development of incentives that will lead to the protection, conservation and changes of the soil usage

Strategic Actions	Activities	Responsible				Peri	od			
			20	12	20	13	20	14	20	15
			ı	Ш	1	=	_	II	1	II
Davalan financial	Experience systematization study at a national and regional level on forest incentives and an outline proposal outline adapted to the conditions in Nicaragua.									
mechanisms study I	Validation and adjustment of the results of the study by institutional representatives and relevant stakeholders (incl. dissemination material production).									
	Design of economic and environmental incentive mechanisms for forests									
Broadening the financial institutions structures	Build a structure to recognize ecosystem services.	0 >								
Implement the forest environmental voucher	Deliver vouchers for deforestation and forest degradation reduction									

# 5. Strengthen the commercial framework and value chains of the farming and forest products

This guideline aims to complement activities geared towards restructuring the productive systems. Support increasing income through access to better paid markets, allowing for the creation of capital, development of more sustainable ways of life, including agricultural, cattle raising and forestry activities. Allow the development of products that have their origin in the forest, from their identification, access and development of markets for those products.

Create business models and plans that allow for vertical movement in the agricultural, cattle raising and forest product chains. Promote the opening of local consumption markets and their diversification.

Promote the development of local structures that allow for improved access to better paid markets, that define the economic interests of the least protected productive sectors and allow for a better integration of the productive families into the commercial dynamic.

Promote access and development of products and markets of perennial crops such as cocoa, coffee, fruit, etc. Develop business models and plans in order to industrialize agricultural, livestock and forest products.

#### **Strategic Actions**

# a. Market research, access and development

With this activity we hope to effectively influence the productive diversification and restructuring processes, generating new demand for agricultural products that use a limited space for their production and have a high nutritional value. We will take advantage of the programs of this nature already carried out by the government, as well as any other alternatives that will generate new supply of agricultural products, create new markets for these new products, establish alliances with interested sectors, such as tourism, education and private businesses, to obtain their support and favor for this proposal. These activities should include, fairs, campaigns, training to facilities to improve supply and introduce new nutritional alternatives.

Studies will be carried out to identify potential markets and to identify new agricultural, livestock and forest products. Successful experiences of inserting agricultural and forest products to better paid markets will be reintroduced, and the development of new products, that don't damage the environment during production and that can protect it will also be promoted.

#### Create and strengthen organizational structures with a business focus

Support, with counseling, training and carrying out marketing studies and strategies, the management processes, market identification, new product development, insertion strategies definition, growth or expansion of national and international markets of the organizational structures formed by agricultural, livestock or forest sectors.

# b. Small scale development of the agro-industrial sector

This activity anticipates advancing up the cattle raising and forestry chain, create the basis for industrialization, provide economic support to the promoted organizational structures which will allow them to strengthen and continue moving forward.

#### **Draft document**

TABLE 25: Strengthen the commercial framework and value chains of the farming and forest products

Strategic Actions	Activities	Responsible				Pe	riod				
			20	12	20	13	20	14	20	15	
			ı	II	_	II	-	II	ı	II	
	Studies for the development of products and markets for non-traditional agricultural and forest products										
Market research, access and development	Reintroduce successful experiences in business negotiations of non-traditional agricultural and forest products										
	Training and skill development strategic for the insertion of new agricultural and forest products to conventional markets										
Create and strengthen organizational	Organizational, negotiation and successful business proposal modeling training workshops and seminars										
structures with a business focus	Develop capabilities to create marketing strategies, as well as design and implement business proposals.										

	Support the strengthening and creation of communal organizational structures to commercialize and industrialize agricultural and forest products.					
Small scale	Support inclusive, profitable business design and modeling, which wil allow access to secure financing sources					
development of the agro-industrial	Create agricultural and forest product processing capabilities at a small scale					
sector	Support the development of capabilities to compete in a globalized markets and support the development of a business vision					

# 6. Improve the territorial governance and support the legislation processes of indigenous territories

This guideline focuses on attacking the problems related to territorial governance, especially in the autonomous regions of the Caribbean, RAAN and RAAS. Reverse the migration to forested land, reconvert the production systems by focusing their activities on increasing their productive capacity, developing profitable and sustainable economic activities that generate wealth and reverse the decapitalization of natural resources in the zone.

Promote the participation of the indigenous peoples in decision making, develop business and leadership capabilities that allow to strengthen the use and management of natural resources, specially the forest.

Support the development of new economic alternatives, promote activities like ecotourism, natural scientific tourism, and the industrialization of agricultural products. Support territorial restructuring allowing for a better use of resources, fight poverty by developing productivity, restructuring the productive systems and discourage in different ways the interest and need to search for new land with fertile soil and the space to establish agricultural and cattle raising activities.

# **Strategic Actions**

# a. Institutional strengthening of the forest governance structures (CCF-A)

Strengthen forest governance spaces in the RAAN Dividing the governance structures (CCF-A) by municipalities and territories will facilitate the discussion and consensus between forest sector stakeholders, as well as their communities. Coordinate activities to improve territorial coverage by the entities that govern them (INAFOR, MARENA, MAGFOR), and those that control and prosecute forest crimes and illegal activities (police, army, PGR, Attorney General); consolidate the forum where forestry regulations are generated and promote activities that influence regulation and control agricultural and cattle raising activities, reorienting the focus of the intervention towards the main problems of deforestation and forest degradation.

#### b. Detain the expansion of the agricultural frontier

Develop production restructuring proposals with a stronger emphasis on extensive cattle raising, adapting their practices to the soil dynamics in humid tropical climates, focused on improving the productive capacity of the soil, improving its fertility and protecting it from the loss and impact caused by different natural and human factors. Promote the establishment of agro-ecological systems and practices that are in balance with the environment. Identify and develop different environmental services derived from the forest ecosystems. Promote the recovery and management of forests in and outside of indigenous territories. Promote the market access of forest products and the development of economic activities that use resources other than wood (tourism, fruit, bark, sap, biomass, etc). Institutionalize the forest regulation plan in the RAAN. Regulate and plan new human settlements.

# c. Strengthen Territorial Governments (GTI)

Strengthen the official, single and unitary participation of communal and territorial governments in policy relations and decision making. Strengthen the principles that guide the government and the administration of the indigenous territories such as democracy, autonomy, multi-ethnicity, multiculturalism, self determination, solidarity, equality, respect the memory of our ancestors, no religious discrimination, territorial development, unity and constant communication between the communities. Strengthen the integration of indigenous communities based on their territories and the historical alliances between them .

# d. Strengthen the land ownership and reorganization systems in conflict areas.

Strengthen the delimitation and titling process in coordination with CONADETI, among other territorial stakeholders. This activity is related to the current titling and reorganization process developed in the country, mainly in the Autonomous Regions of the Caribbean.

## **Draft document**

TABLE 26: Improve the territorial governance and support the legislation processes of indigenous territories

						Per	iod			
Strategic Actions	Activities	Responsible	20	12	20	13	20	14	20	15
			ı	II	I	II	ı	II	I	II
	Develop per territory a base-line study, regulations, consultations and validations									
	Legal and institutional feasibility study for the implementation of ENDE REDD									
Institutional strengthening	Create the organizational technical authorities to implement ENDE REDD									
of the forest governance structures (CCF-A)	Create rules, procedures, mechanisms and operations.									
	Strengthen the executive technical authorities as well as their equipment/procurement.									
	Skills workshops for the CCF-A members and the authorities involved									

						Perio	od		
Strategic Actions	Activities	Responsible	20 <sup>-</sup>	12	201	3	2014	20	15
	Train territorial and communal leaders, and later create carbon monitoring commissions in the territories.								
	Diagnose and create a base line to develop a forest regulation plan for the Region.								
Detain the expansion of the agricultural frontier	Review and adopt Nicaragua's agricultural productive policies aimed at the Autonomous Regions.			_					
	Train producers and indigenous territories in sustainable natural resource management and in agricultural and livestock production systems								
	Strengthen regional institutions, such as regional government, office of the Mayor and indigenous territorial governments (GTI), in management and organizational skills.								
Strengthen Territorial Governments (GTI)	Implement mediation and support strategies between the indigenous territories and the settlers, with previous, free and informed consent.	<b>Y</b>							
	Construct a base line of the primary needs of the GTI.								
	Strengthen the territorial structures (leadership, conflict resolution, community management, among others)								
Strengthen the land ownership and	Management and study for the reorganization of indigenous territories								
reorganization systems in conflict areas.	Strengthen the delimitation and titling process in coordination with CONADETI, among others.								

# **Risk Analysis**

In the REDD+ concept, the emphasis on the sale of carbon stocks in the market comes with a warning of possible negative consequences for the poorest populations because this procedure becomes a speculative process that renders the rural forest communities even more (economically) vulnerable, due to the lack of management culture and insufficient local, administrative, technical and development capabilities. Furthermore it doesn't guarantee the conservation of the resource, given that the contract system presupposes indebtedness and carries the risk of possible land confiscation due to non-compliance. It is believed that rural and indigenous communities would be on the losing end of a REDD mechanism that involves a commitment to not use/touch the forest, because this would mean pawning their forests and this is a condition they are not capable of complying with. The result would be the loss of their forests to large transnational companies with power an knowledge of the international trade model.

Some of the stakeholders involved consider the current REDD mechanism to be a reductionist and monothematic proposal, because it is considered a trade mechanism and linked solely to carbon stock, and therefore does notes not take into account the multi-functionality of the forest nor an understanding of the indigenous territorial rights.

To minimize the identified and unidentified risks, workshops in the SESA framework will be carried out, to be incorporated in the social and forest management framework.

Starting with the implementation of the strategic guidelines, their possible risks will be analyzed from the different spheres of intervention, such as political and socio-economic, and determine from there the risks involved in its implementation. See the following table.

TABLE 27: Risk Analysis for the ENDE-REDD+ Strategy Implementation for Nicaragua

Strategic Guideline	Root cause it will tackle	Level of political risk	Level of economic risk	Level of social risk	Implementation feasibility
Strengthen the institutional capabilities and the governing forestry structures (national, regional, municipal and indigenous territories)	Institutional weakness	Medium-High	Medium	Low	High
Adjustment and Alignment of the regulatory framework	Weakness of the regulatory framework	Medium-High	Medium-High	Low	Low
Restructuring of the agricultural, livestock and forestry production systems	Technological weakness	Medium-High	High	High	High
Development of incentives that will lead to the protection, conservation and changes of the soil usage	Financial weakness	Medium	Medium	Low	Medium
Strengthen the commercial framework and value chains of the farming and forest products	Socio-economic weakness	Medium-High	High	Low	Medium
Improve territorial governance and support the regulation processes in indigenous territories	Territorial Institutional weakness and social environmental participation	Medium	High	Low	High

The exercise supposes a political and economic scenario in which the risk is medium to high, due to the complexity of obtaining institutional or sectoral consensus, and the resource investment from all levels. This is considered in the strategy and during the readiness phase, where an agreement must be reached in order for this risks to be minimized. For the implementation it is important to consider that guidelines 1, 2 and 6 will be presented as the main axis for the success of the strategy because they focus on tackling the root causes, mainly from the vision, capacity and perception of the members that are within the institutions, and who in some way may hinder the proper development of these institutions. That is why the strategy integrates a strong development of this capital as well as the awareness and a better understanding of the surroundings and interpersonal relationships.

TABLE 28: Activity, Timeline and Budget Summary for component 2b

Strategic Actions	Activities	Estimate	d Cost	(in thou	sands o	f US\$)
		2012	2013	2014	2015	Total
Carry out an organizational study and	Organizational Studies on Level 1 authorities	\$54				\$54
articulate a strategic plan for each key institution for the ENDE-REDD+ strategy	Develop institutional strategic plans on Level 1 authorities	\$45				\$45
	Strengthen the dialog between multiple stakeholders and their management capabilities through the GOFO platforms or other consensus entities (CONAFOR, among others).	\$60		R		\$60
Broaden the institutional territorial coverage	Establish an institutional performance monitoring system.	\$30	\$30	\$30	\$30	\$120
	Broaden the institutional coverage of technical equipment, means and facilities.	\$250	\$110	\$110	\$110	\$580
	Establish a grievance and complaints mechanism for deforestationa and forest degradation.		\$200			\$200
Strengthen the institutional capabilities to manage economic resources	Training in management and institutional sustainability development strategy formulation.			\$10		\$10
		\$439	\$340	\$150	\$140	\$1,069
Strengthen the analytical capabilities of the	Workshops and seminars to develop tactical and strategic capabilities at level 1		\$5	\$5		\$10
production cabinet members particularly those of level one	Fora and discussion areas for the design, enrichment and inclusion of environmental topics in the politicians agenda.	\$5	\$5	\$5		\$15
Adaptation of credit policies to encourage	Carry out studies and prepare proposals for change and improvement of credit laws, rules and regulations.	\$8				\$8
forest investment and to discourage agricultural activities in conservation areas.	Workshops on validation and consensus of the proposed changes and improvements of credit laws, rules and regulations.		\$10	\$10	\$5	\$25
Improve the environmental forest management regulation and control systems and instruments (independent monitoring).	Study to identify weaknesses and strengthen the forest management control and regulation tools	\$15				\$15

		\$28	\$20	\$20	\$5	\$73
Agricultural and forest technology research, innovation, and development	Modeling of physical and chemical soil variables in productive areas to influence the reduction of the agricultural frontier.	\$100	\$100			\$200
	Development, validations and adaptation of natural resource management methodologies and technologies.		\$60	\$60		\$120
	Development of specific programs for ENDE-REDD+ priority areas (documents, guides, meetings, workshops).	\$40				\$40
	Development of forestry extension plans (brochures, manuals, pamphlets with a gender, multiethnic and multilingual focus).	\$5	\$5	)>	\$5	\$15
Knowledge management	Feasibility studies to establish a community extension system for ENDE-REDD+ areas (pilot areas).	\$100	\$100	\$100	\$50	\$350
	Development of a productive model for tropical wetlands, and training methods for its use and technological management	\$10			\$5	\$10
	Carry out experience exchanges and establish demonstration plots.		\$5	\$5	\$5	\$15
Dialog and Environmental Awareness	Awareness and training campaigns for relevant stakeholders, including the agricultural and livestock sector on preventing and fighting forest fires, forest plagues and climate risks.	\$40	\$40	\$40	\$40	\$160
Awareness	Awareness fora, discussion dialogs, workshops and mass media campaigns; on the use of natural resources and environmental conservation	\$10	\$10	\$10	\$50 \$5	\$30
Promote territorial	Generate OT technical proposals considering especially the areas with high and very high ENDE-REDD+ potential (studies, consultations)	\$100	\$100	\$100		\$300
reorganization	Validation of technical proposals by key stakeholders at the territorial and	\$50	\$50	\$50		\$150

		\$455	\$470	\$365	\$100	\$1,
	Experience systematization study at a national and regional level on payment for environmental services and forest incentives, and an outline proposal adapted to the conditions in Nicaragua.		\$25			\$:
Develop financial incentive nechanisms	Validation and adjustment of the results of the study by institutional representatives and relevant stakeholders (incl. dissemination material production).		\$30			\$:
	Design of economic and environmental incentive mechanisms for forests	\$16		Q-		\$1
Broadening the financial institutions structures	Build a structure to recognize ecosystem services.	\$50	\$50	<b>)</b>		\$1
Implement the forest environmental voucher	Deliver vouchers for deforestation and forest degradation reduction			\$500	\$500	\$1,0
		\$66	\$105	\$500	\$500	\$1,
	Studies for the development of products and markets for non-traditional agricultural and forest products	\$6	\$6	\$6	\$6	\$2
Market research, access and development	Reintroduce successful experiences in business negotiations of non-traditional agricultural and forest products	\$4	\$4			\$
	Training and skill development strategic for the insertion of new agricultural and forest products to conventional markets	\$10	\$10	\$5		\$2
	Organizational, negotiation and successful business proposal modeling training workshops and seminars	\$5	\$5	\$5		\$1
Create and strengthen organizational structures with a business focus	Develop capabilities to create marketing strategies, as well as design and implement business proposals.		\$6	\$6	\$6	\$1
The districts	Support the strengthening and creation of communal organizational structures to commercialize and industrialize agricultural and forest products.	\$18	\$18			\$3
	Support inclusive, profitable business design and modeling, which will allow access to secure financing sources	\$5	\$10			\$1
Small scale development of the agro-industrial	Create agricultural and forest product processing capabilities at a small scale		\$10	\$5		\$1
sector	Support the development of capabilities to compete in a globalized markets and support the development of a business vision		\$15	\$10	\$10	\$3
		\$48	\$84	\$37	\$22	\$1

	Develop per territory a base-line study, regulations, consultations and validations	\$24	\$30			\$54
	Legal and institutional feasibility study for the implementation of ENDE REDD	\$10				\$10
	Create the organizational technical authorities to implement ENDE REDD	\$4			,	\$4
Institutional strengthening of the forest governance	Create rules, procedures, mechanisms and operations.	\$4	\$4			\$8
structures (CCF-A)	Strengthen the executive technical authorities as well as their equipment/procurement.	\$20	\$30			\$50
	Skills workshops for the CCF-A members and the authorities involved		\$10	\$10		\$20
	Train territorial and communal leaders, and later create carbon monitoring commissions in the territories.			\$15	\$10	\$25
Detain the expansion of	Diagnose and create a base line to develop a forest regulation plan for the Region.	\$6				\$6
the agricultural frontier	Review and adopt Nicaragua's agricultural productive policies aimed at the Autonomous Regions.	\$4	\$4			\$8

# 2c. REDD-plus Implementation Framework

Standard 2c the R-PP text needs to meet for this component: REDD-plus Implementation framework:

Describes activities (and optionally provides ToR in an annex) and a work plan to further elaborate institutional arrangements and issues relevant to REDD-plus in the country setting. Identifies key issues involved in REDD-plus implementation, and explores potential arrangements to address them; offers a work plan that seems likely to allow their full assessment and adequate incorporation into the eventual Readiness Package. Key issues are likely to include: assessing land ownership and carbon rights for potential REDD-plus strategy activities and lands; addressing key governance concerns related to REDD-plus; and institutional arrangements needed to engage in and track REDD-plus activities and transactions.

### Please provide the following information:

- Summarize the relevant information and ideas on your REDD-plus implementation framework in the space below (in three to six pages);
- Fill in the budget and funding request in Table 2c (the detailed budget and funding data go in Component 5);
- If necessary, attach the work program or draft input to ToR as Annex 2c.

Add your description of key REDD-plus implementation issues and questions here:

# **REDD-plus Implementation Framework**

# 1. Process Description

In this component we describe in a general way the carbon rights, the benefits and co-benefits of the forest, land rights and institutional arrangements that will make it possible to distribute the benefits from reducing them.

The mechanisms that ensure the implementation of the strategic guidelines defined in component 2b will be defined, as well as the governance arrangements, that are credible and transparent, and the institutional, economic and legal arrangements that will be necessary for the country to be able to implement the provisional ENDE-REDD+ strategy options discussed in section 2b.

The ENDE-REDD+ strategy options are based on the development of its activities in three phases: i) readiness phase, ii) Consensus, dialog, proposal development and interface phase called R-Package.; and iii) Investment phase

During the implementation of this strategy we aim to have an impact on the institutional, sociocultural, economic, productive and environmental issues in a direct way by integrating these issues simultaneously and in a complementary way so the strategy can achieve its objectives and carry out the substantial changes necessary to effectively have an impact on the reduction of deforestation and forest degradation.

In **Phase I** studies to identify, build and validate the mechanisms, structures and processes that will ensure the implementation of the ENDE-REDD+ activities, will be carried out

In **Phase II** these mechanisms, structures and processes will be reconciled with the stakeholders and participating authorities, so they can count on the necessary and sufficient support when they will be implemented. During this phase, we will make the necessary adjustments with the input generated during the consensus process and the dialog with the stakeholders.

In **Phase III**, the performance and implementation of the mechanisms that directly impact environmental services, including the reduction of emissions will be financed, and monitoring, control and follow-up of carbon stocks, benefits and co-benefits of the forest, as well as the economic recognition to forest owners, will be carried out.

# 2 Carbon rights, benefits and co-benefits and land ownership

# Land ownership situation<sup>60</sup>

Currently, land ownership in Nicaragua is focused on a reconcentration of land ownership process, which has developed over the last two decades (1990's and 2000's) and has been stimulated by several processes such as: the expansion of the agricultural frontier, followed by the conversion of small plots into large pasture fields; speculation dynamics in the land market; and the sale of land owned by the beneficiaries of the agrarian reform carried out in the eighties, and by small farmers, who were forced to sell their land due to declining crop prices and/or natural disasters. The reconcentration process is closely associated with the underutilization of land and with low levels of investment in zones located in the interior of the country.

In Nicaragua, three types of land property rights can be distinguished:

- 1) Public land, which belongs to the State and the Municipalities (commonly-owned land);
- 2) Commonly-owned land belonging to the indigenous communities and ethnic groups; and
- 3) Private land.

Land that has not yet been transferred to a third party or that does not have an owner is considered to be property of the State. The private acquisition of land under this status is done through land concessions granted by the State.

To acquire land in Nicaragua the right of possession exists, whereas after ten years of peaceful occupation of the plot of land it is possible to grant the eventual recognition of all the property rights registered in the property registry. But, the legal instruments used for this purpose -sale by judicial sentence and supplementary titles- are subject to abuse and have been used to accumulate land near the agricultural frontier or on indigenous land that has not been delimited. In many cases, the land titles have been issued by local judges on land with pre-existing conflicting rights of ownership.

According to the INF 2007-2008 results<sup>61</sup>, land ownership in Nicaragua can be summarized in four categories or types of possession: 1) private, 2) indigenous communities, 3) State, 4) Municipal y 5) undetermined or without documentation. According to this classification, 55% of owners belong to the private possession category, 25% to indigenous communities, 13% is land owned by the State, 1% is owned by municipalities and 2% has undetermined ownership. It is important to point out that indigenous communities is the category with the largest amount of forests, because it is estimated that 49% of the forests of the country can be found in indigenous territories (INAFOR 2008b).

<sup>&</sup>lt;sup>60</sup> Höllinger F. TCIE/FAO. Note on access to land policies. FAO/World Bank Cooperation Program. 08/015 CP-NIC. 27 p.

<sup>&</sup>lt;sup>61</sup> 995 people were interviewed at a national level, who occupied land where national forest inventory samples were taken.

According to other sources, the rural population lacking property is estimated to be between 21% (Baumeister, 2001) and 38% (Reardon, 2001). The farmers with less than 5 blocks represent almost ¾ of rural families, but poses only 5% of the land. On the other hand, farmers with over 50 blocks represent only 10% of all the producers, but poses 75% of the land dedicated to agriculture (Reardon, 2001). A significant percentage of small producers have temporary access to land, i.e. short-term plot rentals. The day laborers and smallholders constitute the poorest segments of the rural population. These families tend to be characterized by lack of goods, labor instability and low level of schooling (Davis, Stampini, 2002).

It is important to mention that women face singular disadvantages in their right to have access to land and to obtain legal recognition of their rights to own land. Despite the remarkable advances in the legal framework that govern women's right to land ownership, the implementation of the legal precepts lags behind in part because of cultural resistance, but also due to socio-economic factors that limit women's access to use and ownership of land.

Even though the equal gender principle is consecrated in land access, only 8% of the beneficiaries of the agrarian reform carried out in the eighties were women. Nevertheless, women have recently begun to participate in a more active way in the land titling programs since the mid nineties.

In regards to the indigenous communities land ownership rights, the Government recognizes the rights of the communities because they derive from ancestral rights existing prior to colonization. The recognition to the rights of communal property of the indigenous peoples and ethnic minorities is expressed in the Nicaraguan Constitution: "The State shall recognize the existence of the indigenous peoples, who shall enjoy the rights, duties and guarantees set forth in the Constitution, in particular those relating to maintaining and developing their identity and culture, having their own forms of social organization and managing their local affairs, as well as maintaining the communal forms of land ownership and the enjoyment, use and possession of them, all in accordance with the law" (Article 5. Constitution of Nicaragua).

The Communal Property Regime of the Indigenous Peoples and Ethnic Communities of the Autonomous Regions of the Atlantic Coast of Nicaragua and of the Bocay, Coco, Indio and Maíz Rivers (law Nº 445) approved by the National Assembly in 2002 constitute a legal framework for the delimitation and titling of communal land. Nevertheless its application has been slow and characterized by overlapping of claims by the indigenous communities and non-indigenous people (including beneficiaries of the agrarian reform), delimitation problems, as well as conflicts between economic interests, cultural values and biodiversity.

To reverse the problems and conflicts of land ownership and the inequality in land possession, the Government is currently giving priority to land conflict resolution throughout the country. Some of the progress made is worth mentioning:

- Registering over 65,000 rural and urban land titles in the Pacific, Central and Northern Region of the country. Most of the beneficiaries are women, with the land title in their name as a way to protect families and reduce the gender inequality prevalent in the country.
- Titling of Indigenous Communities: 17 registered Territories, inhabited by 214indigenous and afro-descendant communities. The titled land extends over 36.207.64 ha, which is equivalent to 30.1% of the country's territory, benefiting approximately 103,790 people..

.

<sup>&</sup>lt;sup>62</sup> Article 5. Constitution of Nicaragua. http://www.asamblea.gob.ni/opciones/constituciones/ConstitucionPolitica.pdf

• In 2010-2011 the Government approved funds for the National Budget for the National Commission on Territorial Delimitation and Titling (CONADETI)<sup>63</sup>. This authority will be in charge of proper titling of land, ownership conflict resolution, updating the regional land



Figure 12. Territories Claimed by Indigenous Peoples

registry and the necessary reorganization in indigenous territories and the Autonomous Regions of the North and South Atlantic (RAAN y RAAS).

In Nicaragua most of the forest areas are on indigenous community property, the second area where they are mostly found is in associated and individual private reserve areas, but the majority are located in the Atlantic Zone and belong to indigenous peoples.

An important matter that is still pending with part of these territories refers to their territorial reorganization process. These territories were

indefinitely occupied over a large number of years by settlers, who in the last decades have squatted in these territories and others claimed by the indigenous peoples (figure 12).

Nicaragua does not have a specific law that governs carbon rights, but it has laws that govern the rights to forests and their use and exploitation. Through the ENDE-REDD+ strategy we aim to establish the mechanisms that will ensure the resources and the benefits derived from carbon management at different levels. In section 2.b of this RPP we propose adjusting the legal framework that will make it possible to channel the resources obtained from Carbon stocks.

In developing the strategy one of the causes of deforestation identified was the invasion of indigenous land, despite the fact that these property rights are protected by law under law 445, "the Communal Property Regime of the Indigenous Peoples and Ethnic Communities of the Autonomous Regions of the Atlantic Coast of Nicaragua and of the Bocay, Coco, Indio and Maíz Rivers". With the ENDE-REDD+ strategy, the reorganization process will be supported through a feasibility study that will a permit to begin strategic and viable activities that will provide a definite solution to the conflict. (this activity is included in section 2.b, guideline 6).

# 3.-ENDE-REDD+ implementation mechanism

Based on the institutional arrangements defined in component 1a, the authority with the mandate for planning, implementation and monitoring of ENDE-REDD+ activities is MARENA through the Climate Change Directorate (DCC), coordinating strategic activities of Level 1, planning in Level 2 and implementation in Level 3.

In order to function effectively, an agreement with FONADEFO (the National Fund for Forest Development) will be carried out to establish a specialized unit for financial management of the funds allocated to forest development and that includes rules for the establishment of agreements with

<sup>&</sup>lt;sup>63</sup> The creation of the National Commission on Territorial Delimitation and Titling (CONADETI) is derived from Law 445 on the Communal Property Regime of the Indigenous Peoples and Ethnic Communities of the Autonomous Regions of the Atlantic Coast of Nicaragua and of the Bocay, Coco, Indio and Maíz Rivers, and was enacted in January, 2003. Since its inception, it began the process of delimiting indigenous territories, but between 2003 to 2008 the performance has been very slow and progress have been very limited. / CONADETI is formed by 33 members, including indigenous territorial representatives, mayors, State institutions that work on land issues and the presidents of the two Regional Councils who alternate, by agreement, the Presidency of CONADETI every two years.

government authorities on projects and programs aimed at meeting these objectives. This entity will be in charge of managing the resources from the ENDE-REDD+ and will use them to implement all the necessary activities that will ensure compliance with the plans and commitments established as well as guarantee transparency, efficiency and effectiveness in the use of this resource.

Through this mechanism it will be possible to implement the activities and bypass the bureaucratic government financial process and simplify them through a defined framework, unique to ENDE-REDD+ activities.

The rules and regulations necessary will be developed for the proper functioning of the ENDE-REDD+ structures as well as for the management of resources.

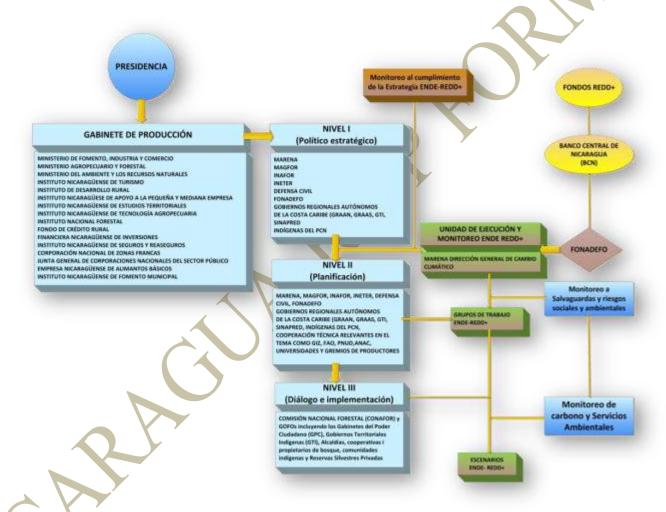


Figure 13. Anticipated guidelines for the implementation of the ENDE-REDD+ strategy

The political, technical, administrative and financial proposals related to the ENDE-REDD+ process will be developed through consensus, from the GTRE, based on how they are defined in component 1a. Promote the strengthening of the territorial governance structures, create the technical entities for the implementation of ENDE-REDD+ in the territories and train the institutional members as well as the territorial and community leaders in all matters related to the ENDE-REDD+ implementation.

## 4.-Benefit distribution arrangements

#### The process to access funds

In this section it is only possible to mention proposals, since these issues have not yet been socialized in the ENDE-REDD+ platform. We expect they will be discussed during consultations in the territories, when these topics are dealt with and decisions on the progress of ENDE are made.

In this section we describe some of the matters that should be taken into consideration in regards to the access to funds or economic resources to carry out pilot projects that can be applied in the REDD+ mechanism under the ENDE framework:

- In the Autonomous Regions, access to funds will be transferred from the Ministry of Finance to the Finance secretariat of the Regional Councils and through agreements with the territorial Governments (GTI),
- as well as with other fiduciary authorities (FONADEFO, BANCO PRODUZCAMOS, FONDO AMBIENTAL) who will also transfer funds to the Autonomous regions. As mentioned in the previous section FONADEFO represents the best option for resource distribution in matters of positive incentives for the reduction of deforestation and forest degradation.
- Law 445 will be applied to strengthen the access mechanisms and the equitable distribution of benefits.
- Another option is that each Region can create its own mechanism (Autonomous Sub-system of Avoided Deforestation) based on Law 28 and Law 445.
- Analysis of the ownership of carbon, as well as access and distribution of the financial resource.

ENDE-REDD+ training and dialog is fundamental to improvement of the quality of the process, ensuring the use of largest amount of robust and official information. It is also important to consult key people in the territories and institutions, primarily those who are linked to the forest and environment sector, without leaving out the appropriate participation of other relevant sectors of the country (agricultural, energy, transportation, among others).

Nicaragua does not have a specific unit for the distribution and participation of carbon benefits. In the development of the strategy we plan to carry out systematization of experiences study which will allow for the design and construction of the necessary structures for the distribution of ENDE-REDD+ structures.

Among the anticipated activities to be carried out from the implementation of the ENDE-REDD+ strategic actions, are the strengthening of forest governance authorities and the construction of structures that will recognize ecosystem services.

With the implementation of the strategy carbon reconciliation could be allowed, as well as the improvement of soil use and the direct impact on emissions reduction.

During the formulation process of the proposal a study will be carried out which defines the transaction costs of the mechanism of carbon benefit participation, and identifies the arrangements needed to ensure these benefits are well received by the beneficiaries of these carbon resources.

# 5.-Carbon monitoring, benefits and co-benefits of the forests.

During the readiness phase of the ENDE-REDD+ proposal, the design and construction of a carbon monitoring system



will be considered. This outline will ensure monitoring of the ENDE-REDD+ activities, as well as emissions reduction.

In this structure we will ensure the control and follow-up of carbon benefits. During this process the definition of the tools that will allow the collection and organization of the carbon related data.

The tools contain the information that will ensure an effective use of resources for carbon beneficiaries, as well as the guarantee that this benefit will reach the beneficiaries when and how it should.

Figure 4. Deforested Areas

The carbon monitoring unit will have a very specific role and will be an independent structure from the implementation unit. The guarantees for the delivery of carbon benefits will be given out by the monitoring unit.

As part of the process we will define the rules and regulations that will clearly state how the carbon benefits follow-up process will be developed, as well as the delivery of guarantees the beneficiaries will have to present in order to have access to payments for ecosystem services

In order to support this process the strategy will consider in the institutional strengthening guidelines, the establishment of a claims and grievances mechanism and a social audit unit where it will be possible to discuss all matters related to the mismanagement of resources.

#### **Implemetation Framework Activities**

1. Establish the legal and administrative conditions necessary for the efficient management of ENDE=REDD+ economic resources in the country.

Include and analysis of the current legal and administrative conditions and identify the gaps in relation to the administration of ENDE-REDD+ (consultation-study).

Create administrative and legal proposals to fill in the gaps found (consultation-study, meetings, workshops). Eventually promote legislative processes that favor the implementation od the ENDE-REDD+ measures.

2. Establish an administrative payment system for ENDE-REDD+ measure that ensures and equitable distribution among public and private stakeholders.

This activity includes developing a administration proposal based on the results of activities 2b.2 and 2c1.

3. Identify priority areas to implement ENDE=REDD+ measures or activities. Select the key criteria to prioritize the ENDE-REDD+ sites; identify key areas to implement future ENDE-REDD+ activities (region, department, municipalities, etc.)

Includes: Review and adjustments of criteria and indicators for ENDE-REDD+ implementation site selection (with ans inter-cultural focus), through a socialization workshop in pilot areas.

4. Carry out feasibility studies of the ENDE-REDD+ pilot project (RAAN-RAAS-RSJ-NS) that includes hurricane areas, titled areas in indigenous territories, forest certification in indigenous territories (2 pilot areas in 2011 and 2 pilot areas in 2012: hurricane areas and Indio Maíz).

TABLE 29: Activity, Timeline and Budget Summary of the implementation framework 2c

	Esti	mated Co	st (in thou	sands of U	IS\$)
Activities	2012	2013	2014	2015	Total
Draft rules and regulations for REDD+ activities implementation	\$20				\$20
Carry out workshops for the development of a carbon, benefits and co-benefits follow-up and monitoring system.	\$25	\$25			\$50
Define the transaction cost to establish and operate the economic recognition of ecosystem services.	\$25	\$15	<b>*</b>		\$40
Create mechanisms, tools and procedures for carbon, benefits and co-benefits monitoring and follow-up	\$15	\$15	\$10		\$40
train the local, territorial, regional and national institutional members on the implementation of the economic recognition of ecosystem services.	\$20	\$20	\$20		\$60
Workshops to define the institutional arrangements that will ensure the implementation of ENDE-REDD+ activities and the follow-up and biophysical, water, diversification, production and $CO_2$ monitoring.	Q	\$10	\$10	\$10	\$30
Total	\$105	\$85	\$40	\$10	\$240
National Government					\$0
FCPF	\$50	\$50	\$40	\$10	\$150
UN-REDD Program (if applicable)					<b>\$0</b>
Another Development Ally 1 (name)					<b>\$0</b>
Another Development Ally 2 (name)					<b>\$0</b>
Another Development Ally 3 (name)	\$55	\$35	\$0	\$0	\$90

# 2d. Social and Environmental Impacts during Readiness Preparation and REDDplus Implementation

Standard 2d the R-PP text needs to meet for this component:

Social and environmental impacts during readiness preparation and REDD-plus implementation:

The proposal includes a program of work for due diligence in the form of an assessment of environmental and social risks and impacts as part of the SESA process. It also provides a description of safeguard issues that are relevant to the country's readiness preparation efforts. For FCPF countries, a simple work plan is presented for conducting the SESA process, cross referencing other components of the R-PP as appropriate, and for preparing the ESMF.

### Please provide the following information:

- Discuss the approach to be followed for ensuring compliance with the relevant safeguard policies and how the ESMF will draw on other components of the R-PP as needed;
- If work on the REDD-plus strategy has advanced to the point where draft input to ToR for the ESMF can be provided, please do so briefly below (guidelines for preparation of ToRs are available in Annex C). Present the relevant equivalent if a non-FCPF UN-REDD Programme Country. Since all details will not be available at the R-PP formulation stage, it is understood that the draft input to ESMF will need to be revised during the preparation phase;
- Fill in the budget and funding request in Table 2c (the detailed budget and funding data go in Component 5):

Add your description here:

# Social and Environmental Impacts during the Readiness Preparation and Implementation of REDD-plus

In the context of updating and implementing the National Human Development Plan (PNDH of the Nicaraguan state, backed by the current legal and administrative framework and in accordance with the World Bank environmental and social safeguards, a preliminary proposal was presented for the development of the Social and Environmental Strategic Assessment(SESA), in order to ensure the sustainability of the ENDE-REDD+ strategy by maximizing the benefits and reducing potential risks, as well as social and environmental conflicts that could arise from its implementation.

The implementation of the SESA methodology aims to ensure the integration of environmental and social considerations of all of the involved stakeholders during the ENDE-REDD+ formulation and implementation. Consequently, the implementation of SESA is a tool to link the different components, actions and activities necessary to develop ENDE-REDD + and the implementation of the R-PP presented by the Nicaraguan state. In this sense, although SESA is presented as a component *per-se* within the R-PP proposal, its activities also represent inputs of transversal reach in all the other components.

Component 2.d defines the need to build a SESA work plan, in order to identify and analyze the various social and environmental risks associated with the national ENDE-REDD+ strategy which provides information for the development of a Environmental and Social Management Framework (ESMF). The

ESMF will provide the necessary guidelines to prevent, mitigate and manage environmental and social risks of any strategic option implemented by the ENDE-REDD +, as well as the identification of potential impacts of other productive sectors in the sustainability of the forest ecosystems and communities which depend on them. This strategic approach to risk management, which includes different sectors around forest management that the SESA process provides, also allows to aim the interventions under the strategy framework towards strengthening the *adaptation* capabilities of the country.

The preparation of the R-PP has driven a broad process of early dialogue and consultation with relevant stakeholders interested in the development of the ENDE-REDD + (see component 1.b). Consequently component 2.d proposes to continue the dialogue and include a series of sessions designed to identify and measure social and environmental risks and opportunities of the ENDE-REDD+ strategic objectives for indigenous peoples and local communities to guarantee their rights, taking into account that the SESA will be supported by the information and early dialogue strategies contained in component 1b and which will provide feedback to the consultation process of the ENDE-REDD + in component 1c. It is important to highlight that throughout the SESA process the principle of free, prior and informed consultation, without interference or pressure and external manipulations, will be applied. Free is understood to mean free will, without being induced or compelled to say something; prior (to make known prior to making decisions when they will be consulted) and informed (providing the whole truth about the process, to know the good as well as the bad using an appropriate language). The identification and analysis of social and environmental risks and the benefits of carrying out the SESA processes is established within the context of the national legal framework and operational policies of the World Bank. Some important policies include: Indigenous Peoples (OP 4.10), environmental assessment (OP 4.01), involuntary resettlement (OP 4.12), forests (OP 4.36), natural habitats (4.04), physical cultural resources (OP 4.11), pest management (OP 4.09) and projects in disputed areas (OP 7.60).

To develop the SESA process two phases have been proposedwhich go parallel with the ENDE-REDD + proposal formulation process. Phase 1 corresponds to the activities developed during the formulation phase of the R-PP and phase 2 is related to the activities that will be carried out in the design phase of the ENDE-REDD + strategy. Figure 15 summarizes schematically the phases to be developed by the SESA process:

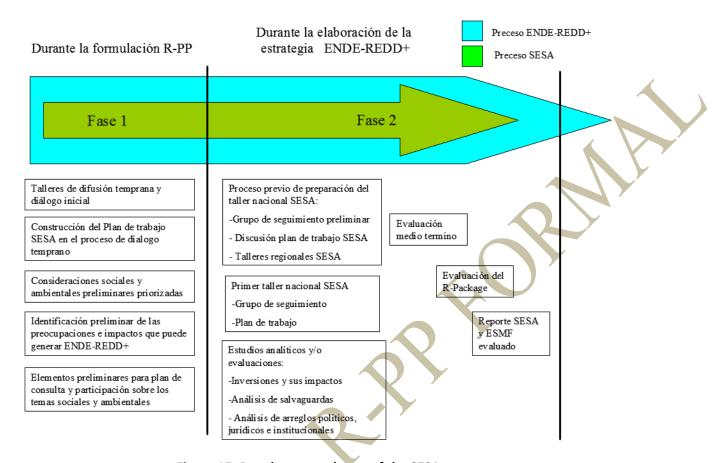


Figure 15. Development phases of the SESA process

Below we describe the phases in which the SESA process will be carried out:

# Phase 1. During the formulation of the R-PP

# Preliminary problems and social and environmental impact

To encourage participation of all interested parties linked to the ENDE-REDD+ strategy, with special emphasis on indigenous, rural and local communities, a preliminary identification of concerns and social and environmental impacts related to the problem of deforestation and degradation in Nicaragua was carried out. This information was collected in a series of workshops (described in component 1.c) developed in the context of the early dissemination of information and initial dialogue. These workshops were conducted with the principal stakeholders defined in the three levels of participation of the inter-sectoral and inter-institutional platform called the ENDE-REDD+ platform, described in component 1.a. This process will be coordinated by MARENA (ENDE-REDD+ focal point) and the executive team formulating the R-PP during 2012.

Furthermore, a series of documents have been analyzed (the ENACC, the PNDH, CADPI and component 2.b inputs among others), which has resulted in a preliminary summary of the main environmental and social concerns, as well as their impacts (see Annex 2d 1) which will serve as a reference framework to help identify the Social and Environmental Impacts of the ENDE-REDD+ strategy in the workshops that are being developed in the initial dialog process in 2012.

# • Priority social and environmental considerations

To induce an analytical process we integrated the environmental and social priority considerations that emerged from the review of the ENDE-REDD+ strategic options presented in component 2.b, considering that these options are based in the ENDE-REDD+ and that at the same time it is immersed and linked to the general lines of work established in the PRORURAL Incluyente (component 2.b). This process will be coordinated by MARENA (ENDE-REDD+ focal point) and the executive team formulating the R-PP during 2012.

Based on the analysis of the strategies presented in component 2.b and the contributions of the early dissemination and initial dialog workshops, it was possible to preliminarily define some of the social and environmental priorities that should be taken into account in the ENDE-REDD+, as presented in the next table, nevertheless it is expected that this list will change during the implementation of the SESA process.

TABLE 30. Preliminary definition of environmental and social priorities

	Strategies	Social and Environmental Priorities
capabilit forestry regional,	then the institutional ies and the governing structures (national, municipal and us territories)	<ul> <li>Strengthen the institutional capabilities of institutions (GTI, GRAAN, GRAAS, etc.) and organizations linked to the monitoring and follow-up process of ENDE-REDD+ Apply relevant laws to illegal loggers.</li> <li>Ensure environmental and ecological standards of the territory (GTI) are taken into account in ENDE-REDD+.</li> </ul>
the prod	ological restructuring of uction systems (forest culture) with a focus on	<ul> <li>Harmonizing the agricultural, livestock and forestry sectors to promote a reduction in the expansion of the agricultural frontier.</li> </ul>
adapting	to climate change	Develop an environmental and social management framework that promotes the conservation of natural resources
		<ul> <li>Promote agricultural, livestock and agro-forestry technology to increase soil productivity and increased biomass production by area.</li> </ul>
		<ul> <li>Strengthening community forest management through experiences in territories where there is greater vulnerability.</li> </ul>
		• Stop, mitigate, and regulate migration from the Pacific.
the regu framewo	latory and policy ork	Prioritization among the various plans PRORURAL, etc. ENDE that influence the process of articulating, engaging, aligning and implementing public policies for avoided deforestation and the reduction of natural forest degradation.
livestock commer the value	then the agricultural, and forestry cial network, as well as chains of the products activities	Promote activities that provide opportunities that directly benefit indigenous peoples and promote their traditional knowledge as an added value of their products.

5. Improve the territorial Promote strategic alliances and networking among local governance and support the institutions, the community and its territories. legislation processes of Promote the development of indigenous skills and indigenous properties knowledge of natural resource management and indigenous technology. Organize and consolidate the capabilities of community leaders at the territorial and municipal levels. Ensure the dissemination and communication program is presented in a simple and educational language Respect the rights and traditional knowledge of indigenous peoples 6. Development of incentives for Develop mechanisms that allow the benefits from the protection, conservation and ENDE-REDD+ to suit local conditions in order to land use change promote a fair and equitable distribution to all beneficiaries. Establish a participatory, effective and efficient mechanism for the equitable sharing of the benefits obtained from the incentives mechanism or the

# Preliminary discussion on the monitoring group SESA and the inter-sectoral coordination mechanisms

compensation instruments for ecosystem services among stakeholder and rights-holders groups, taking into account the costs, benefits and associated risks.

SESA is a process that supports the preparation of the ENDE-REDD+ National Strategy. This process will be conducted in a participatory manner by the inclusion of those affected and by carrying out analyzes on social and environmental risks and benefits that must be taken into account in the national strategy under the leadership of MARENA. Nevertheless, it is necessary to create a SESA monitoring group to ensure the operability of the process. In this regard, Nicaragua has promoted a series of early dissemination and initial dialogue workshops that, among other things, provided an opportunity to open the discussion to identify the group of key stakeholders that could make up the SESA group. Level I will be responsible for appointing a preliminary monitoring group, to work with technical support in the construction of the criteria and functions of the members of that group. For this purpose we have provided the budgetary resources for coordination meetings of Levels I and II. Institutions which may conform the SESA preliminary monitoring group are described in the table below (more information on these stakeholders can be found in the component 1.b)

Table 31. List de stakeholders which may conform the SESA preliminary monitoring group

Levels	Stakeholders	Possible roles for the stakeholders	Monitoring team
	MARENA	Coordination	

	Indigenous representatives	Territorial monitoring and follow-up	
National	MARENA, MAGFOR, INAFOR, GRAAN, GRAAN, NGO´S	Decision Making	MARENA
	INETER and social and environmental organizations	Support for the regularization of forest land tenure	
	Regional Governments of the RAAN (GRAAN) and Regional Governments of the RAAS (GRAAS)	Regional administration and coordination	
	Development Secretariat of the Caribbean Coast (SDCC)	Supports the process	
	GIZ	Donor representation	
Sub- national	Forest Consultative Council (CCF-A) of the RAAN	SESA regional monitoring	GRAAN GRAAS
	PGR, Army, National Police	Indigenous peoples territorial reorganization.	O
	Cattle Farming Sector	Supports the process	
	The National Union of Farmers and Ranchers of Nicaragua (UNAG), National commission for farmers (CONAGAN), Federation of Livestock Associations of Nicaragua (FAGANIC).		
	Universities: UNA UNA UNI URACCAN	Research, train institutions, assistance Generate information and experience exchanges Summarize and systematize information	
Local	Indigenous Territorial Government (GTI)  Directly involved stakeholders, forest owners and interested parties  MARENA-MAGFOR territorial delegations  Local social organizations with a presence in the territory, such as NGOs and unions:  CADPI  AMICA	Administration  Follow-up and control of safeguards and indicators  Monitoring and reporting	GTI and/or MAYORS OFFICES
	ANACC		
	Mayor's Office		

The table above names the relevant stakeholders involved in the early dissemination workshops and initial dialog, Annex 2d.2 describes their possible roles within the SESA process. From the analysis of the results, it was concluded that MARENA could coordinate the SESA process nationally, as it is the focal point for ENDE-REDD+. The selection of the list of representatives of the different proposed organizations that conform the monitoring team will be defined in a participatory manner during the regional preparatory workshops and the national SESA workshop.

#### Phase 2. During the Development of the ENDE-REDD+ strategy

For component 2.d of the corresponding SESA R-PP, Phase 2 will be approached with a focus on methodological planning, through the development of strategic guidelines on how the SESA activities will generally be implement, and in some cases, it may even be possible to specify when they will be carried out. For this, we will take into account the ENDE-REDD+ strategic guidelines and the ToR templates for the development of the corresponding activities.

This phase will be developed in two stages; the first will begin after the PC has positively assessed the R-PP and before the bank signs the grant. That phase will be known as "due diligence". The estimated resources for the due diligence period could be funded with the remainder of the RPP preparation fund (TF 099264 MARENA / WB) and other donors such as GIZ. This sum amounts to \$ 85,000 U.S. dollars, which is reflected in Table 33 corresponding to the general budget of the Social and Environmental Assessment System.

A second phase begins after the signing of the Grant by the bank (up to U.S. \$ 3.6 million) for the preparation of the strategy, that phase will be reflected in the budget in table 33 as "post-due diligence".

Figure 16 is a graphical representation of each of the steps of the simple work plan. Below is a breakdown of the methodology to be followed.

Mapeo de inversiones y sus impactos Estudio para la selección final de las salvaguardas Diagnóstico de equidad de género evaluación de los arreglos políticos, jurídicos e institucionales Otros Estudios Nombrar grupo de Estudios analíticos Preparar el seguimiento SESA y diagnósticos borrador del ESMF provisional Desarrollo participativo del ESMF Módulo continuo y de largo plazo de capacitación sobre temas vinculados ENDE-REDD-2012 2014 Participación del grupo de seguimiento SESA en las fases principales del proceso de consulta y participación del componente 1.c Cuatro talleres Desàrrollar **ESMF** Primer Taller Nacional regionales evaluación de Entrega del Informe medio termino -Plan de trabajo Inicial SESA R-Package Informe -Grupo de seguimiento Progreso del establecido SESA

Figure 16. Schematic description of the second stage of the SESA process

# Live participatory process in the Due Diligence phase

Considering that SESA is essentially a consultation and participation plan which includes the analytical work, it should be considered as a general framework of the second phase of International Convention 169 on Indigenous and Tribal Peoples in independent countries, which was ratified by the National Assembly, Law No. 28 Statute of Autonomy of the Atlantic Coast Regions of Nicaragua, published in the Official Gazette No. 238 of October 30, 1987 and Law No 445, Law of Communal Property of Indigenous Peoples and Ethnic Communities of the Autonomous Regions of the Atlantic Coast of Nicaragua and the Bocay, Coco, Indio and Maiz. Consultation sessions will be organized in compliance with the criteria presented below:

- The principle of free, prior and informed consent without pressure or interference or external manipulation.
- Recognize existing structures of organizations of indigenous or peasant communities with special consideration of women, youth and the elderly.
- Allow sufficient time for the consultation process to support proper decision-making in communities, consider their concerns and questions and incorporate the recommendations of indigenous peoples and ethnic communities, ensuring full and effective participation.
- Incorporate advice from technical staff who has worked with indigenous and peasant communities (eg, anthropologists, social scientists, extension workers, multidisciplinary teams).
- Develop policies and specific provisions for the implementation of ENDE appropriate and aligned with the internal indigenous and peasant communities' processes.
- To ensure maximum participation of the different representations (Indigenous Peoples, Afro-descendants, Mestizos) territorial representation of indigenous peoples, Afrodescendants and mestizos.
- a) Appointment of a SESA preliminary monitoring group, to carry out the previous process of preparing the national workshop. This group will prepare the methodology and agenda of the regional workshops and of the first national workshop, as well as feedback on the SESA simple work plan. The SESA simple work plan was formulated with all the inputs obtained from the first methodological phase, which has been developed by the ENDE-REDD+ (MARENA) focal point and the executive team formulating the R-PP, which has finalized some queries and technical meetings which are reflected in component 1b. This plan should be a guide to the various analytical activities, capacity building, consultation, information dissemination and criteria for prioritizing needed policy reforms that emerge from the same SESA process. Level 2 will be in charge of the appointment of the group with previous Level 1 approval, in 2012. The expected product from this activity is an improved SESA work plan with feedback proposed by the preliminary monitoring group. It is anticipated that this activity receive support from a specialized technical structure that will permit to ensure the integration of relevant aspects for the process that will ensue.
- b) Four regional workshops that will receive input on the SESA simple work plan prepared by interim monitoring group. An exercise to identify risks and benefits of the social, environmental and legal strategic policy options that will strengthen the plan, will also be carried out. To promote the inclusion of the governance experiences, we will concentrate on areas with greater forest cover, according to the 2010 forest inventory data, which are mentioned below:

- 1. Municipality of San Carlos which covers the areas of Río San Juan de Nicaragua, El Castillo, Boca de Sábalo and San Miguelito.
- 2. Municipality of Nueva Guinea that covers the areas of El Rama, Muelle de los Bueyes and Bluefields.
- 3. Municipality of Ocotal covering the areas of Jalapa, San Fernando, Ciudad Antigua and Madriz.
- 4. Municipality of Jinotega including Matagalpa.
- 5. RAAN where a sub-national strategy will be developed.

A preliminary proposal of the stakeholder analysis described in component 1.b will be confirmed in the workshops, to establish a coordination mechanism at the national, sub-regional and local levels that will allow for greater operational activity of the SESA monitoring group. This analysis should take into account the existence of a balance of stakeholders in the composition of the monitoring group where all stakeholders are represented in the strategy (indigenous peoples, farmers, cattle ranchers, women, youth, private sector, among others).

These spaces will provide inputs to strengthen the participatory processes, communication and dissemination of public information, which will promote the appropriate participation of civil society and those who are dependent on the forests in the ENDE-REDD+ consultation and participation process described in component 1.c. Therefore to guarantee the active participation in the main phases of consultation and participation process of component 1.c, a budget has been prepared that will provide the opportunity to rely on a specialized outside counsel and on dissemination and publication of key documents to facilitate the visibility of the results achieved in the different stages of the SESA process.

The regional workshops will be the responsibility of the SESA interim monitoring group in 2012. The products of the workshops will be the SESA simple work plan and feedback, and the agenda and revised methodology of the national workshop. The facilitation of these workshops will be supported by a technical arm that will allow the proper systematization of the process.

- c) A national workshop to consult, discuss, review and agree on the SESA work plan and the timeline and key milestones in the decision making process. The 1st national workshop should raise certain questions or issues, such as:
  - Discuss how to assess institutional capacity and promoting ownership of the ENDE-REDD+ process.
  - Discuss how to establish a strong and participatory decision-making and accountability mechanism.
  - How can we strengthen a formal institutional structure for dialogue within a framework of multiple stakeholders, which must be based on the three levels described in component 1a.
  - How should the relevant policies, sectors and systems reforms be identified and addressed in the policy matrix and in sectoral reforms.
  - Define how to monitor and evaluate the effectiveness of the SESA process and formulation and implementation of the ENDE-REDD+ Strategy.

**Expected results**: Consensus and validated the SESA work plan that includes the components described in the methodology.

**Analytical Studies and/or Assessments** 

Below is a brief description of the analytical studies to be held in the second phase, however it is important to note that this is a preliminary list and that it is possible that other studies are identified during the regional workshops and other events, therefore the budget has been estimated.

a) Mapping of investments (productive, economic and sectoral) and their impacts on the forest regions of the country, an assessment of the environmental and social impact of these sectors in the forest regions of the country from the perspective of the ENDE-REDD strategic guidelines.

**Expected results**: Identified and evaluated environmental and social impacts of all public and private investment of the productive sectors that impact the forests.

b) Analysis of the actions related to the compliance with safeguards applicable to Nicaragua (Budgeted in the process of due diligence.)

The final selection of safeguards or operational policies of the World Bank that can be applied to the ENDE-REDD+, linked as well with the national regulations, is considered a key milestone in the ENDE-REDD+ preparation phase and is expected to count on the assistance of the Bank in this process.

This constitutes an important input for developing the strategic environmental and social management framework (ESMF), whose purpose is to mitigate and manage the impacts and risks associated with the implementation of the strategic options of ENDE-REDD+, which will be defined within component 2b. This management framework is the basis for developing the ENDE-REDD+ implementation phase.

In the context of Nicaragua, the analysis of the safeguards related to indigenous peoples, involuntary resettlement, environmental assessment, forests and natural habitats is considered a priority. However, for the final determination of the applicable safeguards, a comprehensive operational analysis of which policy could be activated as part of the ENDE-REDD+ strategic options will be conducted.

Within these safeguards, the following are considered to be priorities:

- Policy on Indigenous Peoples (OP/BP 4.10): For this we propose to carry out at least one social study on indigenous peoples, as well as planning in conjunction with the stakeholders identified in Level III of component 1a, a consultation process that is free, prior and informed, without pressure or interference or external manipulation. In the framework of the dialogue process with key stakeholders that were defined in the three levels of participation of component 1a, members or representatives of the communities should be allowed prior access (consultation and decision making) to relevant information.
- Policy on Involuntary Resettlement (OP/BP 4.12): It is necessary to perform detailed studies of
  policies and regulations that will allow to identify whether there are aspects within them that take
  into consideration the voluntary relocation of indigenous peoples and peasant communities. If
  these are not present, the possibility of including them, with prior consultation with the
  stakeholders, should consider.
- Environmental Assessment (OP/BP 4.01): The SESA methodology will be used to assess the negative
  and positive impacts of the ENDE-REDD+ strategy, and its social and environmental risks. A
  Management Framework, ESMF, will also be proposed that will allow to minimize the risks, provide
  a baseline scenario, as well as a follow-up monitoring system.
- Forests (OP/BP 4.36): Realize the potential of forests to reduce poverty in a sustainable manner, integrate forests effectively into sustainable economic development and protect local and global environmental services and the value of forests;

• Natural Habitats (OP/BP 4.04): To promote sustainable development in harmony with the environment through support for the protection, preservation, maintenance and rehabilitation of natural habitats and their functions;

### Other safeguards to be considered for the final determination:

- Physical and Cultural Resources (OP/BP 4.11)
- Pest Management (OP 4.09)
- Projects in Disputed Areas (OP/BP 7.60)

**Expected results**: A list of related ENDE-REDD+ safeguards and related actions for their compliance.

c) Design and implementation of ENDE-REDD+ training modules:

To ensure effective participation, we will promote the establishment of a continuous and long-term ENDE-REDD+ training module, considering key issues such as compliance with applicable World Bank safeguards in all of the programs resulting from the ENDE-REDD+ strategic lines.

**Expected results**: A training program on ENDE-REDD+ and its implementation.

d) Diagnosis of gender equity in the management of forest resources:

Promote full and effective participation of women, "a fundamental aspect in the SESA process," because indigenous women play an important role in forest and natural resources management, and in the transfer of knowledge. For this reason there are specific concerns because women tend to be highly vulnerable to the impact of climate change, which harms their livelihood, which could be particularly affected with ENDE-REDD+.

In this sense the process of consultation and participation component 1.c. in its three phases should promote the full and effective participation of women in all decision making levels of the ENDE-REDD+. To ensure this, the plan should include basic aspects such as workshops planning and meetings at times when women can participate, that women are invited to these events, and it should promote the full and effective participation of women within these organizations. Local structures that give rise to equality between men and women should also be strengthened. It is recommended to make a gender equity diagnosis in the management of forest resources, which will allow to identify gender gaps, and develop a proposal with a gender focus in the ENDE-REDD+ consultation and participation plan. The SESA monitoring team will be in charge of coordinating this process in 2013.

**Expected results**: Identified gender gaps and develop a proposal with a gender perspective within the ENDE-REDD+ consultation and participation plan

e) An assessment of the political, legal and institutional arrangements, including identifying deficiencies in the institutional and territorial capability to manage the identified environmental and social priorities, as well as environmental and social risks and the potential impacts of the proposed ENDE-REDD+ strategic options.

**Expected results:** Delimited political, legal and institutional arrangements which will allow for the implementation of ENDE-REDD+; identified institutional and territorial capacity building requirements to manage environmental and social priorities under the SESA framework.

f) Provide input to prepare the ESMF, which is the end product of the SESA processes, in line with the World Bank's final list of safeguards and ENDE-REDD+ strategic options, resulting from component 2b which will be able to supply social, environmental and economic satisfaction impact indicators, as well as a monitoring and evaluation proposal of social measures adopted in the ENDE-REDD+ mechanism, which will be integrated into component 6 of the R-PP.

**Expected results:** Systematized milestones of the SESA process for the ESMF.

g) External Evaluations and/or Independent SESA Process and the formulation of the ENDE-REDD+ Strategy.

**Expected result:** A developed midterm evaluation.

h) Prepare a report with a summary of SESA activities and their results.

**Expected result:** Final version of the ESMF

i) Other analytical studies and/or evaluations prioritized in the SESA workshop.

During the National workshop, the stakeholder's representatives will define other possible studies to prioritize which will allow to strengthen the SESA process. To ensure the completion of these studies a separate section on the SESA budget has been included in Table 33.

Below, a simple work plan for the Social and Environmental Strategic Assessment System is presented, which lists all the activities proposed in the system.

TABLE 32. Simple work plan for the Social and Environmental Assessment Strategy Assessment

Objective	Result	Activity	Responsible		Time i	n years	
				2012	2013	2014	2015
	Phase 1	. During the formulation of the R-PP					
Collect inputs in the process of early dissemination of information and initial dialogue for the participatory construction of the strategic, environmental and social assessment SESA	Stakeholders linked to ENDE-REDD+ participate and generate inputs for the social and strategic environmental assessment process (SESA)  Inputs: Preliminarily identified:  1. Social and environmental impact and concerns 2. Social and environmental priorities 3. Potential stakeholders for the SESA monitoring group and coordination mechanisms	Early dissemination workshops and initial dialogue	MARENA (focal point in the ENDE-REDD+ process) and the executive team formulating the R-PP	х			
Start the process of analyzing information relevant to the construction of the Strategic environmental and social assessment of	Align the results of the early dissemination of information and initial dialogue process (workshops), with information relevant for the construction of the Strategic, Environmental and Social Assessment of ENDE-REDD+.	Document analysis of: 1. The ENACC 2. The PNDH 3. PRORURAL incluyente 4. Component 1.a	MARENA (focal point in the ENDE-REDD+ process) and the executive team formulating the R-PP	х			

d and integrated the ary priority environmental and insiderations  Phase 2. During the dinterim monitoring group. Cologies and agendas of the workshops and of the first dinational workshop.	Review inputs of component 2b of the R-PP strategic options and general lines of work proposed in the PRORURAL Incluyente  he Development of the ENDE-REDD+  Coordination meetings of Level I and Level II in order to appoint a SESA interim monitoring group on behalf of level 1.	Level 2 proposes and approves Level 1.	x			
ed interim monitoring group. ologies and agendas of the workshops and of the first d national workshop.	Coordination meetings of Level I and Level II in order to appoint a SESA interim monitoring group on	Level 2 proposes and	Х			
ologies and agendas of the workshops and of the first disastional workshop.	and Level II in order to appoint a SESA interim monitoring group on		Х			
<b>4</b>	Preparation and construction of the methodologies and agendas of the regional workshops and the first national workshop.  Formulation of a SESA preliminary work plan Technical assistance to guide the process.					
d feedback for the SESA ary work plan.	Four regional workshops	Appointed SESA interim monitoring group.	Х			
ork Plan and timeline, and key nes in the agreed decision process	One national SESA workshop	Appointed SESA interim monitoring group.	Х			
ops carried out.	SESA workshops facilitation	SESA monitoring group.				
negative and positive impacts ne ENDE-REDD+ stakeholders	A mapping of investments (productive, economic and	SESA monitoring group.		Х		
	ork Plan and timeline, and key les in the agreed decision process ops carried out.	Formulation of a SESA preliminary work plan Technical assistance to guide the process.  d feedback for the SESA ary work plan.  One national SESA workshop  ork Plan and timeline, and key les in the agreed decision process  SESA workshops facilitation  specifical assistance to guide the process.  Four regional workshops  One national SESA workshop  SESA workshops facilitation  A mapping of investments	Formulation of a SESA preliminary work plan Technical assistance to guide the process.  d feedback for the SESA ary work plan.  Four regional workshops  Appointed SESA interim monitoring group.  One national SESA workshop  Appointed SESA interim monitoring group.  One national SESA workshop  SESA interim monitoring group.  SESA workshops facilitation  SESA monitoring group.  Department of a SESA preliminary work plan and the process.	Formulation of a SESA preliminary work plan Technical assistance to guide the process.  Four regional workshops  Appointed SESA interim monitoring group.  One national SESA workshop  Appointed SESA interim monitoring group.  One national SESA workshop  Appointed SESA interim monitoring group.  X  SESA workshops facilitation  SESA monitoring group.  A mapping of investments  SESA monitoring group.	Formulation of a SESA preliminary work plan Technical assistance to guide the process.  d feedback for the SESA ary work plan.  Four regional workshops  Appointed SESA interim monitoring group.  One national SESA workshop  Appointed SESA interim monitoring group.  Appointed SESA interim monitoring group.  SESA workshops facilitation  SESA monitoring group.  SESA workshops facilitation  SESA monitoring group.  A mapping of investments  SESA monitoring group.	Formulation of a SESA preliminary work plan Technical assistance to guide the process.  Four regional workshops Appointed SESA interim monitoring group.  One national SESA workshop  Appointed SESA interim monitoring group.  Appointed SESA interim monitoring group.  X  Appointed SESA interim monitoring group.

Objective	Result	Activity	Responsible		Time i	n years	
and/or evaluations		sectoral) and an assessment of the social and environmental impact of these sectors on the forest regions of the country from the ENDE-REDD strategic guidelines perspective.					
	Determined the safeguards applicable in ENDE-REDD+.	A study on World Bank safeguards or operational policies that may apply to ENDE-REDD+	World Bank	х	х		
	Defined political, legal and institutional arrangements.	An assessment of the political, legal and institutional arrangements.	SESA monitoring group.		х		
	Identified gender gaps to promote active and effective participation of women in the ENDE-REDD+	A diagnosis of gender equity in the management of forest resources to identify gender gaps and incorporate activities which promote active and effective participation of women in ENDE-REDD+.	SESA monitoring group.		х		
	Information necessary to strengthen the process.	Analytical studies and/or evaluations prioritized in the SESA workshop.	SESA monitoring group.		х	Х	
Ensure compliance with the World Bank safeguards applicable to all programs resulting from the strategic lines of the ENDE-REDD+	Continuous, long term training module on SESA	Design and implementation of a SESA training program	SESA monitoring group.		х	х	X
Ensure adequate participation of civil society and of forest dependent	Civil society and forest dependent stakeholders' active participation at all stages of the ENDE-REDD+ global consultation plan	SESA monitoring group actively participates in the main phases of consultation and participation of component 1.c.	SESA monitoring group.	X	Х	X	X
society and of forest	stages of the ENDE-REDD+ global	consultation and participation of	group.				

Objective	Result	Activity	Responsible		Time ii	n years	
stakeholders at all stages of consultation, provided for in the	Implementation and technical monitoring of the SESA work plan.	Specialized outside counsel	SESA monitoring group.				
ENDE-REDD+ global consultation plan	Socialization of the interested parties with the information related to the process.	Publication and dissemination of the SESA process	SESA monitoring group.	•			
Design the ESMF guided by the social and environmental operational policies of the World Bank.	Designed Environmental and Social Management Framework (ESMF)	Procedures are developed to manage the social and environmental impacts from ENDE-REDD+ specific actions.	SESA monitoring group.		Х		
Preparation for the external midterm evaluation and of the R-Package	Final version of the revised R-Package:  • Assessed ESMF  • SESA report	Preparation for the Midterm Progress review.  Assessment of the Readiness Package (R-Package)  Design and deliver a progress report.	SESA monitoring group.		X	Х	х

TABLE 33. Budget, Timeline and Activities Summary of the Social and Environmental Assessment System

	Estimated Cost (in thousands of US\$)					
Main Activity	Sub. Activity	2012	2013	2014	2015	Total
	Fase 1, during the formulation of	the R-PP/ENDE	-REDD+			
	This phase is being undertaken by the dona	ition of TF 0992	64 MARENA/B	М		
	Phase 2. Period 1, due	e diligence				
	Coordination meetings of Level I and Level II in order to appoint a SESA interim monitoring group on behalf of level 1.	\$5				<b>\$</b> 5
Ensure the definition of an interim monitoring group to promote the	Preparation and construction of the methodologies and agendas of the regional workshops and the first national workshop.	\$5				<b>\$</b> 5
first activities of the SESA participatory process. (due	Formulation of a SESA preliminary work plan	\$5				\$5
diligence stage)	Technical assistance to guide the process.	\$20				\$20
Promote a live participatory process that ensures dialogue,	Four regional workshops	\$20				\$20
discussion, feedback and	One national SESA workshop	\$10				\$10
participatory review of the SESA Work Plan (due diligence stage)						
	SESA workshops facilitation	\$10				\$10
Promote a process of analytical studies and/or evaluations	A study on World Bank safeguards or operational policies that may apply to ENDE-REDD+	\$10				<b>\$10</b>
	Total budget for the due diligence stage	\$85	\$0	\$0	\$0	\$85

Phase 2. Pe	eriod 2, post-due diligence					
Promote a process of analytical	I			. 1	Y	
studies and/or evaluations						
	A mapping of investments (productive, economic					
	and sectoral) and an assessment of the social and					
	environmental impact of these sectors on the					
	forest regions of the country from the ENDE-		\$30			<b>¢20</b>
	REDD strategic guidelines perspective.		\$30			\$30
	An assessment of the political, legal and					
	institutional arrangements, including identifying					
	deficiencies in the institutional and territorial		<b>y</b>			
	capability to manage the identified					
	environmental and social priorities,		\$20			\$20
	A diagnosis of gender equity in the management					
	of forest resources to identify gender gaps and					
	incorporate activities which promote active and	*				
	effective participation of women in ENDE-REDD+.					
			\$15			\$15
	Analytical studies and/or evaluations prioritized					
	in the SESA workshop.		\$20	\$20		\$40
Ensure compliance with the						
World Bank safeguards applicable						
to all programs resulting from the	Design and implementation of a SESA training					
strategic lines of the ENDE-REDD+	program	\$10	\$10	\$10		\$30
Ensure adequate participation of		, -	, -			455
civil society and of forest	SESA monitoring group actively participates in					
dependent stakeholders at all	the main phases of consultation and					
stages of consultation, provided	participation of component 1.c.		\$10	\$10	\$5	\$25
for in the ENDE-REDD+ global	Specialized outside counsel		·	-		
consultation plan	·		\$18	\$18	\$18	\$54
	Publication and dissemination of the SESA			4	4	
	process			\$10	\$15	\$25
<b>&gt;</b>						
•						

operational policies of the World Bank Preparation for the external midterm evaluation and of the R- Package Preparation Assessmen Package) Design and  National government FCPF UN-REDD Program (to apply) Other Development Partners 1 (name) Other Development Partners 3 (name) Other Development Partners 3 (name)	ned operational procedures to manage all and environmental impacts from EDD+ specific actions.					
Preparation for the external midterm evaluation and of the R-Package  Assessmen Package)  Design and Mational government  FCPF  UN-REDD Program (to apply)  Other Development Partners 1 (name)  Other Development Partners 3 (name)  Other Development Partners 3 (name)				\$20	\$10	\$30
Package  Assessmen Package)  Design and  National government  FCPF  UN-REDD Program (to apply)  Other Development Partners 1 (name)  Other Development Partners 2 (name)  Other Development Partners 3 (name)	tion for the Midterm Progress review .			\$10	¥20	\$10
National government  FCPF  UN-REDD Program (to apply)  Other Development Partners 1 (name)  Other Development Partners 2 (name)  Other Development Partners 3 (name)	nent of the Readiness Package (R-			\$20		\$20
UN-REDD Program (to apply) Other Development Partners 1 (name) Other Development Partners 2 (name) Other Development Partners 3 (name)	and deliver a progress report.				\$10	\$10
UN-REDD Program (to apply) Other Development Partners 1 (name) Other Development Partners 2 (name) Other Development Partners 3 (name)	Tota	I \$10	\$123	\$118	\$58	\$309
UN-REDD Program (to apply) Other Development Partners 1 (name) Other Development Partners 2 (name) Other Development Partners 3 (name)						-
Other Development Partners 1 (name) Other Development Partners 2 (name) Other Development Partners 3 (name)		\$10	\$123	\$118	\$58	\$309
Other Development Partners 2 (name)  Other Development Partners 3 (name)	UN-REDD Program (to apply)					\$0
Other Development Partners 3 (name)						\$0
	Other Development Partners 2 (name)					\$0
						\$0

# Standard 3 the R-PP text needs to meet for this component: Develop a National Forest Reference Emission Level and/or a Forest Reference Level

Present work plan for how the reference level for deforestation, forest degradation (if desired), conservation, sustainable management of forest, and enhancement of carbon stocks will be developed. Include early ideas on a process for determining which approach and methods to use (e.g., forest cover change and GHG emissions based on historical trends, and/or projections into the future of historical trend data; combination of inventory and/or remote sensing, and/or GIS or modeling), major data requirements, and current capacity and capacity requirements. Assess linkages to components 2a (assessment of deforestation drivers), 2b (REDD-plus strategy activities), and 4 (monitoring system design).

(FCPF and UN-REDD recognize that key international policy decisions may affect this component, so a stepwise approach may be useful. This component states what early activities are proposed.)

# Please provide the following information:

- Summarize your proposed approach to establishing a baseline in the space below in less than five pages;
- Fill in the budget and funding request in Table 3 (the detailed budget and funding data go in Component 5);
- If necessary, attach a work program detailing how outcomes of this component will be achieved and/or the draft input to ToR for specific activities as Annex 3.

#### Add your description here

# Develop a National Emissions Reference Level and/or a Forest Reference Level

In Nicaragua the first mapping studies that indicate the land use categories were reported in 1957-61 with the publication of the topographic sheets of Nicaragua in 1967 developed by the National Geographic Institute in cooperation with the Inter-American Geodetic Institute and the Geographic Institute of Costa Rica. In his material we presents the categories of Use - rocky areas, ravines, edges of vegetation, forests, trees, bushes, orchards and plantations, herbaceous vegetation, salty lowlands, swamps and marshes. That same year the Soil Survey of the Pacific -1:20000, Central and Southeast of Nicaragua 1:50000, were published. In this study the soils were classified at the series level and the capability of soil use is determined with the appropriate category use.

In 1983, the topographic sheets are updated and the first forest coverage survey is published, developed by the Ministry of Agriculture and Livestock (MAG - Today MAGFOR) with the use categories used up until now in various publications and territorial studies. It is in this study is that, for the first

time in Nicaragua, the LANDSAT satellite images provided by the Italian company GEOMAP are used to carry out a study of the vegetation coverage of Nicaragua.

In 2000 the Ministry of Agriculture and Forestry published the current use map prepared using Landsat and Spot satellite remote sensing images with medium spatial resolution (28-30m), taking classification criteria that categorizes the vegetation and other cover types as a substitute for activity and that defined human activities, the coverage of vegetation and artificial constructions that cover the national territory, as land use. This study establishes the types of coverage on the specific use, and employs the concept of coverage as a synonym of use.

# Review the "national circumstances" that can adjust the reference level proposed.

Once a review and comprehensive inventory of information generated by national institutions related to deforestation and forest/soil degradation was conducted, it was possible to do an methodological exercise to quantify and assess the processes of deforestation and forest degradation, incorporating the relevant elements related to changes in land use, socio-economic aspects and governance.

In a dialogue conducted with the ENDE-REDD+ decision making structures, it was determined that the level of coordination with the different sectors makes it possible to establish reference scenarios (scenarios of change in forest cover and emissions) at the national and sub-national levels, that supports the development processes of ENDE-REDD+.

The country has a spatial database and documentation that allows to carry out methodological exercises that characterize the drivers of deforestation and forest degradation, useful to identify and define the options to establish a monitoring system to measure, report and verify the effect of the ENDE-REDD+, GHGs emissions of and other benefits, as well as to monitor the causes of deforestation and forest degradation, and the variables relevant to the ENDE-REDD implementation.

The baseline database for forest coverage includes basic cartographic information, biophysical information, and climate and baseline information on carbon (biomass of woody vegetation produced by the National Forest Inventory).

The methods for calculating the forest biomass and its corresponding value of stored carbon are properly documented. With this data, estimates of the amount of biomass stored in trees were calculated using mathematical equations and models with estimates based on regression analysis of the variables obtained from forest inventories (e.g. diameter, height, etc.) and also has direct methods to estimate biomass from the function of volume and of wood density factors and biomass expansion factors (Brown 1997). It has been possible to obtain data from the application of the methods used for calculating carbon referred to Level 1 suggested by the IPCC (AFOLU - IPCC 2006) for tropical countries that apply the general allometric equations and parameter values by default (e.g. emission factors and change in stocks)

From this approach the biomass and carbon calculations were performed of the National Forest Inventory (NPI), overcoming the lack of specific coefficients for Nicaragua, using general values for tropical ecosystems similar to those of Nicaragua enabling the evaluation and calculation of the two types of forest present at the national level, forest areas and areas outside forests with woody species.

In Nicaragua this type of assessment has only been done in this Forest Inventory (2009), the published information available is in the annexes of the final document of the National Forest Inventory conducted between 2007 and 2008. This data was reviewed and listed in table 4, annexed in the summary documents of the status of the information and data on forest resources in Nicaragua.

In Nicaragua the information for monitoring of the forest cover is particularly important for monitoring and evaluating the National Forest Inventory. The monitoring and follow-up activity is linked to the National Forest Program, the Forest Management and Information System and other systems on the subject of forestry and natural resources. So that the information gathered by these agencies meets the needs of the forestry sector, both nationally and internationally, and it is established as the baseline for the country to start the monitoring process and strategic evaluation of the forestry sector in a systematic way. In this line, the baseline data generated from the National Forest Inventory 2007-2008 is available from the Department of National Forest Inventory (DINF) of the National Forestry Institute.

The DINF maintains a direct link with the INAFOR and state institutions authorities, regional governments, municipalities, universities and related NGOs, to work together to survey, process and analyze information. DINF also has a link to the National Forest Program and the National Forestry Commission (CONAFOR) agenda, as a collegial authority of the forestry sector and as a forest policy promoter, executed by INAFOR, which works to identify new information needs that can be processed with the first data monitoring of the inventory of forests and trees outside forests 2010-2014, and continue the dynamic and proactive INF process, in order to improve the quality of information that support the decisions made concerning the country's forests. Monitoring Information is presented in Table 6 of the Annex: Summary of status of the information and data on forest resources in Nicaragua.

# Evaluate the feasibility of the country to implement potential approaches to develop a baseline (historical, projections)

Evaluated spatial and documented information and determined the feasibility of determining in general a reference level for ENDE-REDD+, based on a geo-spatial model with an approach that integrates the historical baseline and the projected baseline to obtain the spatial distribution of potential (eligible) areas for the ENDE-REDD mechanism.

With this method, the terms of multiple criteria for selecting ENDE-REDD+ potential areas are adjusted working with spatially explicit data and simulating the dynamic changes in the Nicaraguan landscapes (GEOMOD. F. Arnold), incorporating the two main components: The rate change of land use and the geographical locations

With this model, simulations will be carried out according to the weight related to the importance of the various forces driving change in use, adjusting the data and scale available in Nicaragua. The model combines the criteria and variables used in other methods (Change Model of Forest Areas of the FAO and Land Use and Carbon Sequestration Model-LUCS).

# 1. Línea de base histórica

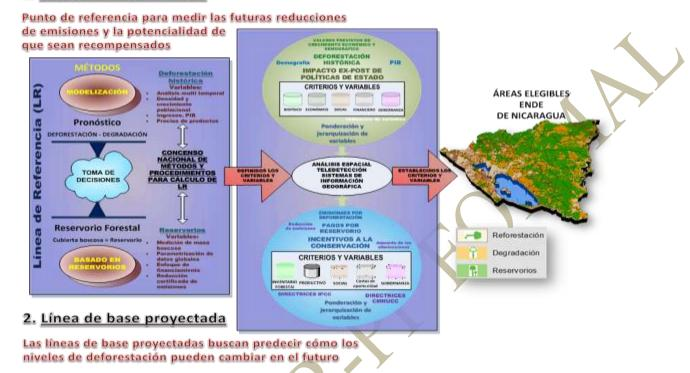


Figure 17. Multi-criteria model procedure

An important component of this model is the Multi-temporal analysis which consists in quantifying the loss or gain of the forested surfaces areas of urban or agricultural use, mainly those related to the deforestation process and related to studies of the global carbon cycle or driven by the search for the causes and consequences of climate change, biodiversity loss and landscape modeling (Lambin, 1997).

The resulting data from the Multi-temporal Analysis are an important aspect to develop the multi-criteria analysis model for the selection of eligible ENDE-REDD areas that tightly incorporate economic variables of deforestation and degradation, focusing primarily on data that explain the causes and spatial distribution of productive activities and their relation with the rest of the economy, allowing for a socio-economic interpretation of land use change, identifying the causes and agents of deforestation, decision parameters and fundamental political and economic instruments that intervene and interact in the overall process of deforestation and establish the routes of use change activities or gives adequate coverage of the conditions of the ENDE-REDD approach. So that the direct and underlying causes are incorporated and assessed spatially.

The methodological exercise involves the collection, review and preparation of the information needed to characterize each of the "drivers" involved in the processes of deforestation and degradation. Selection and weighting of the different variables describing land use, vegetation cover, forest dendrometric characteristics, socio economic and biophysical and environmental variables and across the country.

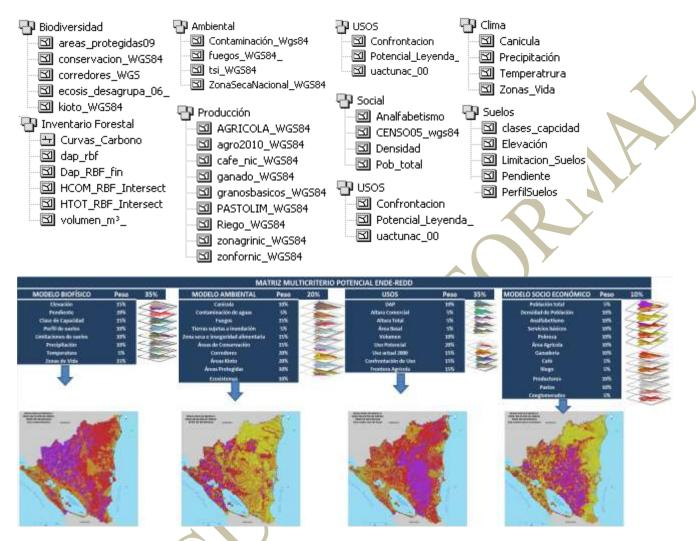


Figure 18. Multi-criteria model database (by the authors).

The analysis is structured in a multi-criteria matrix in which weights are assigned according to the degree of participation in the processes of deforestation and degradation. By applying statistical methods and geo-statistics and spatial analysis, it yielded a layer that combines the interaction of the values of environmental sensitivity and the potential implementation of the ENDE-REDD mechanism.

To determine the deforestation trend a Multi-temporal analysis was performed to determine the gain or loss of coverage, using satellite imagery of medium spatial resolution (30m). The period is from 2000 to 2009. The material used in the exercise corresponds to a restored Landsat mosaic image (Orthorectified Landsat Thematic Mapper Mosaics) for the entire national territory and produced by Earth Satellite Corporation. For 2009 we used a mosaic of ortho images restored Formosat 2 provided by with Taiwanese cooperation.

# Multi-temporal analysis process

The Multi-temporal analysis consists in quantifying the loss or gain of the forested surfaces in areas of urban or agricultural use, mainly those related to the deforestation process and related to studies of the global carbon cycle or driven by the search for the causes and consequences of climate change, biodiversity loss and landscape modeling (Lambin, 1997).

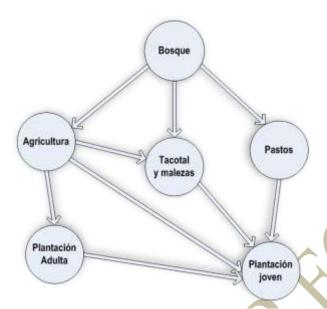


Figure 19. Interrelation of certain aspects of the Multitemporal Analysis

To carry out the Multi-temporal analysis two satellite images were obtained that correspond to the year 2000 and 2009, both have the same spatial and resolution characteristics and the data acquisition of vegetation cover. They have full compatibility to carry out the land use change analysis using remote sensing techniques supported by computer programs to process and adjust the spectral scales and values that are used to recognize differences in vegetation.

The year 2000 image was acquired from the United States Geological Service webpage (USGS), which is an Orthorectified Landsat Thematic Mapper Mosaics at 30m prepared by the United States National Aeronautics and Space Administration (NASA) and modified by Earth Satellite Corporation (2002). The 2009 image is a mosaic of orthorectified multispectral images of 30m, prepared by the Agency for Cooperation of the Republic of China of Taiwan

Given the compatibility of the two images, the state of vegetation was determined by calculating the Normalized Difference Vegetation Index (NDVI). The vegetation index estimates the quantity, quality and growth of vegetation through combinations of spectral bands captured by a satellite sensor, i.e., express the spectral response (electromagnetic refraction) of a surface and the contribution of the vegetation in contrast with a higher spectral response of other landscape elements such as soil, water, air, etc. Since the NDVI value varies depending on soil use, the vegetation's phenological stage, water status and climatic environment of the territory of each area of Nicaragua.

It is important to note that the analysis carried out and its results represents indicative data which assists in locating and quantifying areas of degradation as input to the Multi-criteria Evaluation Model (MEM) which will be used to generally determine the ENDE-REDD+ potential focus areas in the country.

In the exercise, the method applied to calculate the NDVI was the Rouse et al. formula.

NDVI\_43 =  $\frac{TM4-TM3}{TM4+TM3}$  for the 2009 image and the formula proposed by Ray (1994): NDVI\_47 TM4-TM7

= $\frac{1}{TM4+TM7}$  for the 2000 image in which the near infrared band (NIR) (TM4) and mid-infrared band

(TM7) are used. From these formulas we obtained values from -1 to +1 and values higher than 0 are normalized for the types of vegetation/use and negative values for water, clouds, and bare soil. Vegetation values are distributed according to the resolution of the image to a maximum of 5 classes to group the related uses:

The index values represent in each image the values of vegetation coverage associated to soil use and are used for the comparison of the period between 2000 and 2009.

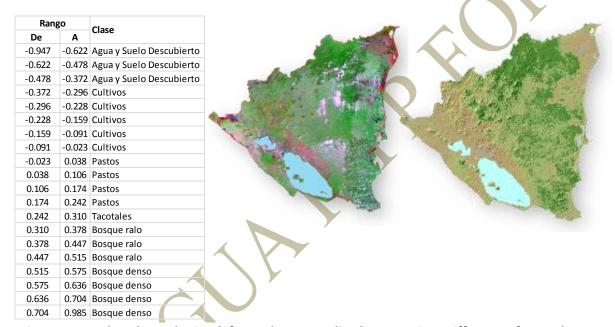


Figure 20. Index data obtained from the Normalized Vegetation Difference for each use category. Source: the Authors, 2012.

The classes or categories of use were defined making a generalization of the classes identified according to the categories of use published in the current MAGFOR use map for the year 2000 and grouped into 6 categories such as dense forest, pasture, secondary forests, sparse forests, water, bare soil and crops. The sampling points of Nicaragua's forest inventory were used to verify the accuracy of the vegetation classification

Grouping cover classes according to actual soil use data. Source: prepared by the authors with data provided by the Ministry of Agriculture and Forestry (MAGFOR).

The analysis of rates of change in land use was performed using the following equations used by the FAO (1995) and were compared with the simplified formula published by FAO in 1996:

$$Tasa = 1 - \left[1 - \frac{(S_1 - S_2)}{S_1}\right]^{1/n}$$
  $Tasa = \left[\frac{S_2}{S_1}\right]^{1/n} - 1$ 

Where t is the exchange rate, S1 and S2 are the areas of soil use in the initial period and the final period, respectively. The variable n is equal to the breadth of the evaluation period.

Land use in Nicaragua has experienced substantial changes. For the years 2000 and 2009, the change in forest areas turned out to be negative (-3%) mainly for the dense forest category. The situation is particularly critical in the case of sparse forests which also present a negative change (-8%). We observed a tendency towards increased losses in categories such as sparse forests as well as for dense forests for the coming years. In the case of the dense forest category although the slope of the terrain makes it difficult to access them for felling, it is necessary to improve the impact on local areas to avoid deforestation and degradation of these types of ecosystems through the implementation proposals of forest policies, in the national financial system and in the fiscal policy to discourages illegal felling and to promote the conservation of forests, as well as to establish an incentive program to encourage natural regeneration and reforestation of forests.

In the crops category the change is a gain (2%), this means that the areas devoted to agriculture have been increasing in the country since the year 2000. The category that gained the most surface in the period analyzed is pasture (5%), making extensive cattle ranching the activity that has most degraded forests throughout the country, and finally the use category of secondary forests has also recorded an increase although it is very small (only 1%) compared to the other categories that gained surface. In this sense, the agricultural areas also reflect a tendency to gradually increase their surface. This requires a technical intervention that can help transform extensive crop areas into diversified areas of vegetation coverage that protect soils and increase the livestock stocking rate per surface unit and improve the technical management of their areas to reduce the increase in acreage in this category.

According to the analysis and publications of the National Forest Inventory and national and international institutions (MAGFOR, GTZ), the main historical cause of degradation and deforestation in Nicaragua has been cattle breeding (Arnold, Franz., 2010), thus confirming the results of the exercise carried out for the period from the year 2000 to 2009.

This data represent the trends in ecosystem degradation in Nicaragua, and places extensive cattle ranching as the main driver of change and the one which most stimulates forest degradation. In numerical terms this represents 82% of the change surface. Agriculture contributes 7% of the degraded surface and the degradation of secondary forests due to extracting activities represents 11%.

There is a lack of cattle ranching regulation and technological modernization in the country in order to reduce the expansion of cattle raising. The cattle raising production units should be modernized to increase the livestock stocking units per acre. This is the key element to slow down the degradation occurred due to this activity.

In the case of agriculture, it is a possible to guide a productive development program that encourages the development of different products for food security and export of goods and products that can be inserted into the organic food market by implementing a traceability system of the food produced.

It is appropriate to develop a program to improve and mitigate firewood extraction through specific programs of improved stoves and establish energy plants in areas of high population density. These three elements of accelerated degradation (livestock, agriculture and firewood demand) must be comprehensively addressed with proposals for alliances and shared obligations among institutions, universities, production associations and communities committed to changing these scenarios of poverty and institutional neglect.

The data obtained in the previous analysis was found to have an important consistency. When compared with the rates of change in other decades (1980 and 1990), similar results to those obtained in the previously mentioned decades were obtained (FRA 2000).

#### **Multi-criteria Analysis**

Whereas the study of ENDE-REDD+ areas is part of the field of territorial analysis, this study presents a methodology based on the integration of Geographic Information Systems and Multi-criteria Evaluation Techniques (EMC) to obtain a reception capacity model to facilitate locating areas of deforestation and degradation that could potentially be ENDE-REDD+ approach implementation areas. Thus, building a raster and vector digital database which includes biophysical, environmental, socio-economic and land use variables linked to territorial planning, defining the surface where scenarios of degradation and deforestation can occur.

The evaluation was performed with a weighted linear addition application in problems of single objectives and multiple criteria, as in this case. From this analysis valuable information was generated the assisted the decision making process, particularly in land use definition problems, production activities and territorial management.

## Methodology

The Analytic Hierarchy Method was used in the selection and prioritization of ENDE-REDD+ mechanism areas. The method consists in assigning indicative weights to groups of variables for the biophysical, environmental, social, productive, and soil use criteria, setting a weighting relative value against other variables to balance all the aspects related to degradation and deforestation.

As previously mentioned, an analytical hierarchy matrix was constructed beginning with the number of weighted variables for each criterion and comparing them with the importance of each variable on each other (aij). In this way we obtain the level of ENDE-REDD+ potential as the main element in accordance with the assignment of weights (wj) of each variable. The result is a normalized geographic layer which provides a quantitative measure of the consistency of value judgments between criteria.

In the implementation of the method, multiple GIS tools are used to capture, construct and manage a digital database of the entire territory to which the Multi-criteria Evaluation techniques are integrated to make the assessments.

The procedure is divided into three phases: The first has to do with gathering mapping data obtained in the information inventory, and previous studies to build a digital database with the necessary transformations of geographic formats to use geographic layers as spatial variables. The second phase includes the activities developed for the assessment of the variables included and consultation with the multidisciplinary team that issues their ratings. Finally, in the third phase, we obtain the preliminary priority model, to later use to consult with all the stakeholders and obtain the final selection model of areas with ENDE-REDD+ potential.

Starting with the geographic layer obtained as a result of the SIG operations, a set of tables have been generated that numerically describe the interactions of the different variables that integrate the model.

For the purposes of determining the areas that meet the objectives of the ENDE-REDD+ mechanism, it has been possible to identify and assess the size of areas being degraded by farming, ranching and extraction activities, in protected areas and the agricultural frontier.

According to the model, the ENDE-REDD+ potential identifies 4 levels of importance: Low, medium, high and very high. For purposes of selecting the highest priority area, the area corresponding to high and very high category was chosen.

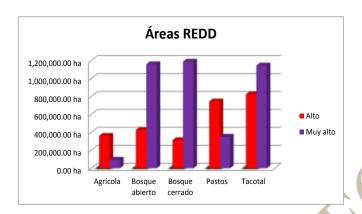


Figure 21. Graphical representation of areas with high and very high ENDE-REDD+ potential, according to soil type. Source: By the Authors, 2012.

In total, the ENDE-REDD+ potential occupies an area of 6,702,599.46 ha. It is distributed mainly in the areas of open broadleaf forests, closed forest and areas of secondary forests areas, forest formations of medium to high evergreen forests of warm and humid areas (18%), high evergreen forests areas that are moderately cool and wet (Rain Forest, 15.1%) and medium or high sub-evergreen Forests of moderately warm and humid areas (10.7%). The ENDE-REDD+ potential area represent 56% of the national territory.

Agriculture occupies 8% of the total surface of the ENDE-REDD+ area. The livestock area represents 16% of the total ENDE-REDD+ area and 9% of the national territory. Social indicators show that 70% of the indigenous territories in Nicaragua account for the highest levels of poverty, illiteracy, and low access to basic services .

It is important to point out that in protected areas Potential network is found mostly in areas with Nature Reserve categories, highlighting the area of BOSAWAS with a total of 558,271.61 ha with ENDE-REDD+ potential; Cerro Silva with 192,328.25 ha and Cerro Wawashang with 153,032.09 ha. In the category of Biosphere Reserve, the Indio-Maiz reserve has an area of 315,655.76 ha. In the category of Wildlife Refuge it is important to highlight the area of Los Guatuzos with 43,482.24 ha and the Río San Juan Wildlife Refuge with 44,517.43 ha.

In the National Parks, it is important to point out Cerro Saslaya with an ENDE-REDD+ area of 63,130.56 ha and the Archipelago of Zapatera with 12,497.09 ha. In the category of Genetic Resource Reserves, Yucul represents an important area with 5,713.70 ha and Apacunca with 1,573.19 ha. Finally, in the Natural Monument category, the Solentiname Archipelago has a significant portion of ENDE-REDD+ area with 17,950.04 ha.

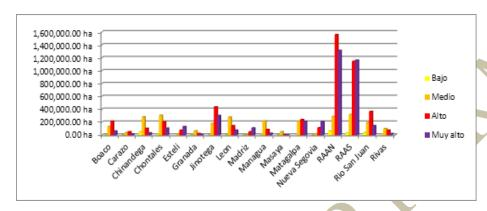


Figure 22. Graphical representation of areas with ENDE-REDD+ potential by departments. Source: the Authors, prepared with multi-criteria data, 2012.

The North Atlantic Autonomous Region (RAAN) has 89% of the area with ENDE-REDD+ potential (2, 875,274.38 ha), which represents 24% of national territory. It accounts for 8% of the entire national herd and 16% of the areas of pasture, the forest area covers 13% and 18% of the agricultural frontier area.

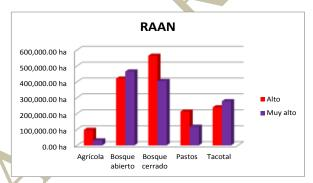


Figure 23. Areas with ENDE-REDD+ potential, RAAN. Source: the Authors, 2012.

Second in importance to the ENDE-REDD+ Mechanism is the South Atlantic Autonomous Region. It represents 2, 312,392.17 ha (19% of the national area with ENDE-REDD+ potential). 51% of the RAAS is occupied by the agricultural frontier, which represents 20% of the arable land in the country. CEI 7% (825,139.31 ha) of the total area corresponds to forest ecosystems. Cattle raising contributes 37% of the national herd and 24% of the grazing areas. This region accounts for 29% of indigenous territories and has very high rates of extreme poverty, illiteracy and lack of access to basic services.

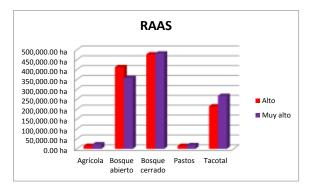


Figure 24. Areas with ENDE-REDD+ potential, RAAN. Source: the Authors, 2012.

In third place of importance of areas with ENDE-REDD+ potential is the Department of Jinotega, which has an area of 744,246.00 ha (6% of national area and 8% of the ENDE-REDD+ area). The Municipality of San Jose de Bocay should be highlighted. It contains 3% of the ENDE-REDD+ area of Nicaragua and 2% of the total national area.

# Assess existing human and material resources of the country, as well as capability and capacity needs

Nicaragua has the elements necessary for the implementation of potential approaches in order to develop a baseline. It has both environmental and socioeconomic information which makes it possible to develop comprehensive models that provide a vision of the historic state of the items required by the ENDE-REDD+ mechanism, as well as to determine the possible trajectories and future results and their application at the National and Sub national level.

In Nicaragua the main achievements reached in the governance process have allowed for significant progress in communication and alliances with regional governments, which has allowed an active participation of the indigenous communities representatives in the country, and has promoted local participation and consultation of the different stakeholders involved and interested in the development of the forest sector in the country.

Some of the country's limiting factors in this respect are: Limited number of personnel trained inn information processing, technical and personnel constraints in district offices in the interior of the country, the lack updated equipment to support databases, among others.

In addition there is information that needs to be updated and more accurate as well as being validated with the appropriate institutions, and it is also necessary to strengthen the technological and institutional capabilities at the national level and improve procedures and recording systems, as well as filed surveying information, so that they are more accurate.

There is a low institutional budget, it is necessary to improve communication between the competent authorities, strengthen institutional management and forest governance, strengthen the technical capacities of the public and private sectors and of communities, and establish appropriate financial mechanisms for the forestry sector.

#### Develop a work plan that identifies the main steps and envisioned studies

# Step 1. Construction of input variables for modeling

This includes the collection of primary and secondary sources to feed the database, review the variables of interest for analysis and quality control of data to be used.

The following types of input data will be taken into account:

 Remote sensing applications that include forest cover analysis and the use of various tools of the Geographic Information Systems (SIG) for the best interpretation of the coverage of the country.

- 2. Field measurements, including the existing forest inventory data to date.
- 3. Biophysical variables, including weather and environmental variables (precipitation, temperature, among others). Includes information on downscaling of global climate models.
- 4. Anthropogenic variables (socio-economic and production), that include the identification and mapping of agents of deforestation and degradation.
- 5. Macroeconomic and development trends anticipated for Nicaragua. This includes variables such as expected GDP growth, birth rate or population growth, energy and transportation sector development, as well as trends in external and internal migrations.

Each of the variables to be included in the analysis will go through a parameterization process, which involves selecting the most appropriate values for the national reality.

#### Step 2. Building baselines and predictive models of changes in soil use change and CO<sub>2</sub> emissions

Predictive models of land use change will be built based on the country's expected development trend. For this, we will develop a multi-criteria analysis with spatial analysis techniques through GIS.

To make estimates of emissions and absorption of the baseline, the framework of the IPCC will be used as a base, the Good practice guide specifically for UTCUTS and AFOLU (2006), the guidelines of the Greenhouse Gas Inventory of the AFOLU sector (Agriculture, forestry and other land uses). Likewise, it is also expected that the general guidelines of the FCPF Guide will be followed, and a review of the methodologies suggested by GOFC-GOLD sourcebook in REDD will be carried out. The analysis will be made through the platform and GIS applications through the use of ArcGIS, ERDAS and IDRISI.

#### Step 3. Quantification of results (observed and trends)

The qualitative and quantitative results of the use changes observed during the years 2000 to 2009 and the trends of changes in use and emission reductions until 2030 will be presented in graphic, spatial and tabular form. The estimated data will be: changes in forest areas and other woodlands (in hectares per year), the trend of these changes for a 20 year horizon (change of area per year),  $CO_2$  emissions and absorption for the period 2000 to 2009, and expected emissions/absorptions in the next 20 years.

#### Step 4. Evaluation of results at different scales

The results will be presented in different areas of national and regional consultation so key local stakeholders can assess the draft versions of the baseline study. At this stage the revision of the national scenario study and evaluation of the relevance and feasibility of national baselines will be planned.

#### Step 5. Displaying the Results

Results will be displayed though GIS, in spatial and tabular formats, digital maps with spatial projection will be provided, and transparent databases and estimates, from reliable sources, that are accurate and with acceptable margins of error to meet the standards of the IPCC and FCPF, will be provided.

Incorporates a spatial breakdown of changes in forest cover, using GIS or other techniques, production of carbon baseline maps, etc.

To perform the analysis of soil use change, 2 images were selected for two dates, 2000 and 2009. The year 2000 image was obtained through the webpage of the U.S. Geological Survey (USGS), the image for 2009 was prepared by the Agency for the Cooperation of the Republic of China (Taiwan). The state of vegetation was determined by calculating the Index Normalized Difference Vegetation Index (NDVI), then each type of vegetation was identified through the current use cover of MAGFOR 2000.

The rates of change in land use were determined for each class of vegetation, with particular interest in forest areas that changed; subsequently maps of soil use change were developed for the following departments: RAAN, RAAS, Jinotega, Matagalpa and San Juan River.

# Try using historical data to develop the RL for the recent past in order to produce a realistic RL, approximately the last 10-15 years.

To estimate the rates of deforestation we have historical data from over 50 years. For the biophysical variables, socioeconomic anthropogenic and socio-economic data we will be have at minimum of 10 years of historical data. It is also good practice to limit the projections to about two or maybe three decades into the future.

For the evaluation of the baseline quantitative and qualitative results will be presented on the changes of use within the period 2000-2009 and the changes and the expected emissions will be projected until 2030. This data includes: changes in the areas of forests and other woodlands, the trend of these changes to a horizon of 20 years,  $CO_2$  emissions and absorption for the period 2000 to 2009, and emission-absorption expected in 20 years.

Create a RL development around the main causes of deforestation and forest degradation and the other REDD-plus activities. This will enhance the links between the RL, the options of the REDD-plus and the MRV system design.

In Nicaragua, we will develop a national baseline to analyze the historical conditions and trends in the changes of land use as well as in emissions and absorption derived from forest conservation, increased forest reserves, the management of forests and other wooded land, and the processes of deforestation and forest degradation in the country.

The baseline will be coordinated by the institution that is the focal point for ENDE-REDD+ (MARENA) with support from INETER and INAFOR, by the implementing unit of ENDE-REDD+, and in coordination with other key institutions, and will be developed by national personnel with expertise in Geographic Information Systems (GIS) and Geodesy.

The construction of the national scenario will have technical inputs from research institutions, government institutions, NGOs and universities in order to develop a comprehensive methodology that includes multiple factors (direct and indirect) as well as social, economic and environmental factors involved in deforestation and forest degradation in the country.

Satellite imagery (Landsat, SPOT, and others) currently available in the years 1988, 1989, 1990, 1996, 1998, 1999, 2000, 2006, 2009 and 2010, as well as images acquired in the future will be used to estimate patterns of soil use change or historical changes.

The IPCC guidelines for the National Greenhouse Gas Inventory, the IPCC Good Practices Guide (2003) for the UTCUTS sector, industry guidelines for the AFOLU sector and the GOLFC-GOLD guide will be followed. This implies that activity data and factors suggested the IPCC to assess in a more

comprehensive way the emissions and absorptions of the forest ecosystems and their dynamics with other land uses will be included.

If there are significant differences between regions in the current and future development of deforestation and forest degradation drivers, then regional scenarios will be planned where needed.

# Produce a realistic and defensible baseline that will be subject to public review as well as reviewed by colleagues

The qualitative and quantitative results of the baseline will be displayed through GIS, in graphical, spatial and tabular form. Transparent databases and estimates that meet the standards of the IPCC and FCPF will be created, to later be presented in different consultation spaces at the national and regional level, so that key stakeholders will be able to assess them. Additionally, the possibility of implementing baselines at the subnational level will be evaluated.

TABLE 34. Activity, Timeline and Estimated Budget Summary of the Baseline

Main Activity Sub-activities		_		imated Cost usands of L		
		2012	2013	2014	2015	Total
1. Information and	1.1. A comprehensive review of all data gaps and existing capabilities	\$5				\$5
existing capabilities assessment	1.2. Definition and review of key national concepts (including workshops with local stakeholders)	\$25				\$25
Capacity building to develop the baseline	2.1. Equipment acquisition (computers, broadband, antenna, software, hardware, etc.) to improve existing capabilities at national and sub-national levels, and to improve registering forest inventory data.	\$50	\$50			\$100
scenario for subsequent monitoring.	2.2. Building national and regional capacities needed to support the development of baseline scenario and to monitor it in the short, medium and long term. Includes 2.2.1 - 2.2.3	\$20	\$20			\$40
R	3.1. Selection of activity data	\$5				\$5
3. Selection of activity	3.2. Selection of the level of accuracy	\$5				\$5
data and the level of accuracy	3.3. Improve the level of accuracy: Design and implement study of forest biomass estimates through estimates of national allometric equations representative of the national diversity.	\$30	\$40			\$70
4. Determination of a standardized methodology to develop the baseline scenario.	4.1. Review and implementation of a standard methodology to define a baseline scenario and variables at a national level (See details of the proposal in section 3.3).	\$30				\$30

	f ( f c r	1.2. Evaluation of the relevance and feasibility of sub-national scenarios analysis of trends in deforestation and forest degradation to identify significant differences between sub-national and national scenarios). (Includes consultation with local stakeholders).	\$20	\$10		1	\$30
	t t s a	1.3. Review, adjustment and validation of the multi-temporal analysis methodology to adjust the national coverage map, specific to the development of baseline and 20 years projections. (Includes consultation with local stakeholders).	\$10		2		\$10
	t t v e a	4.4. Review, adjustment and validation of the multi-criteria analysis methodology, of the results of the emissions baseline without REDD+ measures, and the emission-absorption scenario with REDD+ actions, specific to the development of a paseline and projections to 20 years.	\$20	\$10	<b>)</b>		\$30
5. Prop baselin	ne p	Consultation and final validation of the proposed scenarios: BAU with and without REDD+ measures See details of the proposal in section 3.3).	<b>Y</b>	\$30			\$30
Totals			\$220	\$160	\$0	\$0	\$380
Nation	nal Government		Ì				
			\$100	\$100	\$0	\$0	\$200
FCPF							
	DD Program (if appli	cable)					
UN-RE	DD Program (if appli er Development Ally						
UN-RE Anothe		1 (name)					
UN-RE Anothe Anothe	er Development Ally	1 (name) 2 (name)	\$120	\$60	\$0	\$0	\$180

# Component 4: Design Systems for National Forest Monitoring and Information on Safeguards

- Indicate why you are designing the monitoring system, for example, deforestation and degradation and other elements of 'REDD plus'.
- Propose how the system will face changes in forest land use, the evaluation of changes in the carbon inventory and which carbon reservoirs will be included
- Describe the criteria and processes to be used in the design of the monitoring system
- Evaluate the technological options and selection of the methods that will be used to measure, report and verify changes in carbon stocks.
- Encourage participation of local communities, NGOs and numerous agencies or government institutions, as well as the private sector to support the MRV system design and evaluate the scope and function in its implementation
- Countries should indicate in this component of the R-PP how they intend to conduct analytical activities and other activities to determine the way they address the shift in their MRV system.

## Design of a comprehensive monitoring system

The design a national forest monitoring system in accordance with the scope of ENDE-REDD+ is an aspect that is still under construction in the national ENDE-REDD+ process. While there is consensus on what aspects should be monitored (changes in coverage, degradation, biodiversity, etc.), it is extremely difficult to coordinate inter-institutional and multidisciplinary efforts that are able to visualize the reach beyond that of the forest monitoring system and that take into account the potential benefits that the system could have in the medium and long term for Nicaragua.

It is therefore necessary, during the preparation phase of the ENDE-REDD+ strategy to analyze with key stakeholders (Levels 1, 2 and 3 of the ENDE platform-REDD+) various aspects to answer the following questions:

1) Is it feasible to use environmental, forest and socioeconomic variables that are currently collected systematically in various national and regional entities, and if so, what new variables and indicators should be incorporated?, 2) how can be the current monitoring initiatives be adjusted and improved to form a robust recording, control and verification system of our resources? 3) what should be the institutional arrangements necessary for the national monitoring system to be cost-efficient once the ENDE-REDD+ implementation activities in the country begin? And, 4) what is the best technical option, adapted to the national conditions, to define the forest monitoring system and its co-benefits? 5) what structural are substantial, intra-institutional and inter-institutional changes are necessary, to implement the national monitoring system at a regional and national level?

To discuss these issues within the different platforms of consultations at regional and national levels, it is necessary to have key information available which has been previously systematized so as to facilitate the discussion of the above mentioned questions, and of course to assist in the decision-making process. Therefore, part of efforts to develop this component 4, will be aimed at overcoming the existing information gaps, some of which have already been mentioned in other sections of this document as well as other aspects relevant to the monitoring issue, which are described below:

- 1. Diagnosis of strengths and gaps in information of flora and fauna, past, present and future monitoring plans.
- Diagnosis of current capabilities, intra-institutional and coordination strengths and weaknesses
  to implement a comprehensive monitoring system that takes into account forest carbon,
  biodiversity and safeguards at the regional and national levels.
- 3. Diagnosis of strengths and weaknesses of the existing forest, environmental and social monitoring systems.
- 4. Lessons learned from projects of forest and agro-forestry incentives developed in the country to date.

# Institutional and operational advances to facilitate forest monitoring<sup>64</sup>

Designing a national monitoring system in Nicaragua has seen significant progress in institutional and operational aspects. Some of the key aspects are described below:

- The national monitoring system with an ENDE-REDD+ focus fits well under the auspices of the National Forestry institute for the issues of forest and carbon monitoring. In the case of biodiversity and co-benefits it fits more closely under the mandate of the Ministry of Environment and Natural Resources (MARENA). For the design of a national recording, monitoring and verification of ENDE-REDD+ activities system, a comprehensive analysis to improve the efficiency of the current forestry and environmental data or statistics collection system will be carried out.
- To monitoring forest governance, forest governance and institutional performance indicators have been established, which are recorded annually since 2007. Some of these indicators are: number of active opportunities for citizen participation and direct democracy, e.g. formed GOFOS, COMUFOR, COREFOR, CODEFOR<sup>65</sup>, how much of the budget is designated for forest districts (decentralization of functions), among others.
- To monitor the existence of Carbon stocks reserves on three main sources will be taken into account: 1) national forest inventory (INF) conducted between 2007-2008, 2) forest exploitation records, and 3) records on exported timber products.
- With respect to the INF, INAFOR they have started planning, with their own funds, the nationwide INF plot monitoring plan. In 2011, the re-sampling of some sampling units (UM) in the Pacific are of the country began. Currently Nicaragua receives funding from the World Forest Institute to resample 92 MUs located in the Pacific, RAAN, RAAS and Rio San Juan. These surveys will be conducted between 2012 and 2013, and will allow to estimate changes in density, volume and biomass in forest areas.
- With regard to forestry exploitation records, INAFOR plans to integrate a GIS database with all
  forest sites under active forest management plans. Other aspects to consider are the statistics of
  exported wood products in Nicaragua. For this, it has been suggested that the INAFOR and the
  Central Bank of Nicaragua jointly review the variables and indicators used by the BCN, to share
  variables and criteria that can be included in the ENDE-REDD+ SMRV:
- To record the increase in forest carbon stock reservoirs, increased control and registration of forest plantations established nationwide is expected. Key INAFOR instances for this are: SIRCOF, DIF,

http://www.inafor.gob.ni/images/documentos/Boletin/Boletin\_Forestal\_Actualizado1.pdf

\_

<sup>&</sup>lt;sup>64</sup> INAFOR 2009. Statistical Bulletin of the Forest Sector.

<sup>&</sup>lt;sup>65</sup> GOFOS: Forest Governance Cabinet, COMUFOR: , COREFOR: , CODEFOR:

Ministry of Development; however, municipal and local associations play an important role in the municipalities and autonomous regions. Likewise, through the re-sampling of the INF UMs it will be possible to assess changes in volume densities and biomass in areas outside of forests.

A positive aspect is that the instances that currently record or report forestry and environmental
variables, indicators and statistics, including: INAFOR, MARENA, BCN, MAGFOR, INIDE, all have
websites that usually updated with relative ease and at a low cost.

# Components of the monitoring system

The monitoring of forests in the ENDE-REDD+ is proposed in three components, namely: i) biophysical, which involves the coverage analysis and the rates of change; ii) biodiversity, which includes benefits and co-benefits of the forest and iii) safeguards, including social, environmental and of the rights of indigenous and Afro-descendant peoples.

#### i) Biophysical component

In this option the existence of carbon stocks (forest density) and the deforestation rates (change in coverage) should be calculated every two years (as decided by the SBSTA, COP17). This would mean we need to maintain updated field data, which would be registered under the ENDE-REDD+ national forest monitoring system. To evaluate this option, both field sampling and satellite images analysis technology will be taken into account, trying to develop the most cost-efficient option.

Reducing emissions and the deforestation rates at a national level would be estimated using the differences in carbon stocks and forest cover, and between the baseline values (base year = 0) and the estimates in each new measurement. For this option, it is necessary to estimate the annual deforestation rate or the rate of forest recovery in a given period.

The new INF sampling during 2012 and 2013 (both the UMs previously measured as well as the establishment of new plots), will be taken into account to obtain more precise estimates of changes in coverage, density, volume, and biomass change, and to assess the health of the different types of forest and woody vegetation in areas outside forests, according to the samples. This new in situ data will allow for an overview of the changes in coverage during the period 2008 - 2012 (4 years), as well as making it possible to re-calculate the ratio estimators and sampling errors of the INF.

The combination of satellite remote sensing, in situ (field) measurements, and simulation models will also be taken into account. This combination of technologies and methods has proven to be a powerful tool to develop robust data about the current state of the ecosystems and of the dynamic trends in the terrestrial biosphere, which includes forest resources, at a national, sub-national and local level (Turner et al. 2004, Rahman 2007<sup>66</sup>). The quality of this monitoring system will be depending on the availability of information and the ultimate goal of this type of analysis. All these aspects will be evaluated during the construction/analysis of the national monitoring system workshops.

#### ii) Biodiversity Component

For the biodiversity component, ideally variables of forest biodiversity and wildlife should be taken into account. However, this represents a real challenge for the country, because there are many specific

<sup>&</sup>lt;sup>66</sup> Rahman M. M. 2007. Tropical Deforestation and Carbon Emission: Estimations Based on Remote Sensing. Dresden University of Technology, Germany. 239 p.

inventories of wild flora and fauna taken from various parts of the country, but there is no systematization of the sampled data (annual, biennial, etc.).

For this reason, we proposed that, during the national workshops, specific working groups be conformed to address the topic of biodiversity monitoring within ENDE-REDD+. The variables and indicators that will integrate the monitoring system should be discussed, as well as the feasibility of sampling data in a systematic way.

iii) The social, environmental and rights of indigenous peoples and Afro-descendants safeguards component defined in component 2d.

# Forest Monitoring at a sub-national level

Currently the RPP proposes a monitoring system that includes dialogue activities, local consultations and feasibility studies necessary to explore the preparation of the sub-national monitoring system, mainly for the following circumstances:

- The dynamics of the causes of deforestation and degradation can significantly vary when comparing the national scenario with a more local or regional scale.
- The RPP proposes to select an initial sub-national phase, 2 regions in which they should assess the feasibility of the monitoring sub-national system. These are: The North Atlantic Autonomous Region (RAAN), and the South Atlantic Autonomous Region (RAAS). In a second phase it is expected to include Rio San Juan (RSJ), Jinotega and Nueva Segovia (NS). These sites were selected because they are the regions where the highest forest coverage of the country is located.
- The Caribbean coast is an area with a high occurrence of natural phenomena like hurricanes and storms that affect the development of ecosystems, mainly forests, Therefore climatic variables should be considered with greater weight in this area of the country, so that in order to internalize the inherent climate risks for different areas of the country.
- Some studies of land use change indicate that the impact of the causes that drive the historical changes in land use vary from one region to another (e.g. between RAAN and RAAS). For this reason, it is necessary to evaluate the existing information and generate new analysis that will allow making decisions regarding the definition of sub-national settings.
- During 2012-2013 we expect to analyze both the relevance of a national stage, as well as subnational scenarios, to estimate the changes in coverage and to define the drivers of deforestation and degradation in a detailed manner for each region of the country.

#### Collaboration with local and international organizations

Nicaragua's government plans to make strategic alliances with various countries and organizations to ensure some of the inputs necessary for the development of the 'baseline' study for the implementation and monitoring of this baseline at a national level. Some strategic alliances that are suggested are:

a) Government of Taiwan Currently has a cooperation agreement with Nicaragua to provide high resolution satellite images for some protected areas with high priority for the National System of Protected Areas (SINAP). Added to this, Taiwan donated to Nicaragua a high resolution mosaic image of the entire country, and this donation could potentially be obtained with a frequency of at least every four years.

- b) The U.S. government: Potentially can work with Nicaragua to provide satellite imagery at a lower cost or by way of donation.
- c) German Cooperation (GIZ): A partner and key contributor to the improvement process in the forestry sector in the country (forest governance, chain of custody, forest certification, among other topics). GIZ is the entity that has financed the preparation of ENDE-REDD+ readiness plan (RPP). There is the possibility of technical and financial support in some studies or activities necessary for the preparation of the Readiness phase of the country under the framework of REDD CCAD-GIZ program, and in this regional program, GIZ will be the coordinator of some of the activities to be developed in Nicaragua.

The Sustainable Management of Natural Resources and Development of Business Capacities (MASRENACE) is part of GIZ, that part of their support has benefited the political management (governance) and as a driver or facilitator of the ENDE-REDD+ topic in the national structures but mainly in the Caribbean coast, which is its principal place of influence.

- d) UNDP: Is a belligerent partner of MARENA on adaptation and mitigation to climate change topics. It is therefore a potential partner who can finance some activities that are complementary to improve the information available, the baseline and the capabilities to implement an ENDE-REDD+ mechanism in the future. Currently, UNDP is financing most of the projects developed on mitigation and climate change adaptation and that are coordinated by the General Management on Climate Change MARENA.
- e) Other organizations/agencies that currently collaborate on various national environmental and forestry initiatives: FAO, Denmark, AECI, SDC, among others with an interest in joining the process of drafting the ENDE-REDD+ strategy. It is likely that with the support of some of these instances it will be possible to finance part of the activities required to improve the capabilities, quality of available information and the different processes for ENDE-REDD+.
- f) A strategic alliance of the Government of Nicaragua through MARENA and INAFOR will be struck with the World Forest Institute (WFW for its acronym in German)<sup>67</sup>. Level I of the ENDE-REDD+ platform approved this alliance last May, so these bodies are expected to sign a collaborative agreement between the parties, known as Memorandum of Understanding (MoU). This agreement or MoU aims to carry out joint research activities on issues of reducing deforestation and forest degradation (that is ENDE-REDD+), applied research relating to forestry in the tropics and generate contributions towards the development of the ENDE-REDD+.

Research proposals that will be undertaken during 2012-2013 will require scientific and technical team, both from the WFW Institute as well as from national authorities. The work topics are related to the condition of forests in the RAAN, therefore MARENA, INAFOR and URACCAN are considered the main local partners, leaving open the possibility to include, as needed, the participation of other national regional and/or territorial entities.

The research proposals are: 1) develop an adaptive monitoring system for the assessment of forest degradation, 2) develop a support system for decision making in the design of tailored

\_

<sup>&</sup>lt;sup>67</sup> The IFM through research and consultations contributes to the conservation and development of the world's forests. Its objective is to create concepts and strategies for the sustainable management of forests by the entire world, in terms of macro-ecologic, economic, social and political conditions. The WFW is a member of the Johann Heinrich von Thünen-Institut Ministry (VTI)<sup>67</sup> (<a href="www.vti.bund.de/wfw">www.vti.bund.de/wfw</a>). The WFW institute has developed technical scientific research and collaboration on REDD topics in countries such as Brazil and Madagascar. Currently it is broadening its research to include REDD+ in Nicaragua.

incentives and alternative plans for land use, 3) potential for reducing deforestation and forest degradation through scenarios of land use changes.

Funding for activities will be provided by the WFW, for example: workshops, interviews and field inventories, which will be coordinated with local, territorial and national authorities. Likewise, the guidelines of the principles of free, prior and informed consent will be followed, prior to carrying out any development activities in indigenous territories in Nicaragua. The key entities to carry out these activities in the country are: URACCAN and INAFOR. URACCAN will be the main actor and the coordinator of the studies that will be developed in the RAAN, and INAFOR will be the key entity for the development of forest inventory sampling nationwide.

# Lines of Action of the current monitoring system

- 1) Develop dialogue and coordination with key stakeholders to define the substantive features of the monitoring system.
- 2) Designing the ENDE-REDD+ monitoring system with feedback through dialogue and consultation at the subnational and local level.
- 3) Develop a national consultation of the forests, biodiversity, co-benefits of forest and safeguards monitoring system (SMBBCS)
- 4) Adjust the roles and the general framework competence at the different national, subnational and local levels of ENDE-REDD+.
- 5) Develop a pilot multipurpose, multi-level monitoring project, preferably at the sub-national level.
- 6) Develop an assessment and systematization of the pilot experience.
- 7) Acquire equipment, improve technological capabilities and establish a technological platform for the forest monitoring system.
- 8) Check and ensure that the monitoring system not only measures the present and future changes in carbon *stocks* and emissions of CO<sub>2</sub>, but also the co-benefits of the forest and the ecosystem services in the social, the social, economic and environmental impacts that the ENDE-REDD+ measures will have in the short, medium and long term for the local and indigenous communities in the country.

TABLE 35: Action lines of the monitoring system

Lin	es of Action of the current monitoring system	Activities	Т	od	
			2012	2013	2014
1.	Develop a dialogue and coordination of key stakeholders				
2.	Design the ENDE-REDD+ monitoring system obtained from feedback through dialogue and consultations.				
3.	Develop a national consultation of the SMBBCS monitoring system				
4.	Adjust roles, competencies				
5.	Procure equipment, improve capabilities and technology				
6.	Develop a monitoring pilot project				

7.	Develop a monitoring pilot project		
8.	Develop systematization		
9.	Verify and ensure that the monitoring system is		
	comprehensive		

#### **Identified limitations**

The main technical constraints to implement ENDE-REDD+ activities are due to the lack of a systematic technical training according to the new needs of national entities, due in part to a lack of funding. With the current national budget of public entities it is difficult to cover all the training and technological upgrading needs with their own funds or even with the national budget.

National capabilities for the analysis of coverage, satellite images, multi temporal analysis, among other procedures and activities based on the Geographic Information Systems (GIS) are still limited. Few have an excellent technical basic knowledge of these tools, despite the efforts to technical training team that has been developed in various institutions of the country with funding from international cooperation. Additionally, most state agencies have some minimum equipment to carry out their duties, but it is outdated in terms of hardware or software, or both, or do not have the necessary software for these tasks.

On the other hand, local and regional capabilities are even more limited, especially in indigenous and Afro-descendant communities. However, ahead of to this ENDE-REDD+ process several initiatives have helped train the Caribbean communities on issues of climate change, risk management, adaptation to climate change and the role of indigenous women in facing climate change<sup>68</sup>. We recognizes the successful efforts of organizations like URACCAN, Masagni, CADPI, among others, that have contributed that these issues are addressed within the indigenous and African descent communities, and that each time they have significantly reduced the gaps in technical capabilities in the Caribbean zone of Nicaragua.

## Main activities to develop

- 4..1 Equipment and infrastructure
- 4.2 Technical training
- 4.3 Technical assistance (experts)
- 4.4 Development of a comprehensive monitoring program focused on the categories and attributes for which the baselines were set (Chapter 3) including governance factors, cobenefits and safeguards, at the regional, territorial, local level
- 4.5 Implementation of the pilot monitoring program in priority areas (test and adjustments)
- 4.6 Establish a carbon accounting system integrated into the national (regional)GHG reporting systems and the specific needs of MRV for REDD+
- 4.7 Development of an independent system of verification and certification according to the credibility requirements established at a national and international level

<sup>&</sup>lt;sup>68</sup> Tebtebba Foundation. 2011. Indigenous Women, Climate Change and Forests. 314 p.

4.8 Improve the monitoring capabilities of national entities, such as local groups (indigenous and rural communities), for monitoring carbon as well as biodiversity, ecosystem services, environmental and socioeconomic assessments (SESA and safeguards)

**Table 36: Activity, Timeline and Budget Summary of Estimated Monitoring** 

		Estimated (	Cost (in thous	ands of US\$)	
Main Activity	2012	2013	2014	2015	Total
4.1. Equipment and infrastructure	\$180.00	\$140.00	\$120.00	\$0.00	\$440
4.2. Technical training	\$45.00	\$30.00	\$30.00	\$0.00	\$105
4.3 Technical Advice (specialists)	\$30.00	\$30.00	\$20.00	\$20.00	\$100
4.4 Development of a comprehensive monitoring program focused on the categories and attributes for which baselines were set (Chapter 3) including governance factors, cobenefits and safeguards, at the regional, territorial, local level	\$60.00	\$70.00	\$20.00	\$10.00	\$160
4.5 Pilot application of the monitoring program in priority areas (tests and adjustments)			\$270.00	\$270.00	\$540
4.6. Establish a carbon accounting system integrated into the GHG national reporting systems (regional)and the specific needs of MRV for REDD+		\$30.00	\$20.00	\$100.00	\$150
4.7 Development of an independent verification and certification system according to the credibility requirements established at a national and international level.	4	,	\$15.00	\$45.00	\$60
4.8 Improve the monitoring capabilities of national authorities, as well as of local groups (indigenous and rural communities), for monitoring carbon, biodiversity, ecosystem services, and environmental and socioeconomic assessments (SESA and safeguards)		\$55.00	\$55.00	\$55.00	\$165
Totals	\$315	\$355	\$550	\$500	\$1,720
National Government					\$0
FCPF	\$100	\$210	\$0	\$0	\$310
UN-REDD Program (if applicable)					\$0
MASRENACE Program phase III					\$0
Regional program REDD-CCAD-GIZ					\$0
Another Development Ally 3 (name)	\$215	\$145	\$550	\$500	\$1,410

# 4a National Forest Monitoring System

#### Standard 4a the R-PP text needs to meet for this component: National Forest Monitoring System

The R-PP provides a proposal and work plan for the initial design, on a stepwise basis, of an integrated monitoring system of measurement, reporting and verification of changes in deforestation and/or forest degradation, and forest enhancement activities. The system design should include early ideas on enhancing country capability (either within an integrated system, or in coordinated activities) to monitor emissions reductions and enhancement of forest carbon stocks, and to assess the impacts of the REDD-plus strategy in the forest sector.

The R-PP should describe major data requirements, capacity requirements, how transparency of the monitoring system and data will be addressed, early ideas on which methods to use, and how the system would engage participatory approaches to monitoring by forest—dependent indigenous peoples and other forest dwellers. The R-PP should also address the potential for independent monitoring and review, involving civil society and other stakeholders, and how findings would be fed back to improve REDD-plus implementation. The proposal should present early ideas on how the system could evolve into a mature REDD-plus monitoring system with the full set of capabilities.

(FCPF and UN-REDD recognize that key international policy decisions may affect this component, so a staged approach may be useful. The R-PP states what early activities are proposed.)

## Please provide the following information:

- Summarize your proposed approach to designing the monitoring system in the space below in less than five pages;
- Fill in the budget and funding request in Table 4-2 (the detailed budget and funding data go in Component 5);
- If necessary, provide a more detailed plan and/or draft input to ToR for the necessary activities as Annex 4.

## Add your description here:

This section of absorption and removals responds to the greenhouse gases inventory system in the framework of national communications and a nationwide strategy for carbon neutrality. It will later be determined if it is necessary to develop this section. However, these activities will be related to the conservation of forests, increasing carbon stocks, forest restoration, sustainable management of forests, safeguards and impacts of ENDE-REDD+ in social, economic and environmental issues ensuring the compliance of the ENDE-REDD+ as well as other strategies in place in the country. This system will be consistent with current needs to assess the implementation of ENDE-REDD+, according to the guidelines, institutional arrangements and national and local priorities in the country, which have been highlighted in previous sections of this document.

#### Structure of the Forests Monitoring System (SMB)

To establish an adequate monitoring system structure improvements and adjustments should be made in those instances where there are registered data or statistics of national interest, with the aim that the monitoring plan is consistent with the five components that comprise the ENDE -REDD+ proposal.

Currently the main forest variables are recorded through systems developed from the INAFOR: the Department of Forest Inventory (DIF), the Forest registry and control Information System (SIRCOF), the Department of Forestry Development, and the Department of Forest Protection. They are collected in MARENA through the national Environmental Information System (NARS) and their respective regional nodes that cover the sub-national scheme. In addition, statistics from CENAGRO, Central Bank and INIDE.

There is a low institutional budget to meet all these functions efficiently, therefor it is necessary to improve communication between these bodies, improve procedures, recording systems and data logging as well as the joint survey of field information, so that they are useful and in order to keep good records, properly control and monitor the territories forest resources, and generally to improve the national system of national forest and environmental statistics.

The process of systematization and updating of the information is still emerging, for example, in regards to the forest coverage maps, it has not yet been possible to institutionalize the methodology and periodic updating of forest cover; other variables have a reference value for a specific year. For this reason it is proposed that the structure of a forest and co-benefits monitoring system take into account the existing institutional platform and take advantage of the interaction between the country's institutions.



Figure 25. Preliminary Institutional structure proposed for the ENDE-REDD+ Monitoring System

#### **General priority activities**

The priority activities for the design of the monitoring system are:

#### **Technical Advice**

The national and international technical assistance will be needed to address thematic and methodological issues that are complex to national entities and when there aren't national capabilities to develop the requirements of the various activities required to define an appropriate SMB in the country.

Key issues to be considered for counseling are: the development of SESA and of the safeguards, estimates of biomass and carbon, construction of environmental, forestry, social, and economic indicators to assess the impacts of ENDE-REDD+ measures at the national, subnational and local levels; safeguard compliance indicators; implementation of methodologies for prior, free and informed consent, among other topics.

The lines of action to monitor removals and elimination include the following sub-activities:

- i. Strengthen the system of greenhouse gas inventory of Nicaragua and national communications to the UNFCCC.
- ii. Strengthen the capacity of MARENA in accordance to the preparation of national communications and the greenhouse gases inventory.
- iii. Establish monitoring and field verification programs of the implementation of ENDE-REDD+ measures at the regional, territorial and local levels.
- iv. Development of monitoring plans for priority areas (pilot areas).
- v. Developing a plan for improving organizational and management capabilities for key institutions and stakeholders.

Establish a carbon accounting system integrated into the national (and/or regional) GHG reporting systems in the context of national communications and their link to ENDE REDD+. This involves the following sub-activities: i) analysis of the current GHG reporting system with its gaps in relation to carbon accounting, ii) definition of the criteria and protocols necessary to include ENDE-REDD+ in the GHG reporting system iii) design of an integrated CO<sub>2</sub> accounting system, based on the results of analysis of the current system and the criteria and protocols developed (including database options, software, etc.), iv) development and implementation of the system in relevant institutions (including training, databases, software).

TABLE 37. Lines of action needed to design a monitoring system that takes into account carbon removal and elimination.

Action Lines	Proposed Activities		Period			
		2012	2013	2014		
i. Strengthen the system of greenhouse gas inventory (INGEI) of Nicaragua and national communications to the UNFCCC.	Develop a standard method adhered to the guidelines of the IPCC. Diagnose the strengths and weaknesses for the development of the INGEI and its link with the ENDE-REDD+					
ii. Strengthen the capacities of MARENA according to the preparation of national communications and the greenhouse gases inventories.	Training plan to strengthen the processes of the development of the INGEI and of national communications.  Development of training workshops					

iii. Establishment of monitoring programs and field verification of the implementation of ENDE-REDD+ measures at the regional, territorial and local levels.	Preparation monitoring plan proposal for a pilot area. Implementation of a pilot monitoring system at the local and community levels		
iv. Development of monitoring plans for priority areas (pilot areas).	Design a monitoring system for prioritized pilot areas at a national level		
v. Development of a plan to improve organizational and management capabilities for institutions and key stakeholders.	Training plan to strengthen authorities involved in the monitoring system		

TABLE 38. Activity, Timeline and Budget Summary of Monitoring 4a

Nacio Askiniko	E	Estimated Co	ost (in thousa	nds of US\$)			
Main Activity	2012	2013	2014	2015	Total		
Activities of 4a.							
4a.1. Align criteria and variables, and standardize processes for the collection of data for coverage and carbon estimates	\$20	Ó?	<i>y</i>		\$20		
4a.2. Strengthen and ensure access to a database on forest resources, RRNN and their changes (species inventories, exploitation, conservation, forest fires, among others).	\$9	\$20			\$29		
4a.3. Generation of the forest map of Nicaragua that corresponds with the INF categories (Levels of classification of forest and other woodlands).	\$45				\$45		
4a.4. Generation of forest inventory information with greater intensity of sampling and prioritizing potential pilot areas.	\$50				\$50		
Totals	\$124	\$20	\$0	<b>\$0</b>	\$144		
National Government					\$0		
FCPF	\$80	\$20	\$0	\$0	\$100		
UN-REDD Program (if applicable)					\$0		
MASRENACE Program phase III					\$0		
Regional program REDD-CCAD-GIZ					\$0		
Another Development Ally 3 (name)	\$44	\$0	\$0	\$0	\$44		

# 4b. Designing an Information System for Multiple Benefits, Other Impacts, Governance, and Safeguards

# Standard 4b the R-PP text needs to meet for this component: Designing an Information System for Multiple Benefits, Other Impacts, Governance, and Safeguards:

The R-PP provides a proposal for the initial design and a workplan, including early ideas on capability (either within an integrated system, or in coordinated activities) for an integrated monitoring system that includes addressing other multiple benefits, impacts, and governance. Such benefits may include, rural livelihoods enhancement, conservation of biodiversity, and/or key governance factors directly pertinent to REDD-plus implementation in the country.

(FCPF and UN-REDD recognize that key international policy decisions may affect this component, so a staged approach may be useful. The R-PP states what early activities are proposed.)

# Please provide the following information:

- Summarize your proposed approach to designing the monitoring system in the space below in less than five pages;
- Fill in the budget and funding request in Table 4-1 (the detailed budget and funding data go in Component 5);
- If necessary, provide a more detailed plan and/or draft input to ToR for the necessary activities as Annex 4.

#### Add your description here:

# Design of an Information System for Multiple Benefits, Other Impacts, Governance and Safeguards

For biodiversity monitoring the GLOBIO3-PROMEBIO model will be used, which allows to monitor indicators of the state of biodiversity in the context of the biological diversity convention. This model implemented by CCAD, of the Regional Institute for biodiversity IRBIO, in El Zamorano Pan-American School, Honduras. This model's hypothesis is based on the existence of factors that are causing biodiversity loss: changes inland use, roads, agricultural activities that are lacking good practices and forest fires. Furthermore, this methodology has the ability to adapt to different situations and variable aggregation according to each case.

This tool consists of five main criteria: i) effects of land use, ii) distance from roads (infrastructure), iii) forest fragmentation, iv) hot spots (fires) and v) the mean abundance indicator of species by municipalities, protected areas and indigenous territories areas.

Complementary to this method, MARENA-UNDP, with support from the Joint Environmental Window Program and the participation URACCAN University, has initiated a monitoring system with local youth of the indigenous communities of the RAAN, in the process of validation, which seeks to incorporate community youth into the variables monitoring system, from a community perspective.

### Social, environmental and indigenous safeguards system

For monitoring and evaluation of social and environmental considerations and compliance with the safeguards considered throughout the ENDE-REDD+ process through the SESA methodology and the Social and Environmental Management Framework, existing standards on social and environmental aspects will be analyzed at a national and international level, to identify the group of principles, criteria and indicators that are compatible with the context and national reality. Having defined the preliminary list of criteria and indicators, these will be socialized in the run up to national SESA readiness workshop. In this period criteria that may be applied and adapted to a participatory social monitoring system should be taken into account, where different stakeholders, especially indigenous and rural communities can assess and monitor from their territories the development of the ENDE-REDD+ strategy, from the social and environmental perspective. See annex 4b for the preliminary list of principles, criteria and indicators that could be adapted to the national context.

TABLE 39. Activities, Timeline and Budget Summary of multiple benefits, other impacts and governance 4b

Bacin Astinita	Estim	nated Cost	t (in thous	sands of U	IS\$)
Main Activity	2012	2013	2014	2015	Total
Activities of	4b.				
4b.1. Align criteria and variables, and standardize processes for the collection of data for biodiversity estimates (flora and fauna) and ecosystem services.	\$15				
4b.2. Plan for monitoring socioeconomic and environmental impacts	\$20	\$20			\$15 \$40
4B.3. Monitoring plan of governance elements during the implementation of ENDE	\$20	\$20			\$40
Totals	\$55	\$40	\$0	\$0	\$95
National Government					\$0
FCPF	\$40	\$40	\$0	\$0	\$80
UN-REDD Program (if applicable)					<b>\$0</b>
MASRENACE Program phase III					<b>\$0</b>
Regional program REDD-CCAD-GIZ					\$0
Another Development Ally 3 (name)	\$15	\$0	\$0	\$0	\$15

# **Component 5: Schedule and Budget**

#### Standard 5 the R-PP text needs to meet for this component: Completeness of information and resource requirements

The R-PP proposes a full suite of activities to achieve REDD-plus readiness, and identifies capacity building and financial resources needed to accomplish these activities. A budget and schedule for funding and technical support requested from the FCPF and/or UN-REDD, as well as from other international sources (e.g., bilateral assistance), are summarized by year and by potential donor. The information presented reflects the priorities in the R-PP, and is sufficient to meet the costs associated with REDD-plus readiness activities identified in the R-PP. Any gaps in funding, or sources of funding, are clearly noted.

# **Schedule and Budget**

Nicaragua's readiness phase proposal reaches a total of US\$ 10.3 million over 4 years, of which US\$ 3.6 million has been allocated to the Forest Carbon Partnership Facility (FCPF) and US \$6.7 million represents the gap to carry out and implement the proposed activities in each component. In this regard, the Government of Nicaragua will petition international cooperation and regional financial resources to cover the gap.

39% of the budget represents the component of strategic options (2b), where priority is given to aspects of governance, strengthening capacity building and thematic studies, which are essential to reducing the direct and underlying causes of deforestation and forest degradation.

28% of the general budget represents the dialogue, participation and monitoring components (1c and 4). These components emphasize the prior, free and informed consent consultation process. As do the definition of principles, criteria and indicators for monitoring services and environmental and social benefits.

33% of the budget is made up by components 2a, 2c, 2d, 3 and 6 for the land use change analysis, implementation framework and overall assessment of the RPP.

50% of the overall total budget will be executed in the first two years of planning with the aim of establishing the conditions of governance and national dialogue appropriate for the implementation and investment phase.

TABLE 40. Timeline and Budget Summary of the R-PP

		Estimated Cost (in thousands)				ls)
Main Activity	Sub-Activity	2012	2013	2014	2015	Total
[Add lines as	Table 1a: National Management Arrangements Activities and Budget Summary	\$140	\$231	\$231	\$231	\$833
needed, to provide sufficient detail]	Table 1b: Activity and Budget Summary	\$42	\$100	\$95	\$95	\$332
	Table 1c: Budget and Activities Summary of Consultations and Participation.	\$207	\$247	\$237	\$212	\$903
	Table 2a: Budget and Activities Summary of the Assessment of Land Use, Forest Policy and Governance	\$220	\$85	\$0	\$0	\$305
	Table 2b. Budget and Activities Summary of the strategic framework	\$1,289	\$1,282	\$1,262	\$897	\$4,730
	Table 2c. Budget and Activities Summary of the implementation framework	\$105	\$85	\$40	\$10	\$240
	Table 2d. Activities Summary of the Social and Environmental Assessment System	\$10	\$123	\$118	\$58	\$309
	TABLE 3. Estimated Budget and Baseline Activities Summary	\$220	\$160	\$0	\$0	\$380
	Table 4: Estimated Budget and monitoring Activities Summary	\$315	\$355	\$550	\$500	\$1,720
	Table 4a: Estimated Budget and monitoring Activities Summary	\$124	\$20	\$0	\$0	\$144
	Table 4b. Multiple benefits, other impacts and governance	\$55	\$40	\$0	\$0	\$95
	Table 6: M&E Activity and Budget Summary	\$47	\$85	\$25	\$125	\$282
	Total	\$2,774	\$2,813	\$2,558	\$2,128	\$10,273
Government		\$0	\$0	\$0	\$0	\$0
FCPF		\$829	\$1,546	\$898	\$426	\$3,699
UN-REDD Program	(if applicable)	\$0	\$0	\$0	\$0	\$0
Other Development	Partner 1 (name)	\$0	\$0	\$0	\$0	\$0
Regional program	REDD-CCAD-GIZ	\$0	\$2	\$5	\$125	\$132
Other Development	Partner 3 (name)	\$1,945	\$1,265	\$1,655	\$1,577	\$6,442

# **Component 6: Design a Program Monitoring and Assessment Framework**

Standard 6 the R-PP text needs to meet for this component: Design a Program Monitoring and Assessment Framework

The R-PP adequately describes the indicators that will be used to monitor program performance of the Readiness process and R-PP activities, and to identify in a timely manner any shortfalls in performance timing or quality. The R-PP demonstrates that the framework will assist in transparent management of financial and other resources, to meet the activity schedule.

# Please provide the following information:

- Summarize your proposal in the space below in one to three pages;
- Fill in the budget and funding request in Table 6 (the detailed budget and funding data go in Component 5);
- If necessary, provide any additional details or draft input to ToR as Annex 6.

Note: This framework is distinct from any that will be developed or undertaken by the World Bank for FCPF program assessment and supervision of Readiness Grant Agreements.

UN-REDD countries may also want to provide a Results Framework table, included below as Table 6-2.

# Design a Monitoring and Assessment Framework Program

#### **Objective**

The objective of this component is to create a framework for monitoring and controlling the proper implementation of the work program of the R-PP Nicaragua (M+E plan). Specifically we seek to achieve an efficient, effective and transparent management of resources used in the process, and meet the goals, results and products in the manner and time required. This framework also permits to identify potential gaps, failures in performance or execution during the implementation of the work program and thus the basis for possible corrections in the process of developing the country's readiness for a REDD+ system.

# **Procedural Logic**

For purposes of this paper a general framework that allows to assess the logic of the proposal and its key elements will be presented. In the first months of the R-PP implementation, a more detailed M+E plan will be developed, that will allow for a more detailed level of operational plan monitoring, activities and ToRs for the development and implementation of specific components using logical frameworks for these components.

The body in charge of developing the more detailed M+E plan is the ENDE-REDD+ executive technical secretary (ST) which will lead the monitoring of the implementation of the work program in coordination with the 3 levels of the ENDE-REDD+ platform in Nicaragua (see description in component 1).

In implementing the M+E plan we seek not only to monitor progress in regards to the implementation of measures, the establishment of results, and the products themselves, but also to verify the quality of products and outcomes, and their proximity to the fulfillment of established, or soon to be established, standards for both the participatory and consultative processes (e.g., CCB standards<sup>69</sup> for the quality of the participation process, compliance with social and environmental co-benefits, and rights of indigenous and local communities), as well as the technical aspects of the products and tools to be developed (e.g. GOFC-GOLD standards<sup>70</sup> for the monitoring system or VCS standards<sup>71</sup> for the baselines). Compliance with these standards ensures the consistency of national proposals with the requirements of relevant international processes and initiatives (UNFCCC, IPCC) and facilitates the acquisition of future international investment in ENDE-REDD+ programs in Nicaragua.

To the extent that the process of developing an END-REDD+ strategy in Nicaragua may establish subnational approaches in terms of regional or territorial strategies, with their respective processes, baselines, institutional arrangements and monitoring systems, regional / territorial M+E plans will also be developed, meeting the sub-national realities but that are consistent with the nationwide M+E plan.

Monitoring and evaluation is divided into three main components, namely: (1) internal assessment and monitoring of the implementation of the ENDE-REDD+ readiness process, (2) external evaluations of the implementation and preparation process (3) assessments of the quality of the tools, approaches and products developed in comparison with the international established and widely recognized standards.

Internal assessments are conducted by the same personnel, active in the country's process, under the direction of level 1 of the ENDE-REDD+ platform; external evaluations and quality assessments will be conducted by technical experts selected by mutual agreement between national management and donation managers and administrators or their representatives.

TABLE 42: (6-2)UN-REDD National Program Monitoring Framework:

Potential tool for all countries, and required for UN-REDD countries
Implementation framework elements of M+E R-PP Nicaragua

Expected results	Indicators	Verifiers	Responsibilities	Risks and assumptions
Component 1a  - Organic Operation (FO) of the developed GT REDD	FO document available and approved by Level 1 of the ENDE platform (month 6)	FO document, approval letter for Level 1	Technical Secretariat of the process in coordination with Levels 1, 2 and 3 of	Delays in the disbursement of \$200,000 USD that will delay the start of the GT REDD activities of the ST, and thus of the
- GT REDD active in the implementing process of the R- PP	Regular meetings of the GT REDD (intervals to be determined) ST Progress reports	Meeting minutes/reports, GT REDD work plan (semiannual, annually)	the platform  Technical Secretariat of the	completion of the studies still required to improve the current RPP.

<sup>&</sup>lt;sup>69</sup> Climate-Community and Biodiversity Standards

\_

<sup>&</sup>lt;sup>70</sup> GOFC-GOLD in the sourcebook or reference book on REDD

<sup>&</sup>lt;sup>71</sup> Voluntary Carbon Standards

Expected results	Indicators	Verifiers	Responsibilities	Risks and assumptions
- Constituted Technical Executive Secretariat (ST)	(semiannual, annually)		Process	
Component 1b  - Consultations on the ENDE proposal at a national, regional and territorial level	Base document for the prepared ENDE strategy proposal (month 8)  3 National workshops (months 9, 24, 44)  15 regional workshops (3-5 per year)	Consultant's paper, R-PP progress reports  Workshop documentation, R-PP progress reports	Technical Secretariat in coordination with the levels 1 and 2 of the platform  UE in coordination with the three levels of the ENDE platform	Access to resources is key to be able to start the process of dissemination, consultation and participation in the territories. Currently, it is not possible or
- Developed and implemented Outreach Program (PD)	10 territorial workshops (2-3 per year)  Program document available (month 8)	Documentation of the R-PP process, work plan document for		advisable to advance the RPP process if there are no funds to develop the activities of component 1b.
of an executive unit (UE) for the dissemination, consultation and participation process	Implementation of the PD according to an established work plan (months 9 - 48)	implementation of the PD  R-PP progress reports	UE coordinates and	
	Office of the UE established with its technical and administrative personnel and equipment (month 3), working through the entire process	Ready dissemination products (popular booklet, posters, story boards, illustrations, etc.)	reviews the products that accompany the dissemination, consultation and participation process of ENDE	

Expected results	Indicators	Verifiers	Responsibilities	Risks and assumptions
Component 2a				The substantial
- Completed multi-temporal and multi- criteria analysis at the regional	Prepared analysis document and GIS database (month 9)	R-PP Progress Reports, interviews with participants at Level 2 of the platform	Technical secretariat of the process	improvements in political and technical nature that are required for both the RPP and the ENDE
and territorial levels - Results of the analysis	Carried out 3 meetings/workshops at national/regional level (months 9-12)	R-PP Progress Reports, workshops reports, interviews with experts	Technical secretariat of the process, Level 2 of	process are only possible if funds are available to advance the
validated by experts - Results of the	Carried out 10 workshops at national/regional level (months 13 - 18)	R-PP Progress Reports, workshops reports, interviews with key stakeholders	the ENDE platform ST of the process, Levels 2 and 3 of	discussion of issues that are key to adopting a real REDD+ focus.
analysis validated by relevant political stakeholders	Analysis Document of opportunity costs,	Documents, R-PP Progress Reports,	the ENDE platform	Nicaragua, with its
- Study of opportunity costs of territorially differentiated	digital distribution map of opportunity costs of land uses that compete with forest conservation (month 20)	interviews with study consultants and experts	ST of the process	and counting on German cooperation, has begun the RPP process and the development of
land use (ideally by municipalities in REDD priority areas) - Validated "opportunity	3 to 5 workshops with experts and stakeholders (months 21-24)	Workshops reports, interviews with key stakeholders	ST of the process, Levels 2 and 3 of the platform	some preliminary studies. This shows a real interest in developing a REDD+ strategy (that the country has defined as ENDE).
- Staff in relevant institutions (INAFOR, SINIA MARENA, MAGFOR,	Completed training courses in Nicaragua and abroad (1 - 2 classes a year, months 12, 24, 36)  Developed work plan for inter-institutional	Projects and training agreements with relevant institutions (CATIE, INWENT), R-PP progress reports, interviews with trained personnel	ST of the process, Level 2 of the platform	There is a risk of not being able to improve the RPP or the ENDE process without the support of the FCPF.
INETER, Universities) trained in modern monitoring techniques, remote sensing and forest	coordination (month 16), regular meetings according to the plan	Meeting reports and protocol, R-PP progress reports, interviews with participants of the technical groups	ST of the process, Level 2 of the platform	

Expected results	Indicators	Verifiers	Responsibilities	Risks and assumptions
inventory  - Conformed and functioning technical interinstitutional coordination groups (national, regional) on the subject of monitoring  Component 2b  - Territorial management plans (OT) with preferential-use zoning in the regions of RAAN, RAAS, Las Segovias, Jinotega and Matagalpa  Prepared national outline of direct incentives for REDD+	OT formalized documents: for RAAN (month 18) for RAAS (month 24) for Las Segovias (month 28) for Jinotega/Matagalpa (month 36)  Formalized document for direct incentive payments structure with implementing regulations based on the study on the opportunity costs of	RPP progress reports, official documents, interviews with authorities  Progress Reports RPP, REDD+ incentives regulations, interviews with key people	ST of the process in coordination with Level 1 of the platform and regional and local authorities  ST of the process in coordination with Level 2 of the platform and FONDADEFO Level 1 of the platform to	There is a risk of not starting the activities if there are no funds available for these purposes.  All key stakeholders should be involved in a transparent and proactive process and in a positive proposal environment in order to
- Regional forestry extension programs with a REDD focus established in priority areas of the regions of RAAN, RAAS, Las Segovias, Jinotega and Matagalpa	Prepared REDD+ forestry extension plans (month 18)  Extension teams established in priority areas (month 18) beginning work from that month (at least 2 in the RAAN, 1 in other areas, 5 in total)	RPP progress reports, documents and interviews Products reviewed: Management plans, proposed national incentive structure, proposed regional forestry extension programs, among others.  Documents, RPP progress reports, control and monitoring reports made by staff	formalize the outline  ST of the process in coordination with Level 2 of the platform and INAFOR	consolidate a real structure of REDD+ incentives, differences between government opposition groups.  During the internal discussions of a national structure of direct REDD+ incentives various conflicting positions may arise and the process could be extended because this proposal is developed at a

Expected results	Indicators	Verifiers	Responsibilities	Risks and assumptions
- Monitoring	Prepared REDD+ field	from relevant	ST of the process in	technical level, it
and control	monitoring plans	institutions (INAFOR	coordination with	must be reviewed
programs in the	(month 24)	FONADEFO)	Level 2 of the	and adjusted at the
field of REDD+		Projects and	platform and	local and territorial
implementation		agreements with	relevant	level and then
measures at the		training institutions (eg	institutions	validated at the
local and		CATIE, INWENT, REDD-		political level.
territorial level		CCAD project),		
(producers	Plan to strengthen	documents, R-PP	ST of the process in	
plots,	territorial capabilities	progress reports,	coordination with	LY
communities)	in forest monitoring	,	Level 2 of the	
,	and control (month		platform and	
	24)	R-PP Progress Reports,	relevant	
		meetings reports of	institutions	
		CONAFOR GOFOs, GT-		
	D 1 10 11	REDD, ENDE platform		
-Established	Develop and formalize	levels, interviews with		
interagency	documents with a	key authorities		
coordination	specific focus on inter-	R-PP Progress Reports,		
among relevant	and intra-sectoral	meetings reports and	ST of the process in	There is a risk of
public services	coordination (month	protocols, interviews	coordination with	diluting the key
between the	12) Documents with a	with key stakeholders	Levels 1, 2 and 3 of	technical
private sector,	specific focus on	of the GTIs, regional	the ENDE platform	discussions of the
public	coordination with	institutions, especially		REDD+ process in
institutions and	regional institutions	in the autonomous		political issues
civil society	and authorities	regions	ST of the process in	when groups of
organizations in	(secretaries of		coordination with	different ideologies
the REDD+	autonomous regions),	RPP progress reports,	Level 3 of the ENDE	participate in inter-
	local (municipal) and	implementation	platform	institutional and
	community/indigenous	protocols of the		inter-sectoral
	territories (GTIs)	programs, biannual and		coordination
-Regional and	governments	annual reports of		activities
national		relevant institutions	ST of the process in	(environmental,
programs to	Work plan for the	(INAFOR MARENA)	coordination with	forestry,
prevent and	development of the 3		Level 2 of the	agriculture, energy,
fight forest fires,	programs (including		platform and public	etc.).
forest plagues	awareness-raising		(INAFOR, MARENA)	It is further
and climate	activities):	RPP progress reports,	and private	assumed that aside
risks.	Fires and pests (month	implementation	(businesses,	from their own
	18)	protocols of the	individuals and	resources,
	Climate Risk (month	programs, biannual and	communities)	additional funds to
- Prioritization	24)	annual progress	institutions	support the
of titling		reports of the PPTI		activities of
activities and		implementation plan	a=	agencies
the			ST of the process in	responsible for key
reorganization	_		coordination with	programs to reduce
of indigenous	Prioritization plan for		Levels 1, 2 y 3 2 of	deforestation and
lands properties	delimitation, titling		the REDD platform,	forest degradation
in RED+ priority	and reorganization of		relevant	in the country will

				511
Expected results	Indicators	Verifiers	Responsibilities	Risks and assumptions
areas	indigenous and peasant territories (PPTI) in potential REDD+ areas (month 9)		institutions (CONADETI, support projects), communities y GTIs	be obtained.
Component 2c:				
- Established legal and administrative conditions for REDD+	Prepare the analysis document with identified of gaps in relation to the administration of	RPP progress reports, technical and official documents	ST of the Process in coordination with Levels 1 and 2 of the platform and relevant public	
implementation	REDD+ (month 18)  Develop legal and administrative proposals to change or adapt the legal-administrative framework (month 24)  Carry out and formalize legal changes and changes in administrative	Documents on the project regarding changes in the laws  Official Gazette publishing	institutions	There is a risk that there will not be
- Established administrative system of REDD+ payments	Prepare the management system proposal based on the results of activity 2b2 and 2c1 (month 32)  Prepare and agree upon the final	RPP progress reports, consultant document  R-PP Progress Reports, discussion meetings reports on the topic, GT REDD agreements, final document	ST of the Process in coordination with Levels 1 and 2 of the platform and relevant institutions (FONADEFO, INAFOR, MARENA)	sufficient funds to implement incentives or that the expectations about the incentives will be too high.
- Develop a forest carbon accounting system integrated the national GHG reporting systems	management system document (month 42)  Develop the criteria and protocols for the inclusion of REDD+ in the GHG inventory systems (month 24)  Design the	R-PP Progress Reports, consultants proposal documents, GT REDD agreements	ST of the Process in coordination with Levels 1 and 2 of the platform and relevant institutions (MARENA, SINIA)	

Expected results	Indicators	Verifiers	Responsibilities	Risks and assumptions
	comprehensive GHG accounting system in relation to REDD+ and UTCUTS (month 32)			
- Established	Produce, test and have ready for implementation the implementation system tools (month	RPP progress reports, consultant documents		
verification and certification system (V + C)	42)	RPP progress reports, meeting reports and decisions of the GT	ST of the Process in coordination with Level 2 of the	
independent	Prepared documents, criteria and indicators for certification(month	REDD meetings, pilot implementation reports	ST of the Process in	
	36) Complete the pilot	RPP progress reports, consultant documents, GT REDD meeting	coordination with Levels 2 and 3 of the platform	
	validation and implementation of the respective C+I (month	decisions	ST of the Process in coordination with	
- Identify and document	44)	RPP progress reports,	Level 2 of the platform and potential	
priority areas to implement REDD+ measures	Develop the generic application protocol of the V+C system (month 46)	GT REDD meeting reports and decisions  GIS Maps and	certification companies	
	Develop and agree on the criteria for	accompanying documentation	ST of the Process in coordination with	
	selecting REDD+ areas (month 14)		Levels 2 and 3 of the platform	
	Carry out the physical identification of areas,		ST of the Process in coordination with	
~ >	towns, communities, territories and their respective databases		relevant institutions	

Expected results	Indicators	Verifiers	Responsibilities	Risks and assumptions
Component 2d				
-A process of early dialogue	Workshops carried out during the early	Workshop reports.	MARENA focal point in the ENDE-	
and analysis in order to design a preliminary	dialogue process to identify ENDE-REDD+ concerns and impacts	List of Participants	REDD+ process	
SESA proposal	(month 12) Analysis studies for the	A report containing:	Level II (technical agency specializing in the ENDE-REDD+	
	construction of a (SESA) preliminary work plan (month 12)	Priority social and environmental considerations  A coordination mechanisms proposal to integrate proposals of social and environmental considerations.	subject)	
	SESA preliminary work plan that includes: (month 24)	A consultation and participation plan on the social and environmental issues.	<b>Y</b>	
	Proposed preliminary stakeholder analysis.	A defined inter-sectoral working group for SESA monitoring	Executive team	
-Preliminary Work Plan Proposal for the assessment of	Participation Plan  Communication and	Reports containing the draft work plan.	formulating the RPP	
environmental and social impacts (SESA)	dissemination of public information plan. Matrix of policy and reform frameworks	List of participants of the national readiness workshop		
	SESA work plan agreed and validated with relevant stakeholders	Report containing the SESA plan		
-Agreed and	(month 36)	List of SESA national and regional workshop		

Expected results	Indicators	Verifiers	Responsibilities	Risks and assumptions
validated Preliminary Work Plan Proposal for the assessment of environmental and social impacts (SESA)		participants  Reports of analytical and evaluation studies	Level I and II  A defined intersectoral working group for SESA monitoring	
A Framework for Strategic Environmental and Social Management (ESMF). (month 48)	Developing an ESMF  Systematization of the SESA and the ESMF	A document that includes the ESMF	Level I and II  A defined intersectoral working group for SESA monitoring	
Publication and dissemination of the SESA and ESMF process (month 48)	process	Published systematization document	Level I and II  A defined intersectoral working group for SESA monitoring	
Component 4  - Technical equipment and infrastructure in place with staff trained in its use	Gradually develop and implement an acquisition and training plan (months 12, 24, 36)	R-PP progress Reports, plan implementation protocols, site visit, and interviews with technical staff	ST of the Process in coordination with Levels 1 and 2 of the platform	
- Developed and agreed monitoring program	Institutional arrangements between INAFOR, MARENA-SINIA, INETER, MAGFOR, and universities to distribute the responsibilities developed and agreed (month 24)  Developed and agreed	Agreement documents between institutions on the distribution of tasks and responsibilities in the REDD+ monitoring program, reports of GT REDD meetings  Proposal documents from	ST of the Process in coordination with all three Levels of the platform and the pertinent institutions (INAFOR, MARENA, INETER, MAGFOR, universities)	
	comprehensive monitoring plan for changes in biophysical factors, socio-economic and forest governance, divided by categories and	consultants, R-PP progress report , GT REDD decision reports and protocols		

Expected results	Indicators	Verifiers	Responsibilities	Risks and assumptions
	attributes for which baselines were established, (month 36) Complete implementation of the pilot monitoring program (month 48)	R-PP progress reports, pilot implementation reports for the three main issues (biophysical incl. carbon and forest areas, socioeconomic welfare, forest governance factors)	dto	

Table 41.: Activity, Timeline and Budget Summary for M&E

		Es	stimated costs	s (in thousand	s of US Dollars	s)
Main Activity	Sub-Activities	2012	2013	2014	2015	Total
	Consultancies to develop an M+E system in line with current national and sectoral M+E systems	\$12				\$12
	Inter-sectoral and ENDE platform meetings to validate the M+E	\$10				\$10
	Create specific M+E indicators	\$10				\$10
Development of an internal M+E system	Semiannual and annual implementation progress reports, using the framework in Table 6-2 and an annual operating plan	\$5	\$5	\$5	\$5	\$20
(after 6 months)	Annual workshops on progress assessment	\$10	\$10	\$10	\$10	\$40
External	Selection and recruitment of external evaluators to carry out the assessment		\$35		\$35	\$70
assessments of the M+E plan (after 24 and 48 months)	Workshops to validate the results of the external assessments with key stakeholders at a national, regional, and territorial level	~	\$15		\$15	\$30
External assessments of	Assessment of the development process for the ENDE-REDD+ strategy		\$20		\$20	\$40
the quality of products, tools	Baseline scenarios assessment			\$10		\$10
and approaches developed and implemented in the readiness	System and monitoring program assessment in accordance with the guidelines of the FCPF and other international standards	7				
process					\$40	\$40
	Total	\$47	\$85	\$25	\$125	\$282
National Govern	ment					
FCPF	<b>Y</b> ,	\$47	\$83	\$20	\$0	\$150
UN-REDD Prog	ram (if applicable)					
Another Devel	opment Ally 1 CCAD-GIZ					
Another Devel	opment Ally 2 (name)	\$0	\$2	\$5	\$125	\$132

#### **BIBLIOGRAPHY**

Angelsen, A. (2007) Forest cover in space and time: combining the von Thuenen and Forest Transition theories. World Bank policy research working paper 4117. 43 pp.

Arnold F. 2010. Analysis of the historical facts on change of forest use to other uses in Nicaragua

Baumeister, E, Fernández, E., (2001): Analysis of Land Tenure in Nicaragua from the 2001 Agricultural Census, MAGFOR, INEC, FAO.

Castelán R., Ruiz J., Linares G., Pérez R., Tamariz V. 2007. Dynamic

Castelán Vega, Rosalía. Ruiz Careaga, Jesús. Linares, Fleites, Gladys. Pérez Avilés, Ricardo. Tamariz Flores, Víctor. Dynamics of spatial-temporal change of land use in the San Marcos River sub-basin, Puebla, Mexico. 2007.

Chuvieco E. 1990. "Fundamentals of Remote Sensing." RIALP Editors. Page 148-156

CONADETI 2010. Executive Report of the CONADETI and Inter-sectoral Commissions on Demarcation and Titling (CIDTs). Managed until June 30, 2010. Draft version in the final editing process.

Davis, B, Stampini, M. (2002): Pathways towards prosperity in rural Nicaragua; or why households drop in and out of poverty, and some policy suggestions on how to keep them out., ESA Working Paper No. 02-12, Food and Agriculture Organisation (FAO), Rome.

Davis, C. (2010): Governance in REDD+ taking stock of governance issues raised in readiness proposals submitted to the FCPF and the UN-REDD Programme (<a href="http://www.fao.org/climatechange/21145-091981d43d2eb7409b8a710e700c6571.pdf">http://www.fao.org/climatechange/21145-091981d43d2eb7409b8a710e700c6571.pdf</a>)

DE JONG STEVEN M. VAN DER MEER FREEK D. REMOTE SENSING IMAGE ANALYSIS: INCLUDING THE SPATIAL DOMAIN. KLUWER ACADEMIC PUBLISHERS. 2004.

Dooley, K./ Griffiths, T./ Martone, F./ Ozinga, S. (2011): Smoke and mirrors. A critical assessment of the Forest Carbon Partnership Facility

(http://www.google.de/url?sa=t&source=web&cd=3&ved=0CCgQFjAC&url=http%3A%2F%2Fwww.fern.org%2Fsites%2Ffern.org%2Ffiles%2FFW%2520158%2520March%25202011.pdf&ei=cXykTcfqGYby0gGFvqnsCA&usg=AFQjCNGBzhx7AUIGdcjo0AH5u5lrd1zISQ)

FAO & MAGFOR. 2004. Study of trends and prospects of forestry in Latin America by 2020. Nicaragua National Report. Melvin Guevara Editor. Food and Agriculture Organization of the United Nations (FAO) and the Farming and Forestry Ministry of Nicaragua (MAGFOR). ROMA. 103 p.

FAO 1972. Yearbook Forest products. Food and Agriculture Organization of the United Nations. FAO, Roma.

FAO 1980. Production Yearbook. Vol 33. Food and Agriculture Organization of the United Nations. FAO, Roma.

FAO 1983. Production Yearbook. Vol 36. Food and Agriculture Organization of the United Nations. FAO, Roma.

FAO 1993. Production Yearbook. Vol 46. Food and Agriculture Organization of the United Nations. FAO, Roma.

FAO 1995. Forest resources assessment 1990. Global synthesis. FAO Forestry. Paper 124. Food and Agriculture Organization of the United Nations. FAO, Roma.

FAO 1996. Forest resources assessment 1990. Survey of tropical forest cover and study of change processes. Number 130. 152 p. Food and Agriculture Organization of the United Nations. FAO, Roma.

FAO 2000. Forestry Resources Assessment (FRA) 2000. Food and Agriculture Organization of the United Nations (FAO). Annotated Bibliography Forest Cover Change in Nicaragua. Forestry Department, Food and Agriculture Organization of the United Nations. FAO, Roma. 50 p.

FAO. ANNOTATED BIBLIOGRAPHY FOREST COVER CHANGE IN NICARAGUA. FRA 2000.

FAO. EVALUATION OF THE GLOBAL FOREST RESOURCES 2005. National report. Nicaragua.

FAO. EVALUATION OF THE GLOBAL FOREST RESOURCES 2010. National report. Nicaragua.

FAO. REPORT OF THE WORKSHOP ON PROGRAM EVALUATION OF FOREST RESOURCES IN ELEVEN LATIN AMERICAN COUNTRIES FRA working paper 10. 2009.

Felix in 2007 for the period 2005 to 2007/08 in the departments of Jinotega and RAAN, Nicaragua.

Forest Carbon Partnership / UN-REDD Programme (2010): Guidelines on Stakeholder Engagement in REDD+ Readiness With a Focus on the Participation of Indigenous Peoples and Other Forest-Dependent Communities DRAFT – November 17, 2010

(http://www.forestcarbonpartnership.org/fcp/sites/forestcarbonpartnership.org/files/Documents/PDF/Nov2010/FCPF%20UN-REDD%20Stakeholder%20Guidelines%20Note%20Draft%2011-17-10.pdf)

GARCÍA, VÍA M.; MUÑOZ MUNICIO, M. C.; CASTRO, B MARTÍN. SIG AND MULTICRITERIA ASSESSMENT IN THE VALUATION OF VEGETATION AND FLORA OF AREAS OF THE COMMUNITY THAT ARE NOT PROTECTED DE MADRID 2004

Goers Williams, L. /Larsen, G. / Lupberger, S. / Daviet, F./ Davis, C. (2011): Getting Ready with Forest Governance: A Review of the World Bank Forest Carbon Partnership Facility Readiness Preparation Proposals and the UN-REDD National Programme Documents (<a href="http://www.wri.org/publication/getting-ready">http://www.wri.org/publication/getting-ready</a>)

González Arriola, Santiago. Intensive Course on determining Land Use Multi-temporal analysis of changes in land cover/land use, NDVI calculation and validation of maps of land cover/land use.

González Vázquez, Xesús Pablo. Marey Pérez, Manuel Francisco. FOTOINTERPRETATION OF SOIL USE. 2000.

INAFOR 2004. Agricultural Frontier. National Forestry Institute (INAFOR) Managua, Nicaragua. 15 p.

INAFOR 2009a. Results of the National Forest Inventory (INF) Nicaragua 2007-2008. National Forestry Institute (INAFOR) 229 p.

INAFOR 2009b. National Forestry Program (PFN). National Forestry Institute (INAFOR) Managua, Nicaragua, 368 p.

INAFOR 2009c. Progress of the Community Forestry Program 2007 and 2008. Presentation at the II Mesoamerican Community Forestry Meeting held from June, 16 to 18, 2009 in Nicaragua (17 slides).

Lambin, 1997. Modelling and Monitoring land-cover change processes in tropical regions. Progress in Physical Geography 21,3 (1997). 375-393 pp.

Lezama, M 2007; The Natural Capital index as an anlysis instrument of biodiversity loss in Nicaragua.

MAGFOR 2000. Forest Map year 2000. Faming and Forestry Ministry (MAGFOR ) 2000.

MAGFOR, INEC, INETER. 2002. Rural Atlas of Nicaragua. Versión electrónica. 263 maps. Ministry of Agriculture and Forestry (MAGFOR), National Institute of Statistics and Census (INEC), National Institute of Territorial Studies (INETER) and Ministry of the Environment and Natural Resources (MARENA).

MARENA 2001. First National Communication on Climate Change. Ministry of the Environment and Natural Resources (MARENA) 125 p.

MARENA 2008a. Second National Communication on Climate Change (Final Draft - Not published, in the formalization process). Ministry of the Environment and Natural Resources (MARENA)

MARENA 2008b. Second National Inventory of Greenhouse Gases. Executive Summary Ministry of the Environment and Natural Resources (MARENA) 43 p.

MARENA; 2011; Joint Management Plan for the BOSAWAS Biosphere Reservation.

Marlenko Natalia. Problems in teaching classifications of land use related to the current complexity of data obtained from remote sensors. University of Buenos Aires, Faculty of Arts - Department of Geography Puan No. 480, CP 1406 Buenos Aires, Argentina. 1998.

McCoy, Roger M. Field Methods in Remote Sensing. The Guilford Press A Division of Guilford Publications, Inc – 2005.

Mena Frau, Carlos. Valenzuela, John Gajardo. Ormazábal Rojas, Yony. SPATIAL MODELLING BY MULTI GEOMATICS AND MULTICRITERIA EVALUATION FOR LAND USE MANAGEMENT. geomatics and multicriteria evaluation for land use management Rev. Fac. Ing. - Univ. Tarapacá, vol. 14 № 1, 2006

Mendoza 2010. Multitemporal Analysis of Land Use Change based on satellite imagery of the indigenous territories of Mayangna Sauni As, Mayangna Sauni Bas, Sikilta, MatungBak / Sauni Arungka, SIPBAA, Layasiksa and the area affected by Hurricane Felix in 2007 for the period between 2005 and 2007/08 in the departments of Jinotega and RAAN, Nicaragua. SUSTAINABLE MANAGEMENT PROGRAM OF NATURAL RESOURCES AND ENTREPRENEURIAL SKILLS DEVELOPMENT (MASRENACE)-GTZ. Managua, Nicaragua.45 p.

Mendoza Jara, Fernando. Multitemporal Analysis of Land Use Change based on satellite imagery of the indigenous territories of Mayangna Sauni As, Mayangna Sauni Bas, Sikilta, MatungBak / Sauni Arungka, SIPBAA, Layasiksa and the area affected by Hurricane Felix. GTZ-MASRENACE. 2010

Ministry of Transportation and Communications/OGPP. Plan Intermodal de Transportes del Perú. Final Report- Part 4, Chapter 9. Consortium BCEOM-GMI-WSA. June 2005.

NITLAPAN; 2006; Cattle raising development in Nicaragua y its influence on: The socioeconomic wellbeing of families, biodiversity and environmental services.

Palavecino, José Aníbal, Maiocco Domingo César, Kozarik Juan Carlos, Gauto Oscar Arturo, Benítez Juan Carlos. Forest cover survey and land use in the municipality of El Dorado - missions - using products from the remote sensors. Misiones National University - Faculty of Forestry Sciences. 2004.

Prieto Díaz, Fredy Antonio. Triana García, José Ville. Schutze Páez, Klaus. Proposed Methodology for Identifying Priority Areas for biological restoration, through the "Analysis of the change in coverage and fragmentation of pilot basins" - NATIONAL PILOT PROGRAM ON CLIMATE CHANGE ADAPTATION - INAP COMPONENT B "HIGH MOUNTAIN." 2008.

Reardon, T., Corral, L. (2001):Rural Nonfarm Incomes in Nicaragua: World Development. Vol. 29, No 3, pp 427 – 442.

RIVERA H. HUGO. IMPLEMENTATION OF THE MULTICRITERIA EVALUATION TO ASSIGN FUNCTIONS TO THE VALDIVIA NATIONAL RESERVE TERRITORY. Valdivia National Reserve Sub-Project management Plan (CONAF / GTZ). Valdivia National Reserve Sub-Project management Plan (CONAF / GTZ) 2001.

ROSSITER DAVID. G. Methodologies for surveying soil resources. Base Text. 2nd revised version. March 2000 – Translation and adaptation August 2004.

Salas E. J.B. 1993. Trees of Nicaragua. Nicaraguan Institute of Natural and Environmental Resources. IRENA. 388 p.

Salas E. J.B. 2002. Biogeography of Nicaragua. National Forestry Institute (INAFOR) 545 p.

SINIA-MARENA 2007. Forestry Atlas. National System of Environmental Information (SINIA) Ministry of the Environment and Natural Resources (MARENA)

Thompson H. Indigenous peoples and natural resources in Nicaragua. CEDUPAZ. /Molina, C., Facing the third millennium: the indigenous and multi-ethnic vision. 1998. (Analysis Document) Brochure

N-REDD Program (2010): Applying Free Prior and Informed Consent in Viet Nam (vietnam-redd.org/Upload/CMS/Content/.../6.Reginal%20WS-E.pdf)

V. Sandoval y V. Oyarzun. Spatial modeling and forecasting of change in land use. 2003.

Velásquez A., Mas. J. F., Díaz J. R., Mayorga R., Alcántara P., Castro R., Fernández T., Bocco G., Ezcurra E., Palacio J. 2002. Patterns and rates of change of land use in Mexico. Ecological Gazette Ecological Gazette Number 062. National Ecology Institute Federal District, Mexico. Pp 21-37

## **Suggested Annexes for the R-PP (Optional)**

#### **Guidelines:**

- If you decide to annex draft input to Terms of Reference, plans, or other material important to describe how the R-PP would be organized or its studies performed, please include additional information in the annexes below;
- Delete any annex that is not used, but <u>please maintain the numbering</u> of the annexes (i.e., use the number for each Annex as shown below, even if you only have only a few annexes; do not renumber them);
- Update the Table of Contents to reflect only the annexes you include before finalizing the document.

### **Annex 1a: National Readiness Management Arrangements**

Please present your early ideas and/or draft input to ToR.

The annexes that correspond to this component are in the attached folder

Elements to define the Institutional legal framework

Roles of the production cabinet and its stakeholders

# Annex 1b: Information Sharing and Early Dialogue with Key Stakeholder Groups

Please present any relevant additional material not included in the body of the R-PP (component 1b).

The annexes that correspond to this component are in the attached folder

Analysis of relevant stakeholders

## **Annex 1c: Consultation and Participation Process**

Please present any relevant additional material not included in the body of the R-PP (component 1b).

The annexes that correspond to this component are in the attached folder

**ENDE REDD+ Level 1 Resolution** 

Report of 10 early dialogue workshops with key stakeholders

# Annex 2a: Assessment of Land Use, Land Use Change Drivers, Forest Law, Policy and Governance

Please present any relevant additional material not included in the body of the R-PP (component 2a).

The annexes that correspond to this component are in the attached folder Workshop calculation methodologies and analysis of causes of deforestation

## **Annex 2b: REDD-plus Strategy Options**

Please present the early ideas and/or draft input to ToR for work to be carried out. Please also present the strategy options themselves if they are available.

The annexes that correspond to this component are in the attached folder

#### **Annex 2c: REDD-plus Implementation Framework**

Please present the early ideas or draft input to ToR for work to be carried out. If you decided to merge Components 2b and 2c, you may also wish to merge Annexes 2b and 2c.

The annexes that correspond to this component are in the attached folder

- 1. Elements to define the financial mechanism
- 2. Proposal for forest bond financing mechanism

# Annex 2d: Social and Environmental Impacts during Readiness Preparation and REDD-plus Implementation

Please present the early ideas or draft input to ToR for work to be carried out.

# Annex 2d1: Preliminary summary of concerns and environmental impacts as a frame of reference of the ENDE-REDD+ strategy

PRELIMINARY ENVIRONMENTAL AND SOCIAL CONCERNS IN THE ENDE-REDD+ CONTEXT	IMPACT
<ul> <li>Deforestation and loss of protected natural ecosystems caused by timber trees extraction for the illegal commercialization in local markets; Timber harvesting for charcoal and firewood production, among others</li> </ul>	<ul> <li>Limited capacity of the forests to regenerate environmental goods and services.</li> <li>Loss of genetic, native and endemic biodiversity.</li> <li>An accelerated degradation of ecosystems.</li> <li>Reduction of water resources</li> <li>Increased greenhouse gases.</li> </ul>
<ul> <li>The promotion of monoculture agricultural growth patterns which are highly dependent on external inputs and extensive cattle raising.</li> <li>Small and medium scale Migratory agriculture.</li> <li>Uncontrolled agricultural burning to increase soil productivity.</li> </ul>	<ul> <li>Reduced forest areas.</li> <li>Increased degradation of natural resources by changes in soil use of forest land for agriculture and cattle raising.</li> <li>Increased degradation of soil due to inadequate agricultural practices.</li> <li>Loss of medicinal plants, forests, timber, wildlife and other terrestrial and aquatic organisms that ensure soil fertility and the reproduction of plants and animals.</li> <li>Increased soil erosion and increased drought areas.</li> </ul>
High risk due to natural phenomena	<ul> <li>Increased frequency of natural disasters such as floods, droughts, landslides and hurricanes.</li> <li>Increase in desert and drought areas</li> <li>Temperature increase</li> <li>Greater vulnerability of indigenous peoples and peasant communities.</li> </ul>
<ul> <li>The legality of land and the definition of the property rights of the indigenous communities.</li> <li>Lack of identification of the different individual rights (both legal and customary) and their rights to lands, territories and resources.</li> <li>The need for reform and alignment of the legal framework.</li> </ul>	<ul> <li>No recognition or respect to the legal and customary rights of indigenous peoples and local communities that have traditionally owned, occupied or otherwise used lands, territories and resources.</li> <li>Increased conflicts over lands, territories and resources.</li> </ul>
Internal migration and population growth.	<ul> <li>Increase in the practice of deforestation and extensive burning.</li> </ul>
<ul> <li>Deficient institutional capacity to manage and control forestry activities, and ensure the participation of all stakeholders.</li> </ul>	<ul> <li>The existence of a deficient monitoring system.</li> <li>Limited roles for the stakeholders</li> </ul>

	IMPACT
<ul> <li>The promotion of government agricultural exportation policies and programs that promote deforestation</li> </ul>	<ul> <li>Traditional knowledge of indigenous peoples in relation to the ecosystem and environment are not recognized, enhanced or strengthened.</li> </ul>
<ul> <li>Lack of knowledge and weak market for forest products and services</li> </ul>	The decrease in the quality of life of the population dependent on forest ecosystems.
Lack of the populations education and information	<ul> <li>Weak, ineffective and inefficient participatory mechanisms to allow the establishment of an equitable distribution of program benefits among groups of rights-holders and relevant stakeholders taking into account the associated costs, benefits and risks.</li> </ul>
Little participation of women in community assemblies	<ul> <li>Limited participation of women in consultation and participation processes</li> <li>A limited decision making power compared to</li> </ul>
Cultural uprooting of the indigenous peoples from the forest.	<ul> <li>indigenous men</li> <li>Changes in the dynamics of their sustainable livelihoods</li> <li>Increased social and economic vulnerability if they are not prepared for technological transformation</li> </ul>

Annex 2d2: List of stakeholders and their roles in the R-PP and SESA process

Stakeholders	Role in the RPP framework	Role within the R-PP Framework in the SESA implementation process
Ministry of the Environment and Natural Resources (MARENA)	Currently it is located in the first and second level and is the focal point of the ENDE-REDD+ strategy	Proposed in the workshops held in the framework of early dialogue as the national coordinating body in the entire SESA process. In addition to being part of the monitoring team at the National Level
Faming and Forestry Ministry (MAGFOR)	Currently located in the forest and second level where it takes part in decisions related to facilitating the process, conflict resolution, and ensuring the political framework at the highest ENDE-REDD+ level. Level I must also coordinate and influence the activities and programs of the forest, farming and other relevant sectors.	It is proposed in the workshops held in the framework of early dialogue as part of the national decision making group in the entire SESA process. In addition to being part of the monitoring team at the National Level
The National Forestry Institute (INAFOR)	It is located on the second level in the ENDE- REDD technical institutional platform.	It is proposed in the workshops held in the framework of early dialogue as part of the national decision making group in the entire SESA process. In addition to being part of the monitoring team at the National Level
North Atlantic Autonomous Regional Government (GRAAN)  South Atlantic Autonomous Regional Government (GRAAS)	Described at Level 1, along with other relevant stakeholders to make decisions on facilitating the process, conflict resolution and ensure the political framework at the highest level. It must also coordinate and influence the activities and programs of the forestry sector and other relevant sectors.  Is also described in level 2.	Proposed in the SESA process, as part of the level 1 decision making team and as part of the institutions responsible for monitoring the SESA process at national and sub-regional level.
	where the institutional technical ENDE-REDD platform is located, made up by specialists, social workers and politicians. This is the body of technical expertise in the subject ENDE-REDD.	
Nicaraguan Institute of Territorial Studies (INETER)	It is at level 2, it is a member of the institutional technical ENDE-REDD platform is located, made up by specialists, social workers and politicians. This is the body of technical expertise in the subject ENDE-REDD.	Proposed in the SESA process, as part of the level 1 decision making team and as part of the institutions responsible for monitoring the SESA process at national level.
Social and Environmental Organizations Indigenous Peoples Autonomy	It is located at level 3.  It is in charge of support and integration in processes and actions within the ENDE framework.	Are proposed as potential stakeholders in charge of territorial monitoring and follow-up.
and Development Center (CADPI)	Participation and involvement in coordination processes of ENDE activities.	Administrators

Stakeholders	Role in the RPP framework	Role within the R-PP Framework in the SESA implementation process
Indigenous Women's	Involvement in direct implementation ENDE activities according to its objectives.	Follow-up and control of safeguards an indicators
Association of the Atlantic Coast AMICA	Systematic coordination with the producers cabinet (public sector)in the management and execution of ENDE projects.	Monitoring and reporting
National Alliance to Face	Contribute to the ENDE monitoring systems.	
Climate Change (ANACC)	Exert more control over the work done by NGOs in ENDE priority regions.	
	Establish a close relationship with the public sector in order to coordinate and strengthen the country's position in ENDE matters.	
Universities	Universities are responsible for research,	They can collaborate in summarizing a
National Agrarian University (UNA	training authorities, and facilitation  Generate information and experience	systematizing information in the ENDE REDD+ process at the <b>Sub-regional</b> lev
National Engineering University (UNI)	exchanges	
University of the Autonomous Regions of the Caribbean Coast of Nicaragua (URACCAN)		
National Engineering University (UNI)		
Forest Consultative Council (CCF-A) of the RAAN	It is at level 2 of the institutional technical ENDE-REDD platform is located, made up by specialists, social workers and politicians. This is the body of technical expertise in the subject ENDE-REDD.	It is proposed in the early dialogue workshops as the entity in charge of monitoring SESA at the regional or <b>sub</b> regional level.
Development Secretariat of the Caribbean Coast (SDCC)	<b>y</b>	It is proposed in the early dialogue workshops as the entity in charge of supporting the SESA process at the <b>subregional</b> level.
Indigenous Territorial Government (GTI)		It is proposed to be in charge of the execution, follow-up and control of safeguards, indicators, monitoring and reports. It will also be, along with the Mayor's Office, part of the SESA monitoring system at the local level.
Mayor's Office		It is proposed to be in charge of the execution, follow-up and control of safeguards, indicators, monitoring and reports. It will also be, along with the Mayor's Office, part of the SESA monitoring system at the local level.

Stakeholders	Role in the RPP framework	Role within the R-PP Framework in the SESA implementation process
Cattle Farming Sector  The National Union of Farmers and Ranchers of Nicaragua (UNAG), National commission for farmers (CONAGAN), Federation of Livestock Associations of Nicaragua		Are proposed as potential stakeholders in charge of territorial monitoring and follow-up.

# Annex 3: Develop a National Forest Reference Emission Level and/or a Forest Reference Level

Please present the early ideas or draft input to ToR for work to be carried out.

The annexes that correspond to this component are in the attached folder

# Annex 4: Design Systems for National Forest Monitoring and Information on Safeguards

Please present the early ideas or draft input to ToR for work to be carried out.

The annexes that correspond to this component are in the attached folder

## **Annex 5: Schedule and Budget**

Please present any additional details of your proposed Schedule and Budget.

The tables with annexes that correspond to this component are in the attached folder

## **Annex 6: Design a Program Monitoring and Assessment Framework**

Please present any additional details of your proposed Monitoring and Assessment.