Mozambique Early Idea

Zambezia Integrated Landscape Management Program



Contents

Context of Mozambique

Achievements on REDD+ Readiness (2008-2015)

Zambezia Integrated Landscape Management Program

- Land cover and deforestation
- 2. Why Zambezia?
- 3. Political Commitment
- 4. Drivers and Causes of Deforestation/ Program Interventions
- 5. Reference Levels and Emission Reductions (ERs)
- 6. Sources of financing for program implementation
- 7. Safeguards and governance
- 8. Next Steps



Context of Mozambique

Population

HDI

Economy

Politics

Forests

- 54% below the poverty line
- 70% living in rural areas
- 178 out of 187 countries
- **8,5% GDP** growth rate (2014) 5th highest rate in Africa
- Agriculture: major sector of economy (32% of GDP) = pressure on forests
- Stable political environment
- 1st Mo Ibraim Prize for Good Governance
- Attraction of large public/private inv.
- ha/year

11th highest deforestation in the world (2005-10)

Maputo

esburgo Suazilândia

Malawi

Moçambique

do Sul

Lubumbashi

usaka

Bulawayo

retoria

Harare

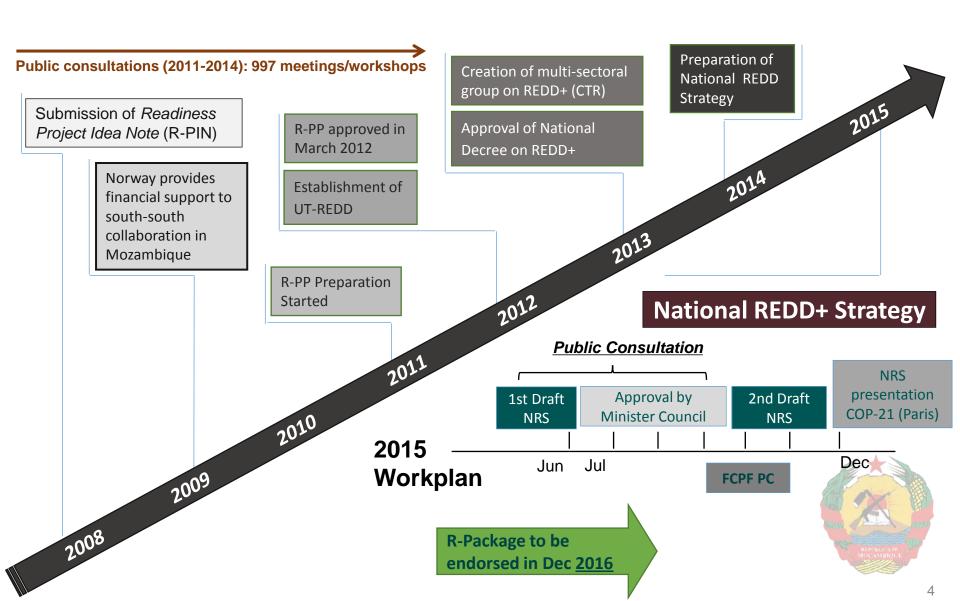
Zimbábue

51% of national territory (40M ha) Deforestation (0.58%yy) \rightarrow 220,000ha

> 50% of national GHG emissions

Map: Global Forest Watch (2015)

Achievements on REDD+ Readiness







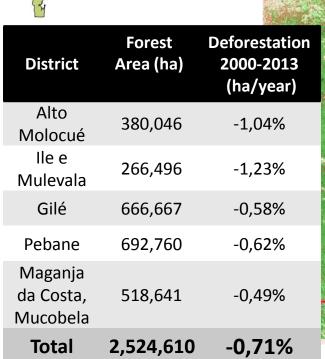
Photos: © IGF

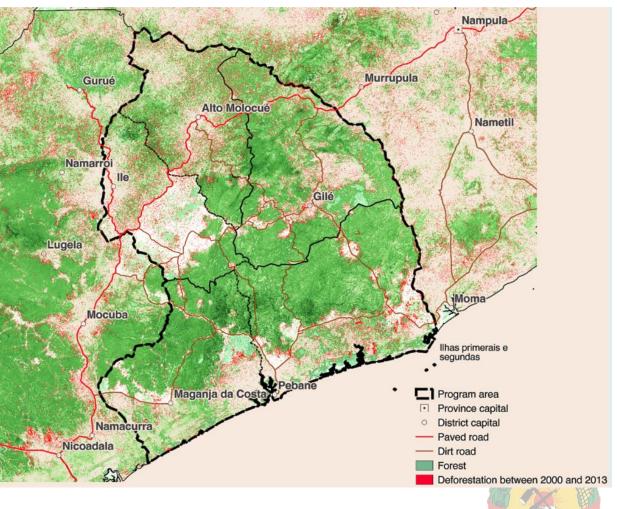
Zambezia Integrated Landscape Management Program





1. Land cover and deforestation





Total program area: **3.8M hectares** Forest loss: 18,000 ha/year

Mozambique Miombo Forest



2. Why Zambezia Province?

4th most deforested Province in Mozambique Home to Gilé National
Reserve and a Marine Reserve
with mangrove forests

It is the most densely populated province

Zambezia

Accounts for 13% of Mozambique's forest and 8% of Mozambique's deforestation.

agriculture and forest resources

70.5% of the population is under the poverty line

Ongoing Pilot REDD+
initiatives provided
lessons learned and local
capacity

3. Political Commitment

Existing public policies contribute to REDD+: forest management/ benefit sharing scheme/ decentralization

Creation of the **Ministry of Land, Environment and Rural Development** (MITADER) enhances government capacity to deal with multi-sectoral causes of deforestation.

Zambézia REDD+ program endorsed as a strategic priority by the Minister of Land, Environment and Rural Development (native forest included).

Zambezia Government is committed to reduce deforestation and promote sustainable development

Existence of a fully active **Technical Unit for REDD+** as well as a mu**lti-stakeholder REDD+ Technical Working Group** at the national level, created by a National Decree that will oversee the Program

Zambezia Program intents to create innovative **governance arrangement** based on National, Provincial and Districts governments / also capable of work cross-sectorally

4. Drivers of deforestation & Proposed Interventions



Photos: © IGF

Agriculture and sustainable landscapes

Main Drivers: Poor soil conditions and weak management capacities, low productivity crops, poverty & subsistence agriculture

Deforestation-free Cashew and Sesame



- Engage 30,000 farmers in integrated landscape management
 - Establish 5,000 hectares of sustainable farming
 - -230\$/yr of additional revenues per farmer.
 - 1 cashew processing unit in partnership w/ private sector
 -Cashew orchards implemented

Conservation Agriculture



- Agroforestry system: boundaries systems, homesteads, orchards, Faederbia albida, etc
 - Technical assistance, inputs (seeds, fertilizers, equipment)
 - Community nurseries & fire management
 - Increase production, food security, access to markets

Capacity
Building and
Training



- Trainings: community MRV, new business opportunities, fire management and food production
 - Pilot Demonstrative units for new crops
 - Partnerships with successful countries (ex: South-south)

Forest Policy and Governance

Main Drivers: Weak governance, lack of organized process for recognizing land tenure and zoning, low income and poor social conditions

Environmental Governance



Improve national & provincial government capacity & structure

- Establish national and provincial MRV office

Forest
Management &
Concessions



- Forest concessions: 1,7 million ha managed by private sector
 - Improve Concessions legal and institutional framework, promote FSC forest certification
 - Program One leader-One forest/ One child-One tree
 - Fire management

Land use planning and registration



- Mapping and registration of farmers and land dwellers
 - Promote land-use planning at districts level

Forest conservation and management

Main Drivers: Low access to other sources of energy, lack of individual firewood plantations, inefficient cook-stoves and charcoal plants

Gilé Reserve Management



- **Improve reserve management:** staff, infra-structure, law-enforcement on illegal logging and poaching
- Work with surrounding communities on buffer zone in the management structure of the park
 - Private partnership for Game and Tourism programs

Sustainable wood and charcoal supply chains



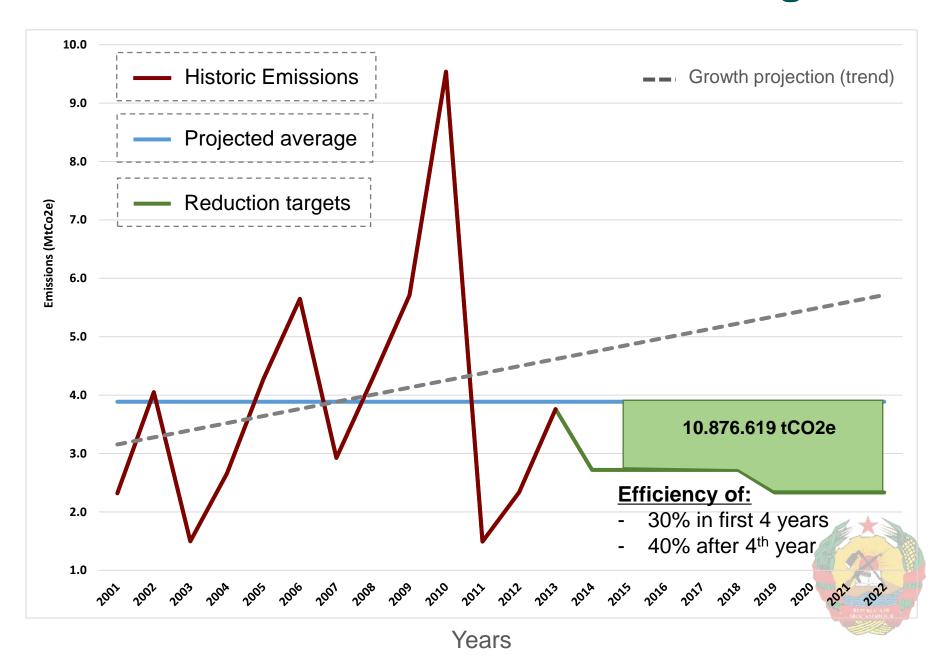
- Promote forest plantation/ woodlots for charcoal production
 - Improve charcoal production technologies (kilns)
 - introduce and disseminate sustainable cooking stoves

Forest plantations



- Develop incentive program for productive forests plantations
- **50,000 hectares of forest plantations**: led by private sector and outgrower shemes
 - 50 community forest nurseries

5. Reference Levels and reduction targets



5. Reference Levels and reduction targets

Forest Area (ha)	2,524,610 ha
Annual rate of deforestation 2000 – 2013	0,71%
Total forest loss 2000 – 2013 (ha)	234,000 ha
ER Potential over 8 years (MtCO2eq)	10,876,619 teq CO2
Sequestration potential over 8 years (tCO2eq)	4.000.000 teq CO2
Total (MtCO2eq)	14,876,619
Offered to the FCPF - CF	10,413,633 (70%)

6. Sources of financing for Program Implementation

Program
Preparation and
Start-Up

- FCPF Readiness Fund (addt'l finance) US\$ 2 million (potential)
- French Global Environmental Fund -1 million Euros
- FAO (GEF Project) US\$ 2 million

Implementation of Program Interventions

- WB Mozbio project US\$ 1.5 million (confirmed)
- Private companies Reforestation companies, forest concession holders, cashew nuts traders (in discussion)
- Private funds Athelia, Moringa (potential)
- Forest Investment Program (potential)
- Government funds (in discussion)
- Other WB operations (in discussion)

Emissions Reductions Payments

- FCPF Carbon Fund
- Other buyers (Athelia, etc.) potential

The implementation costs of Program Interventions will be assessed

Partners:



Government

- Ministry of Land, Environment and Rural Development (MITADER)
- National Protected Areas Agency (ANAC)
- Provincial Government of Zambezia



Private sector

- Cashew nuts traders (Unilever and Cosco)
- Forest Concession Holder
- Reforestation Companies
- Tourism concessionaires
- Zambezia Timber Association

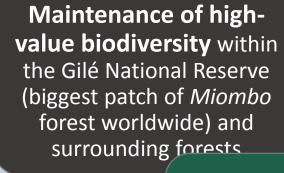


Other

- International Institute for Environment and Development (IIED)
- Etc Terra
- FAO
- International Foundation for Wildlife Management (IGF)



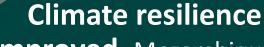




Deforestationfree commodities

Increased employmen
(cashew processing plant) and additional income for producers
(fair trade cashew and sesame)

Rehabilitation of degraded lands through reforestation



improved. Mozambique is extremely vulnerable to climate variability and change. Zambézia was affected by deadly floods in January 2015.

Learning Value

Within Mozambique

- Includes key cross-sectoral interventions to be scaled at national level
- Engages with landscape stakeholders far beyond the forestry sector: agriculture, hunting, energy, tourism
- The Program area includes a two protected areas miombo forests (Gilé Reserve) and mangrove forests (Archipelago Primeiras e Segundas) with high biodiversity importance
- The only Program focused on miombo forests, and mangrove forests
- High-level of private sector engagement (cashew nuts, forest concessions, tourism concessionaires, community hunting block)
- Emphasis on deforestation-free agricultural commodity cashew nut, with significant benefits to local farmers
- Synergy with ongoing initiatives (WB Mozbio project, IFC, iied, AFD)

Across the Carbon Fund portfolio

Risks:

Potential Risks

<u>Capacity constrains:</u> insufficient human resources at both national and local level

<u>Up front finance to implement activities is</u> not mobilized

<u>Political stability/ commitment:</u> change in government at national, regional and local level;

<u>Extreme climate events</u>: hampers access to local communities, such as floods.

<u>Infrastructure development</u>: Mining/ Big commercial agriculture projects/ Roads.

Mitigation measures

Increase staff, include other gov agencies, tap into other partners' capacity, decentralize governance

Pro-actively look for other sources of finance, establish a resource mobilization strategy, and continue dialogue with local partners

Create a legal framework that ensure the program continues beyond the government term

Build early warning system into project preparation

Establishment and empowerment of crosssectoral board that takes into consideration REDD+ activities

